Blanchardstown to City Centre Core Bus Corridor Scheme May 2022

Natura Impact Statement

Figures and Appendices



Figure 1 Proposed Scheme Location



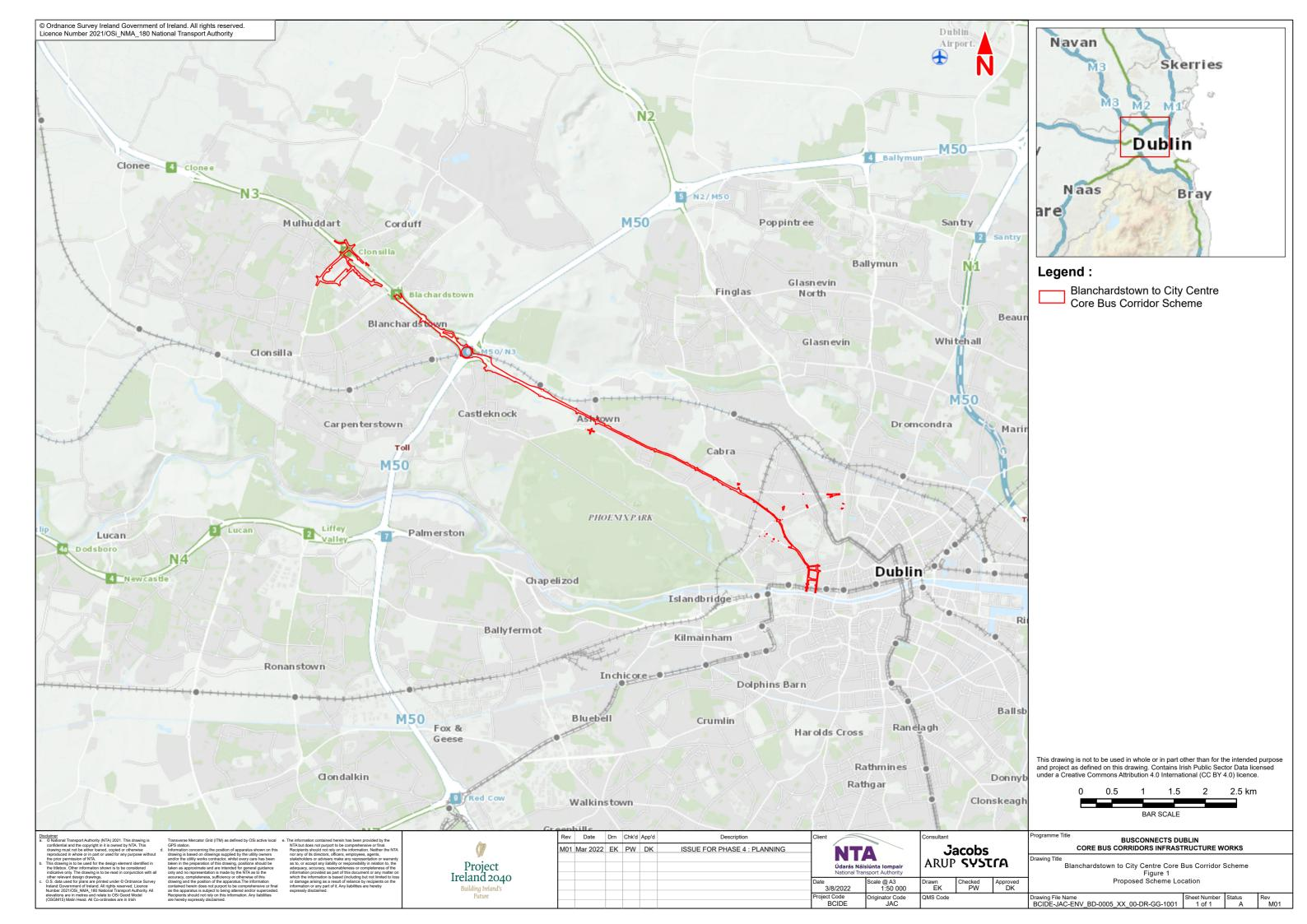



Figure 2 Hydrological Connectivity to the Proposed Scheme



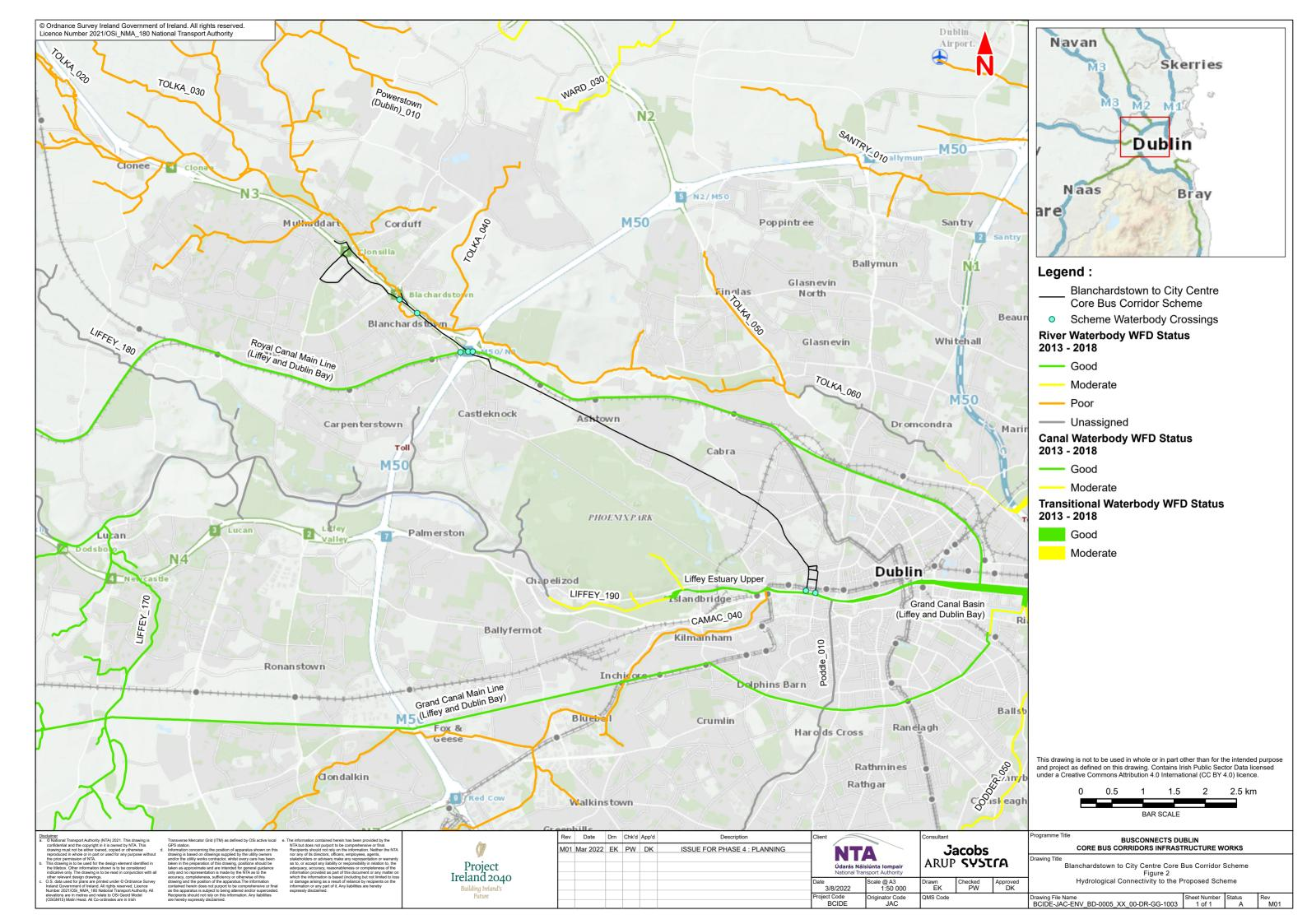
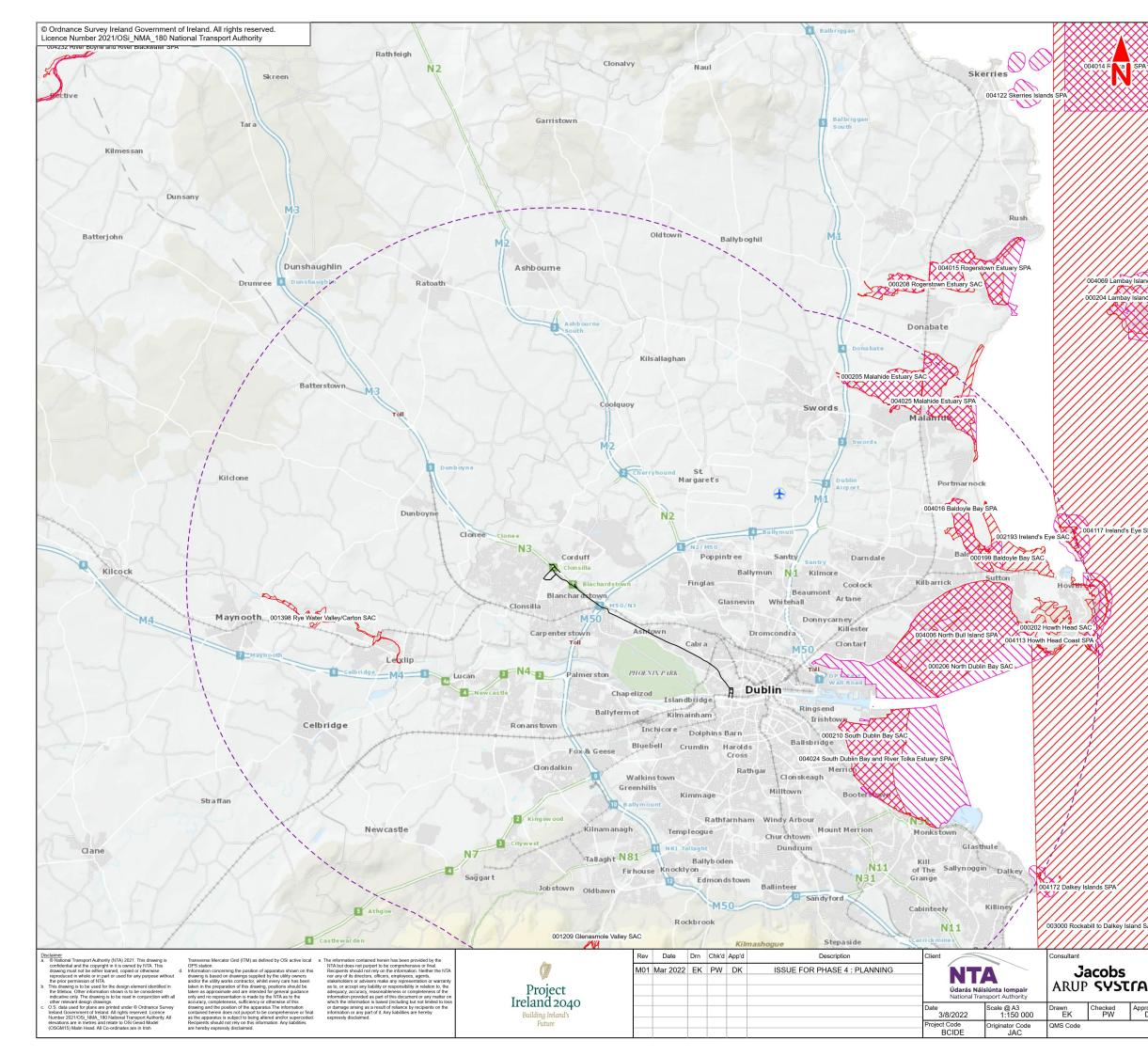


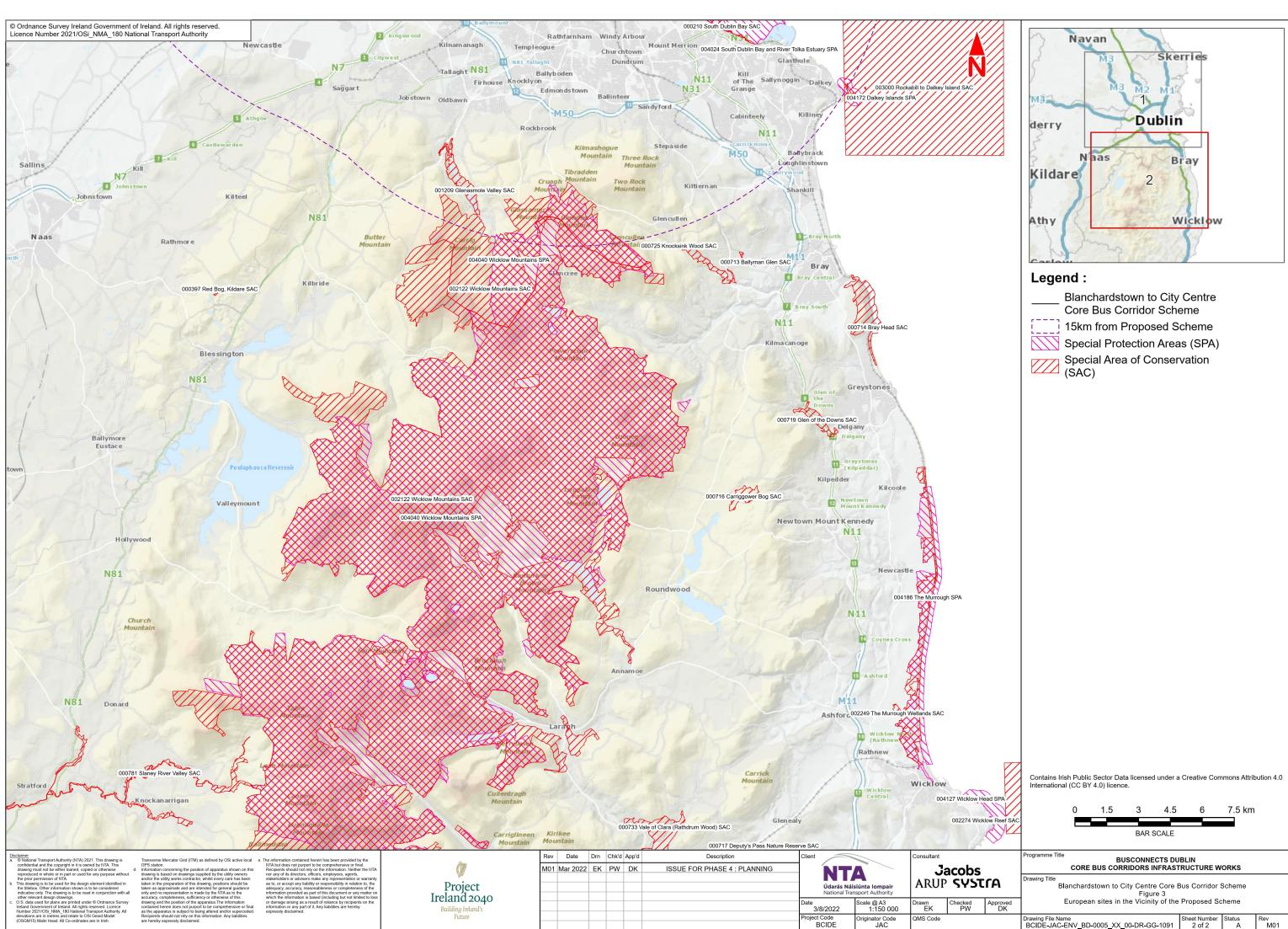
Figure 3 European Sites in the Vicinity of the Proposed Scheme



\sim	
\bigotimes	Navan
\bigotimes	3 M3 Skerries
>>>	
\otimes	M3 M2 M1
	Ma
	derry Dublin
	3
	Naas
//	Kildara
//	Alidare 2
//	
	Athy
	WICKIOW
nd SPA	a 2 min strath 1
d SAC	Caslau
	Legend :
X)	Blanchardstown to City Centre
¥]]	Core Bus Corridor Scheme
	15km from Proposed Scheme
	Special Protection Areas (SPA)
	Special Area of Conservation (SAC)
//	
SPA	
//	
//	
//	
	Contains Irish Public Sector Data licensed under a Creative Commons Attribution 4.0 International (CC BY 4.0) licence.
[]]	
	0 1.5 3 4.5 6 7.5 km
SAC	BAR SCALE
///	
	Programme Title BUSCONNECTS DUBLIN CORE BUS CORRIDORS INFRASTRUCTURE WORKS
	Drawing Title
1	Blanchardstown to City Centre Core Bus Corridor Scheme Figure 3
oved	European sites in the Vicinity of the Proposed Scheme

 Drawing File Name
 Sheet Number
 Status
 Rev

 BCIDE-JAC-ENV_BD-0005_XX_00-DR-GG-1090
 1 of 2
 A
 M01



Drawing File Name BCIDE-JAC-<u>ENV_BD-0005_XX_00-DR-GG-1091</u> Sheet Number 2 of 2 Α