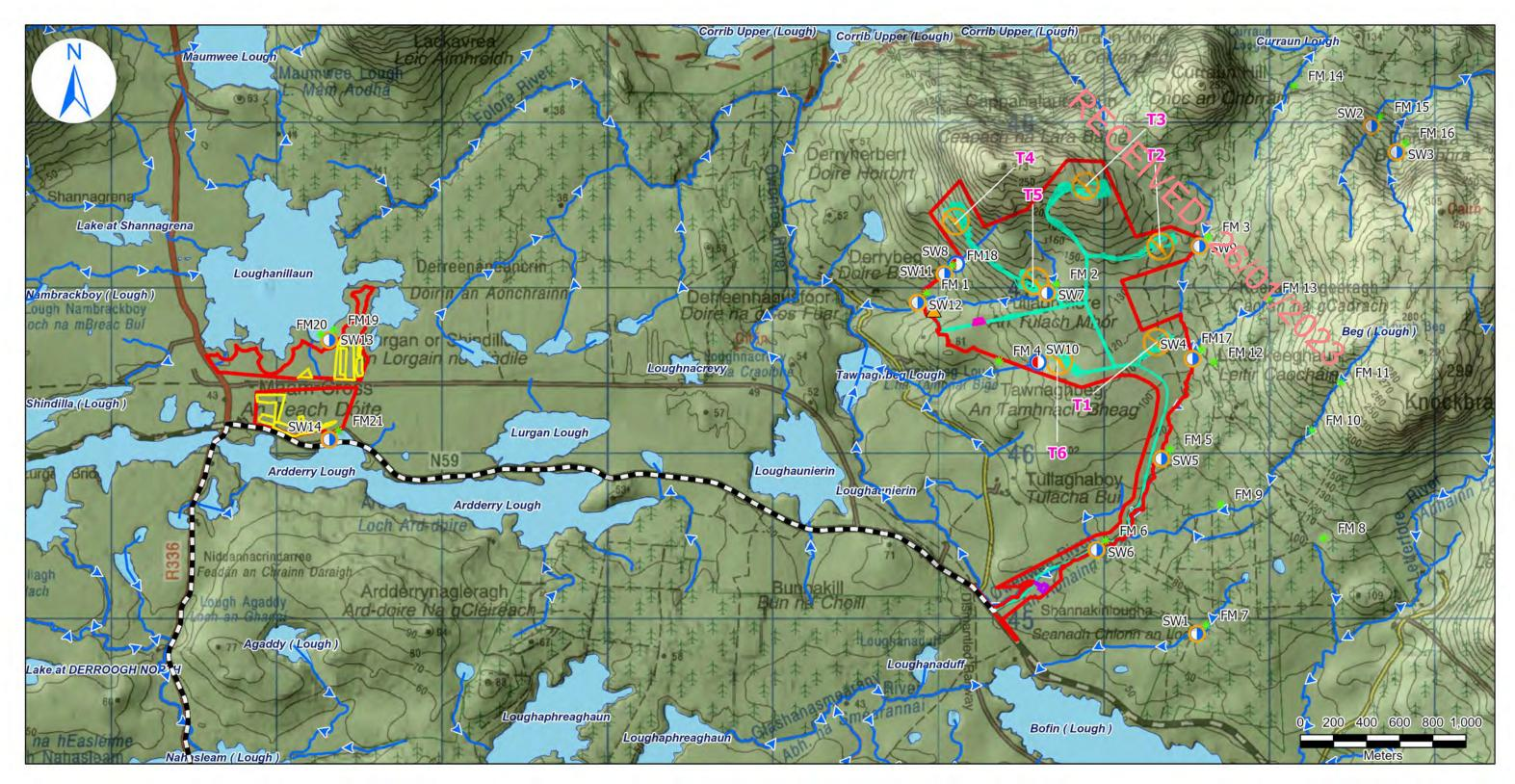
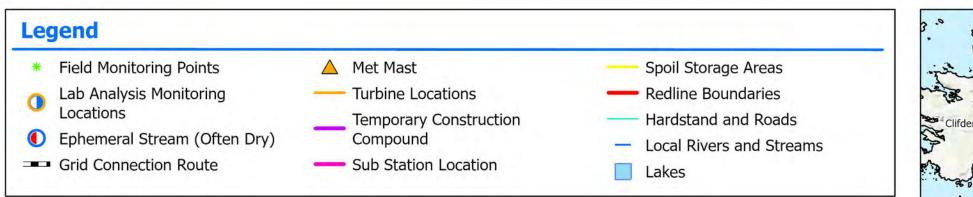


EMPower, Jennings O'Donovan & Partners and EcoQuest Environmental

Contains Irish Public Sector Information licensed under an Attribution-Non Commercial-No Derivatives 4.0 International (CC-BY-NC-ND 4.0) licence Airbus, USGS, NGA, NASA, CGIAR, NCEAS, NLS, OS, NMA, Geodatastyrelsen, GSA, GSI and the GIS User Community, EPA, OSI, Esri, HERE, Garmin, FAO, USGS, NGA

| 1ap | Claremorris | Client: Jennings O'Donovan & Partners Project: Tullaghmore Wind Farm | | |
|---------------|-----------------|-------------------------------------------------------------------------|-----------------|--|
| 1 | Gama Cama | | | |
| layo Lough | Ballinrobe | Map Title: Mapped Surface Water Bodies and Drainage Network | | |
| Try 5 | | Spatial Reference Name: IRENET95 Irish Transverse Mercator | | |
| ł | Headford | Figure Number: 9.3 | Page Size: A3 | |
| | Oughterard | Date Exported: 18/08/2022 | Scale: 1:22,000 | |
| ay | | Revision Number: 5 | Prepared By: DP | |
| | Moycullen | Tel: +353 (91) 897 583 | Checked By: AG | |
| | Galway | Email: info@ecoquest.ie | EcoQuest | |
| Spiddle | e Furbogh Barna | Web: www.ecoquest.ie | Environmental | |



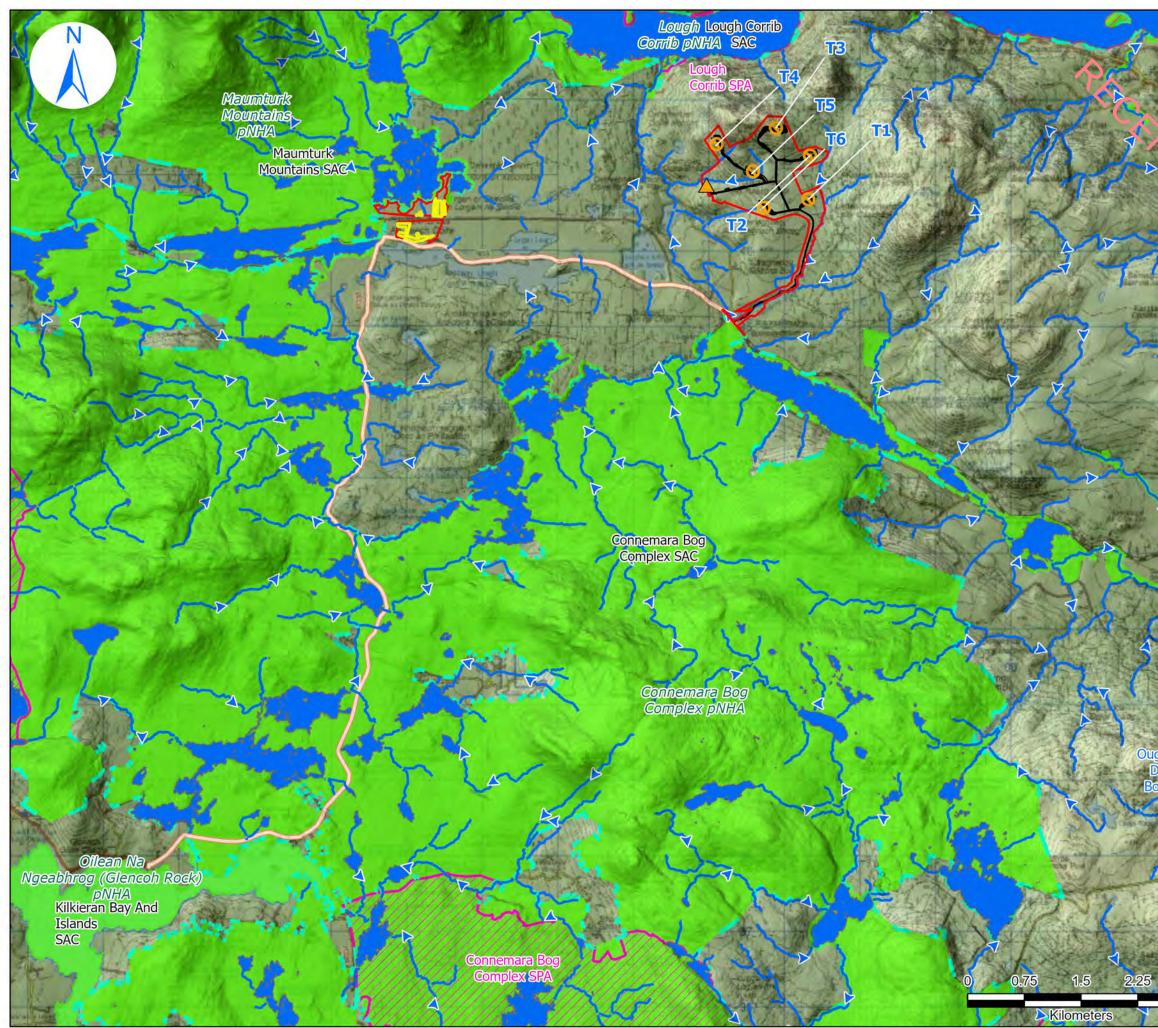




EMPower, Jennings O'Donovan & Partners and EcoQuest Environmental

Contains Irish Public Sector Information licensed under an Attribution-Non Commercial-No Derivatives 4.0 International (CC-BY-NC-ND 4.0) licence Airbus, USGS, NGA, NASA, CGIAR, NCEAS, NLS, OS, NMA, Geodatastyrelsen, GSA, GSI and the GIS User Community, EPA, OSI, Esri, HERE, Garmin, FAO, USGS, NGA

| Claremorris | Client: Jennings O'Donovan & Partners | | | |
|-------------|---------------------------------------------------------------|-----------------------------|--|--|
| Rive | Project: Tullaghmore Wind Farm | | | |
| Ballinrobe | Map Title: Water Quality Monitoring Locations | | | |
| 5 | Spatial Reference Name: IRENET95 Irish Transverse Mercator | | | |
| Headford | Figure Number: 9.4 | Page Size: A3 | | |
| erard | Date Exported: 09/09/2022 | Scale: 1:22,000 | | |
| | Revision Number: 5 | Prepared By: DP | | |
| Moycullen | Tel: +353 (91) 897 583 | Checked By: AG | | |
| Galway, | Email: info@ecoquest.ie | EcoQuest | | |
| gh Barna | Web: www.ecoquest.ie | - EcoQuest Environmental | | |



Credits: Airbus,USGS,NGA,NASA,CGIAR,NCEAS,NLS,OS,NMA,Geodatastyrelsen,GSA,GSI and the GIS User Community, EPA, OSI, Esri, HERE, Garmin, FAO, USGS, NGA Contains Irish Public Sector Information licensed under an Attribution-Non Commercial-No Derivatives 4.0 International (CC-BY-NC-ND 4.0) licence. NPWS, EMPower, Jennings O'Donovan & Partners and EcoQuest Environmental.

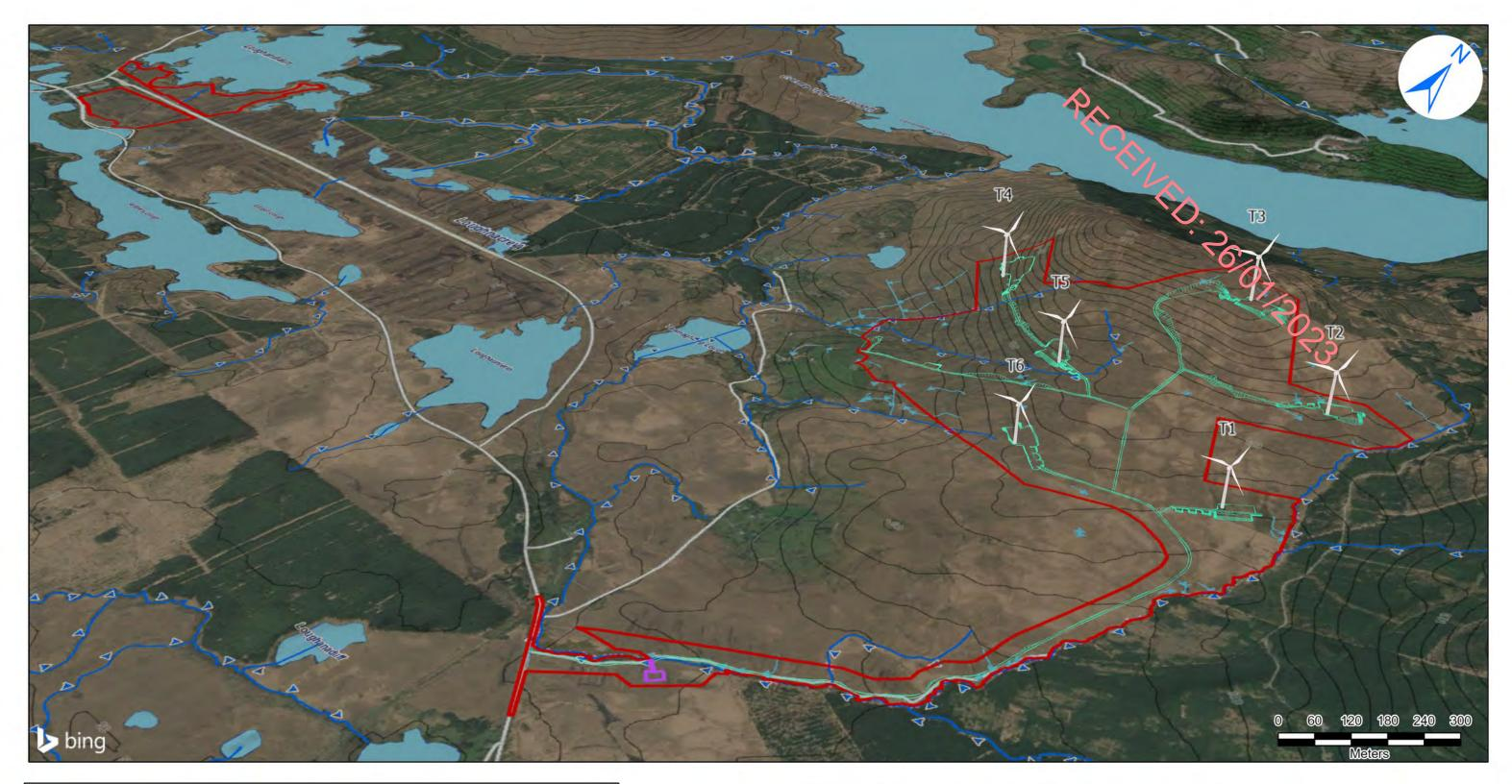
Legend

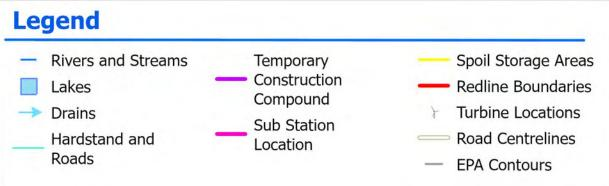


Extent Map

| Ballinrobe |
|----------------------|
| Lough |
| Oughterard |
| Moycullen |
| dle Barna Furbogh |
| |

| Client: Jennings O'Donova | n & Partners | | |
|---------------------------------------------------------------|--------------------|------------------|--|
| Project: Tullaghmore Wind | lfarm | | |
| Map Title: Surface Waters | and Associated Pro | tected Areas | |
| Spatial Reference Name: IRENET95 Irish Transverse Mercator | | Page Size: A3 | |
| Figure No. 9.5 | Scale: 1:50,000 | | |
| Date: 17/8/2022 | Prepared By: DP | | |
| Revision Number: 1 | Checked By: AC | Checked By: AG | |
| Tel: +353 (91) 897 583 | | 0 | |
| Email: info@ecoquest.ie | | Quest | |
| Web: www.ecoquest.ie | Envir | onmental | |



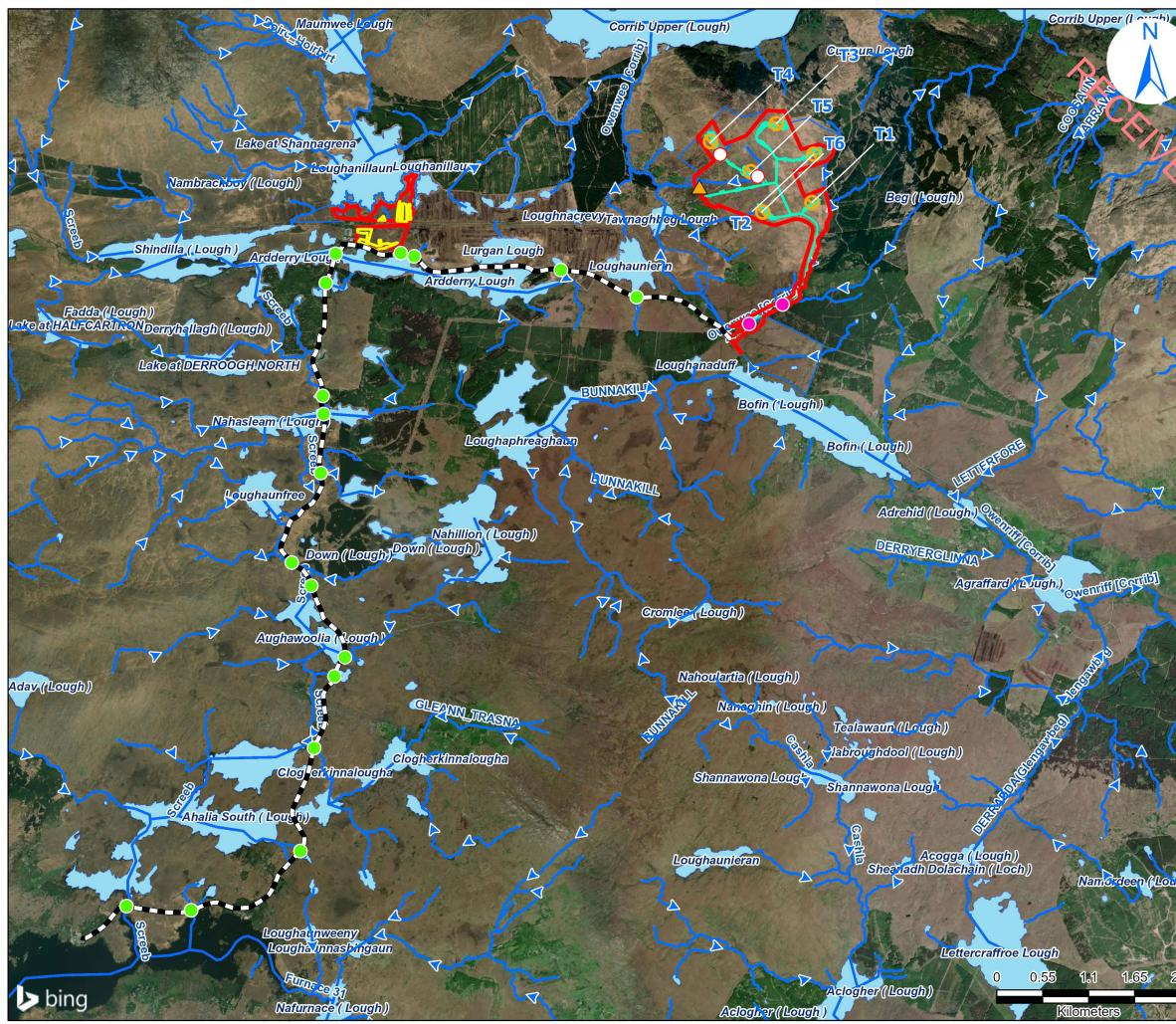




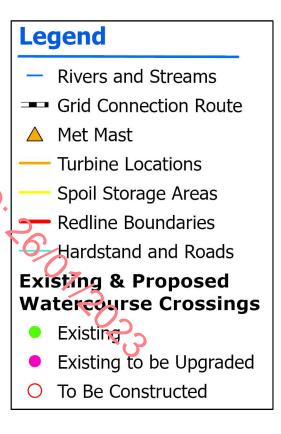
EMPower, Jennings O'Donovan & Partners, and EcoQuest Environmental

EPA, Airbus, USGS, NGA, NASA, CGIAR, NCEAS, NLS, OS, NMA, Geodatastyrelsen, GSA, GSI and the GIS User Community, © 2022 Microsoft Corporation © 2022 Maxar © CNES (2022) Distribution Airbus

| Hill | Client: Jennings O'Donovan & Partners | | |
|--------------|-------------------------------------------------------------------------------------------------------------------------------------------------|-----------------|--|
| | Project: Tullaghmore Wind Farm | | |
| re | Map Title: 3D Hydrological Model of the Proposed Tullaghmore Windfarm Site. Spatial Reference Name: IRENET95 Irish Transverse Mercator | | |
| eeghaun g | | | |
| | Figure Number: 9.6 | Page Size: A3 | |
| Y | Date Exported: 08/09/2022 | Scale: 1:5,975 | |
| 1100 | Revision Number: 3 | Prepared By: DP | |
| 505 | Tel: +353 (91) 897 583 | Checked By: AG | |
| 1 | Email: info@ecoquest.ie | EcoQuest | |
| | Web: www.ecoquest.ie | Environmental | |



Credits: © 2022 Microsoft Corporation © 2022 Maxar ©CNES (2022) Distribution Airbus DS, Esri, HERE, Garmin, USGS, NGA, Jennings O'Donovan & Partners and EcoQuest Environmental Contains Irish Public Sector Information licensed under an Attribution-Non Commercial-No Derivatives 4.0 International (CC-BY-NC-ND 4.0) licence.



Extent Map



| Client: Jennings O'Donovan & Partners | | | | | |
|--------------------------------------------------------|-----------------|------------------|--|--|--|
| Project: Tullaghmore Windfarm | | | | | |
| Map Title: Proposed and Existing Watercourse Crossings | | | | | |
| Spatial Reference Name: IRENET95 Irish Transve | rse Mercator | Page Size: A3 | | | |
| Figure No. 9.7 | Scale: 1:45,000 | | | | |
| Date: 18/8/2022 | Prepared By: DP | | | | |
| Revision Number: 3 | Checked By: AG | | | | |
| Tel: +353 (91) 897 583 | | 0 | | | |
| Email: info@ecoquest.ie | | Quest | | | |
| Web: www.ecoquest.ie | Envir | onmental | | | |