

CONSULTANTS IN ENGINEERING, ENVIRONMENTAL SCIENCE & PLANNING

# Appendix 13-1

Clare Planno Authority. Inst Turbine Delivery Route Report

Jare Planning Authority. Inspection Purposes Only

# Pell Frischmann

Fahy Beg Wind Farm

Abnormal Indivisible Load Route Survey

October 2022

Jare Planned Authority. Inspection Purposes Only

This report is to be regarded as confidential to our Client and is intended for their use only and may not be assigned except in accordance with the contract. Consequently, and in accordance with current practice, any liability to any third party in respect of the whole or any part of its contents is hereby expressly excluded, except to the extent that the report has been assigned in accordance with the contract. Before the report or any part of it is reproduced or referred to in any document, circular or statement and before its contents or the contents of any part of it are disclosed orally to any third party, our written approval as to the form and context of such a publication or disclosure must be obtained.

Report Ref.		221028 Fahy Beg RSR V3.Docx				
File Path						
Rev	Suit	Description	Date	Originator	Checker	Approver
01		Draft	28-Jul-21	T Lockett	G Buchan	G Buchan
02		Final	07-Jun-22	T Lockett	G Buchan	G Buchan
03		Revision of vehicle tracking (POI 27–32)	28-Oct-22	T Lockett	G Buchan	G Buchan
04		Revision of POI27	07-Nox-22	T Lockett	G Buchan	G Buchan
Ref. re	Ref. reference. Rev revision. Suit suitability.					

**Prepared for** 

**Fehily Timoney and Company** 

Core House Pouladuff Road Cork T12 D773 Prepared by

**Pell Frischmann** 

93 George Street Edinburgh EH2 3ES



Pell Frischmann

Jare Planned Authority. Inspection Purposes Only

# Contents

1	Intro	oduction	1
	1.1	Purpose of the Report	1
2	Site	Background	2
	2.1	Site Location	2
	2.2	Candidate Turbine	2
	2.3	Proposed Delivery Equipment	3
3	Acc	ess Route Review	4
	3.1	Port of Entry	4
	3.2	Proposed Access Route	
	3.3	Route Constraints	8
	3.4	Swept Path Assessment Results and Summary	32
	3.5	Land Ownership	
	3.6	Summary Issues	33
4	Sun	nmary	
	4.1	Summary of Access Review	34
	4.2	Further Actions	34
F	igures	Site Location Plan	
F	igure 1:	Site Location Plan	2
		Superwing Carrier Trailer	
		Tower Trailer	
	_	Port Layout	
		Proposed Killaloe Bypass and Bridge	
		Proposed Access Route	
F	igure 7:	Proposed Access Route	7
т	ables		
-		Turbine Size Summary	2
		Constraint Points and Details – Shared Route from Foynes Port to Dock Road Roundabout	
		Constraint Points and Details – Shared Route from Poynes Port to Bock Road Roundabout	
		Constraint Points and Details – Noute 2	
- 1	adic T.	Outstrain Pinto and Detailo - Houte Z	ا ک

### **Appendices**

Appendix A Points of Interest Appendix B Swept Path Assessments Jare Planned Authority. Inspection Purposes Only

#### 1 Introduction

### 1.1 Purpose of the Report

Pell Frischmann (PF) has been commissioned by Fehily Timoney and Company (FTC) to undertake an access review of potential delivery routes for wind turbine Abnormal Indivisible Loads (AIL) associated with the construction and development of Fahy Beg Wind Farm, located to the north west of O'Briensbridge, County Clare.

This Route Survey Report (RSR) has been prepared to help FTC, on the issues associated with the development of the site with regards to off-site transport and access for AIL traffic. Swept path assessments have been completed along the route at noted constraint points.

The report identifies the key issues associated with AIL deliveries and notes that remedial works, either in form of physical works or as traffic management interventions will be required to accommodate the predicted loads.

The detailed designs of any remedial works are beyond the agreed scope of works between PF and FTC at this point in time.

It is the responsibility of the wind turbine supplier to ensure that the entirety of the proposed access route is suitable and meets with their satisfaction. The turbine supplier will be responsible for ensuring that the finalised proposals meet with the appropriate levels of health and safety consideration for all road users has been made in accordance, in line with the relevant legislation at the time of delivery.

Jare Plannno Authority

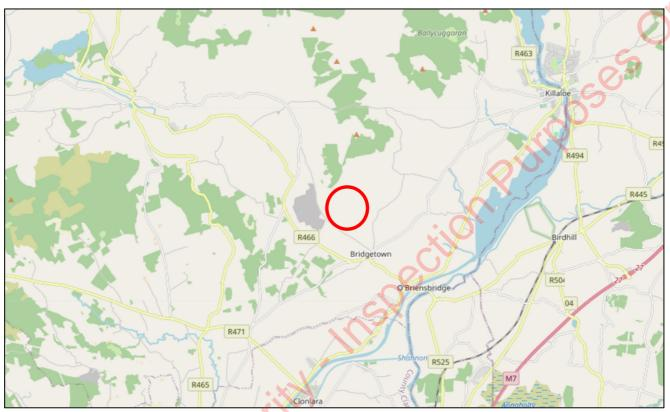
Jare Planned Authority. Inspection Purposes Only

# 2 Site Background

#### 2.1 Site Location

The development site is located to the north west of O'Briensbridge, County Clare. Figure 1 illustrates the general site location.

Figure 1: Site Location Plan



#### 2.2 Candidate Turbine

The turbine specifications will have a hub height ranging from 102.5 to 110m and a rotor diameter ranging from 131m to 138m with a tip height ranging from 169m to 176.5m. Each chapter of this EIAR has fully assessed the full spectrum of different scenarios within this range in turbine specification and the ultimate final turbine selection will fall within the parameters of this range. The exact make and model of the turbine will be dictated by a competitive tender process, but it will not exceed the maximum or minimum size envelope set out above.

Following a review of the components, it has been decided that the V136 blade and combination of the mid tower with the width of the base tower represents the worst case components for further assessment. Their details are contained in Table 1.

**Table 1: Turbine Size Summary** 

Component	Length (m)	Width (m)	Height / Min Diameter (m)	Weight (t)
Blade	66.770	4.040	3.625	15.648
Base	17.430	(4.450) 4.150	4.189	80.100
Mid Tower 1	24.920	4.189	4.178	76.900
Mid Tower 2	29.960	4.178	4.166	66.500
Top Tower	30.000	4.166	4.008	56.800

These sections have been used for the subsequent assessment of the proposed loads along the access route.

## 2.3 Proposed Delivery Equipment

To provide a robust assessment scenario based upon the known issues along the access route, it has been assumed that all blades would be carried on a Super Wing Carrier trailer to reduce the need for mitigation in constrained sections of the route.

Towers would be carried in a 4+7 clamp adaptor style trailer, whereas loads such as the hub, nacelle housing and top towers would be carried on a six-axle step frame trailer.

**Figure 2: Superwing Carrier Trailer** 



Figure 3: Tower Trailer



#### 3 Access Route Review

### 3.1 Port of Entry

Due to travel restrictions associated with the Covid 19 outbreak, all results described below are based upon a desk top assessment of the access route as agreed with FTC. Previous experience of sections of the route has been utilised as part of the assessment. A full site visit will be required to confirm that all constraints have been noted on the route.

The nearest, suitable Port of Entry (PoE) for the site is Foynes Port. Loads can be offloaded by geared vessels or onshore mobile cranes. The harbour has been used for delivery of components for a number of windfarms including Cappawhite and Lisheen wind farms.

Figure 4: Port Layout



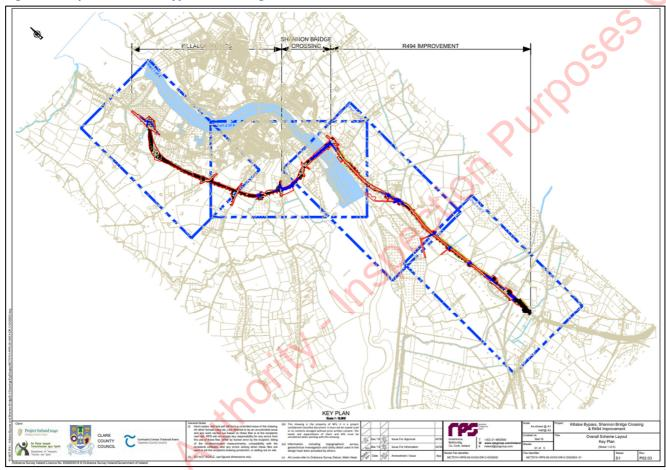
#### 3.2 Proposed Access Route

Two route options have been identified for further assessment. Details of the routes follow below.

#### 3.2.1 Route 1 – Killaloe Bypass

It is proposed that a new Killaloe Bypass will be constructed including a new Shannon Bridge crossing and improvement works to the R494. It is planned that the construction works will be completed by 2024. This report assesses the use of these works as part of the route to site. The proposed works are shown in Figure 5.

Figure 5: Proposed Killaloe Bypass and Bridge



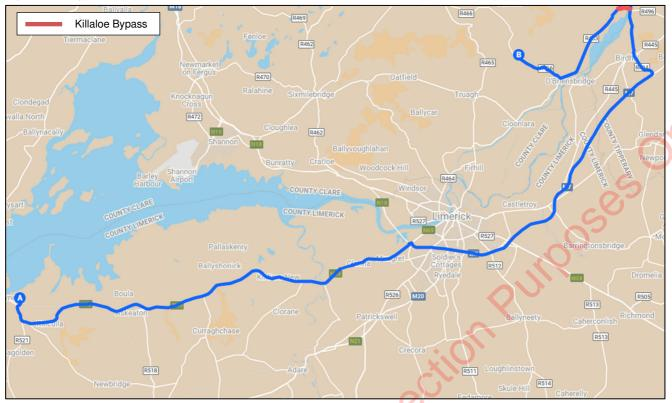
Source: <u>www.clarecoco.ie</u>

The proposed access route to site is as follows:

- Loads will exit the port of Foynes and turn left onto the N69 travelling east;
- Loads will join the eastbound N18 at Junction 2, Limerick and continue east onto the M7;
- Loads will depart the M7 at Junction 27 and continue north on the R494 towards Killaloe;
- Loads will turn left onto the proposed bypass and utilise the new Shannon River crossing before turning left onto the R463 travelling southbound;
- Loads will continue south on the R463 before turning right onto the R466; and
- Loads will continue north on the R466 to the proposed site entrance.

The proposed access route is illustrated in Figure 6.

**Figure 6: Proposed Access Route** 

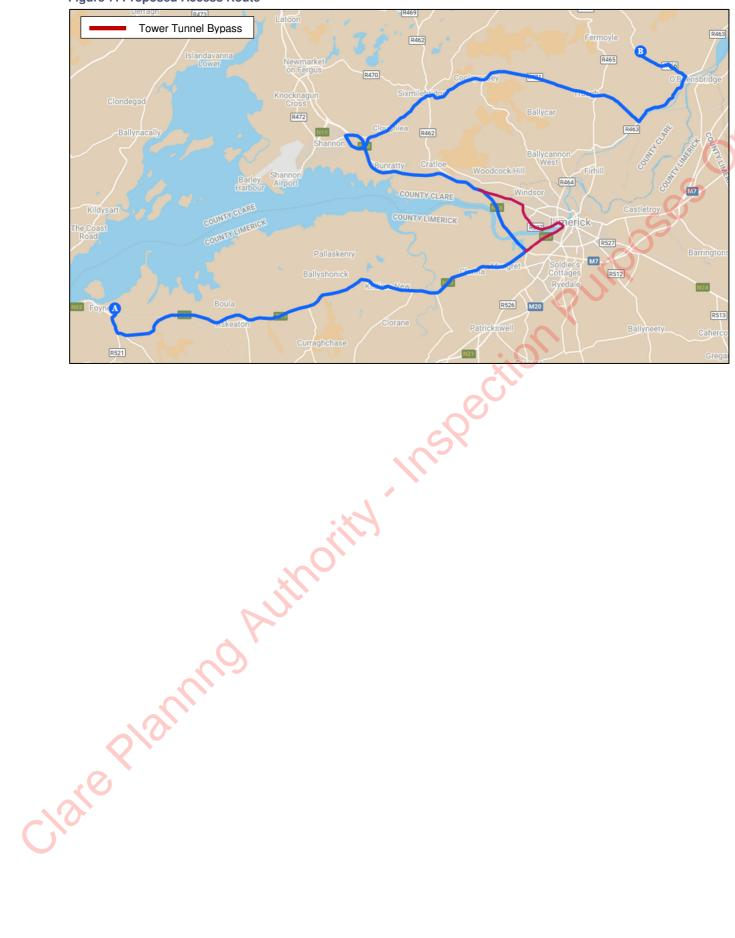


#### 3.2.2 Route 2 – Sixmilebridge Route

An alternative route approaching from the west has also been reviewed. The proposed access route to site is as follows:

- Loads will exit the port of Foynes and turn left onto the N69 travelling east;
- Due to the known height restriction of 4.65m through Limerick Tunnel, it is proposed that high loads such as towers will continue straight through the Dock Road roundabouts on the N69 east towards Limerick;
- Loads would then turn left at the roundabout onto the R527 before turning left onto the R445 and rejoining the N18 north of the tunnel;
- Blade loads would turn left at Dock Roundabout and continue through the Limerick Tunnel on the N18.
   Hauliers to ensure that their vehicle setup will safely meet the tunnel height restriction;
- All loads will continue north on the N18 to the N18 / R471 junction where they would depart left and then south and east on the R471;
- Loads would continue east on the R471 to north west of Cloonlara where they would turn left onto the R463; and
- Loads would continue north east on the R463 to O'Briensbridge Cross where they would turn left onto the R466 and continue north west to the proposed site entrance.

**Figure 7: Proposed Access Route** 



#### 3.3 Route Constraints

The constraints noted on Routes 1 & 2 are detailed in Tables 2, 3 & 4. These cover all constraints from the port access gate through to the proposed site access junction. No consideration of the transport issues within the port or within the development site have been undertaken.

Swept path assessments have not been undertaken at all points of interest. Only the most significant points have been assessed at this initial stage.

Plans illustrating the location of the constraints are provided in Appendix A.

Table 2: Constraint Points and Details - Shared Route from Foynes Port to Dock Road Roundabout



POI	Constraint	Details
3	Foynes Port Access Road / N69	Loads will turn left from the port access road onto the N69.  Loads will oversail the northern verge on the access road where one road sign should be removed, and vegetation trimmed.  Loads will oversail the first junction splitter island where three traffic signs should be removed.  Loads will overrun the second splitter island where a load bearing surface should be laid, and one road sign removed.  Loads will oversail the verge on the inside of the left turn where one lamp post should be removed, and the decorative boulders should be oversailed. Vegetation should be cleared.  Swept path drawing SK01 is included in Appendix B.
4	N69 Overhead Utilities	It is strongly recommended that a full overhead utility search is carried out along the route prior to deliveries to ensure that height clearances are suitable for normal temperature ranges.  There are a number of locations along the route where utilities were observed to be low.
5	N69 Vertical Constraint	The haulier will increase suspension settings prior to this section to increase ground clearance over the road.

POI	Constraint	Details
6	N69 Tree Canopy	Throughout the route, the tree canopy needs to be trimmed to provide a clear 5m head height. Trimming of the tree canopy can be subject to ecological constraints and it is suggested that early consultation with the National Road Authorities is undertaken to agree cutting times and permits.
7	N69 Vertical Constraint	The haulier will increase suspension settings prior to this section to increase ground clearance over the road.
8	N69 Clarina Roundabout	Loads will continue on the N69 eastbound at the junction. The swept path assessment indicates that the optimum mitigation solution would be to drive through the centre of the roundabout.  On approach and exit, loads will oversail the northern footway where one bollard should be removed.  Loads will overrun and oversail through the roundabout where a load bearing surface should be laid. Trees and vegetation should be cleared. One chevron sign should be removed.  Swept path drawing SK02 is included in Appendix
		Swept path drawing SK02 is included in Appendix B.

#### 3.3.1 Route 1 – Killaloe Route

Table 3: Constraint Points and Details - Route 1

POI	Constraint	Details
9	N69 / N18 Dock Road West Roundabout	Loads will take the third exit at the roundabout. The swept path assessment indicates that the optimum mitigation solution would be to drive through the centre of the roundabout.
		Loads will overrun and oversail the central island where a load bearing surface should be laid, and one chevron sign should be removed.
		Swept path drawing SK03 is included in Appendix B.
10	N69 / N18 Dock Road East Roundabout	Loads will contraflow and take the third exit at the roundabout onto the N18 slip road.
		Loads will oversail the entry arm splitter island where two road signs and one lighting column should be removed.
		Loads will oversail the central island, however no works are required.
		Loads will overrun and oversail the southern verge where a load bearing surface should be laid, and one lighting column and two road signs should be removed.
		Swept path drawing SK04 is included in Appendix B.
	Plannohilino	
40		
<b>3</b>		

POI	Constraint	Details
11	M7 Junction 27	Loads will take the first exit and join the R494.
		Loads will overrun and oversail the south eastern verge on the exit arm where a load bearing surface should be laid. Two road signs should be removed. A land search should be completed to confirm the extent of adopted boundary available.
		Loads will oversail the western verge, however no works are required.
		Loads will overrun and oversail the central island where a load bearing surface should be laid.
		Swept path drawing SK05 is included in Appendix B.
12	R494 Birdhill Roundabout	Loads will take the second exit at the roundabout. The swept path assessment indicates that the optimum mitigation solution would be to drive over the western side of the roundabout.  Loads will oversail the western verge of the entry arm, however no works are required.  Loads will overrun the central island where a load
		bearing surface should be laid, and two chevron signs should be laid.
	les:	Swept path drawing SK06 is included in Appendix B.

# POI Constraint Details The route from this point to POI 20 will follow the 13, **R494 Beginning of Bypass Improvements** proposed new Killaloe Bypass and Bridge route. 14 The drawings used for the purposes of the swept path assessment have been brought in from available PDF drawings. The swept path assessments should be repeated on 'as built' drawings upon completion of the road upgrades to ensure that the proposed mitigation is accurate. The road will be realigned at this point to provide a better alignment for the new railway crossing. Street furniture should be removed from any proposed new traffic islands.

POI	Constraint	Details
POI 15, 16	R494 Bypass at Forthenry Business Park	The road and bridges will be realigned at this point to provide a better alignment for the proposed loads. Street furniture should be removed from any proposed new traffic islands.
	NEEL CO.	59

# POI Constraint **Details** The road will be realigned at this point to provide a 17 **R494 Bypass at Fort Henry** better alignment for the proposed loads. Street furniture should be removed from any proposed new traffic islands. 18 R494 Roundabout at Templehollow Loads will take the first exit at the roundabout. Loads will oversail the eastern verge of the entry arm where all street furniture should be removed. Loads will overrun and oversail the inside of the junction where a load bearing surface should be laid, and all street furniture should be removed. Third party land is required. Loads will overrun the exit arm splitter island where a load bearing surface should be laid, and all street furniture should be removed. Loads will oversail the northern verge of the exit arm, however no works are required. Swept path drawing SK07 is included in Appendix

# POI Constraint **Details** Loads will take the first exit at the roundabout and 19 **R463 Roundabout Northeast of Cloverfield** ioin the R463. Loads will oversail the northern verge of the entry arm and the entry arm splitter island where all street furniture should be removed. Loads will overrun and oversail the inside of the junction where a load bearing surface should be laid and all street furniture removed. Loads will overrun the exit arm splitter island where a load bearing surface should be laid and all street furniture should be removed. Swept path drawing SK08 is included in Appendix Due to the lack of available detail in mapping 20 R463 Bends South of Cloverfield sourced from Ordnance Survey Ireland, aerial imagery has been added for all remaining points to PF cannot accept responsibility for the accuracy of the aerial mapping and the proposed mitigation will need to be confirmed during the test run or on a topographical survey. Loads will continue on the R463 through this location. Loads will oversail both verges through the left bend where vegetation should be trimmed. At this location the required mitigation cannot be confirmed due to poor OSI mapping quality and no visible road edge on aerial mapping. Loads will oversail both verges through the right bend where vegetation should be trimmed. Swept path drawing SK09 is included in Appendix

POI	Constraint	Details
21	R463 Bends Southwest of Bellisle	Loads will continue on the R463 through this location.  Loads will oversail both verges through the left bend where vegetation and trees should be trimmed.  Swept path drawing SK10 is included in Appendix B.
22	R463 North of Garranroe	Throughout the route, the tree canopy needs to be trimmed to provide a clear 5m head height. Trimming of the tree canopy can be subject to ecological constraints and it is suggested that early consultation with the National Road Authorities is undertaken to agree cutting times and permits.
23	R463 Ardcloony Bridge at Garranroe	Loads will continue on the R463 through this location.  Loads will oversail both verges north of the bridge and overrun the western verge where a load bearing surface should be laid and one utility pole removed. Vegetation and trees should be trimmed.  Loads will oversail the parapet on the south eastern verge where vegetation should be trimmed. Loads should be raised to their maximum suspension settings to allow oversail of the parapet. Vegetation should be trimmed. Potential third party land required.  Loads will oversail the western verge south of the bridge where vegetation and trees should be trimmed.
24	R463 South of Garranroe	Swept path drawing SK11 is included in Appendix B.  Throughout the route, the tree canopy needs to be trimmed to provide a clear 5m head height. Trimming of the tree canopy can be subject to ecological constraints and it is suggested that early consultation with the National Road Authorities is undertaken to agree cutting times and permits.

## POI Constraint **Details** Loads will continue on the R463 through this R463 Bends South of Knockadrohid 25. location. 26 Loads will oversail both verges of the carriageway through this location. Vegetation and trees should be trimmed on the north western and south eastern verges. One utility pole should be removed of the south eastern verge. It is recommended that a land search is completed to confirm the extent of adopted boundary available. Swept path drawing SK12 is included in Appendix Loads will turn right onto the R466 at the junction. 27 R463 / R466 Junction Loads will overrun and oversail the south eastern verge where a load bearing surface should be laid and one junction box, utility marker post, two road signs and tree stumps should be removed. Existing utilities should be protected. The blade tip will oversail the fence. Third party land is required. The vehicles will need to overrun the southern verges opposite the junction where a load bearing surface should be laid and one road sign should be removed. Parking should be suspended and existing utilities should be protected. A land search is required to confirm the extent of adopted boundary. Vehicles will oversail both verges of the exit road where vegetation should be cleared and one road sign should be removed. The loads should be raised on the suspension to oversail the verge. Care should be taken to maintain the required clearance to the overhead utilities. Swept path drawing SK13 is included in Appendix

# POI Constraint **Details** Loads will continue on the R466 through this 28, R466 Bends Northwest of o'briensbridge Cross location. 29, 30 Loads will overrun and oversail the northern verge throughout this location where several load bearing surfaces should be laid. Trees and vegetation should also be trimmed. Third party lands will be required. Throughout the route, the tree canopy needs to be trimmed to provide a clear 5m head height. Trimming of the tree canopy can be subject to ecological constraints and it is suggested that early consultation with the National Road Authorities is undertaken to agree cutting times and permits. Swept path drawing SK14 is included in Appendix Loads will continue on the R466 through this R466 Bends Southeast of Bridgetown location. It is recommended that the swept path assessment is repeated on a topographical survey base through this section due to the lack of clarity in the available mapping. Loads will overrun and oversail the southern verge through the right bend where a load bearing surface should be laid. Vegetation, one road sign and trees should be removed. The embankment should be reprofiled and third party land is required. Loads will oversail the north eastern verge north of the right bend, however no works are required. Swept path drawing SK15 is included in Appendix

POI	Constraint	Details
32	R466 Left Bend at Bridgetown	Loads will continue on the R466 through this location.  It is recommended that the swept path assessment is repeated on a topographical survey base through this section due to the lack of clarity in the available mapping.  Loads will overrun and oversail the northern verge through the left bend where a load bearing surface should be laid. Road sign, trees fence and vegetation should be removed. Third party land required.  Loads will oversail the northern verge prior to the left bend, however no works are required.  Loads will oversail the inside of the left bend where vegetation should be trimmed.  Swept path drawing SK16 is included in Appendix
33	R466 Proposed Site Access	B. Loads will turn right at the junction onto the unnamed track at Blean. The existing access should be upgraded to meet manufacturer and local road authority standards. Third party land will be required on the inside of the right turn into the access.  Swept path drawing SK17 is included in Appendix B.

Table 4: Constraint Points and Details - Route 2

POI	Constraint	Details
9	N69 / N18 Dock Road West Roundabout	Due to a height restriction of 4.65m through the Limerick tunnel, high loads such as the towers will take a diversionary route through Limerick to avoid the tunnel. Confirmation should be sought from the chosen haulier that they are able to load the blades to meet the height restriction.
		Blades Blades would turn left and join the northbound N18. Loads will overrun and oversail the western edge of the roundabout island where a load bearing surface should be laid and two chevron signs should be removed.
		Loads will overrun and oversail the eastern footway of the onslip where a load bearing surface should be laid and one road sign should be removed. Loads will oversail the western edge of the onslip.
		High Loads High loads such as towers will continue straight across the roundabout where a load bearing surface should be laid.
		Swept path drawing SK18 is included in Appendix B.
	Plannohith	
y/e		

POI	Constraint	Details
10	N69 / N18 Dock Road East Roundabout	High loads will continue straight ahead taking the 2 <sup>nd</sup> exit.  Loads will oversail the northern edge of the roundabout island where one chevron sign should be removed. Loads will oversail the northern edge of the exit arm however no mitigation is required.  Swept path drawing SK19 is included in Appendix B.
34	N69 Roundabout North of Dooradoyle	High loads will take the 2nd exit at the roundabout.  Loads will oversail the north western verge of the central island where one chevron sign should be removed.  A Swept path drawing SK20 is included in Appendix B.
35	Shannonbridge Roundabout	High loads will take the first exit at the roundabout onto Shannon Bridge.  Loads will oversail the western verge where a section of guardrail and two signs should be removed.  A Swept path drawing SK21 is included in Appendix B.
36	Clonmachen Roundabout	High loads will take the third exit at the roundabout.  Loads will oversail the south western verge of the entry arm where two signs should be removed.  Loads will oversail the south west verge of the central island where one chevron sign should be removed.  A Swept path drawing SK22 is included in Appendix B.

37	Constraint	Details
	Coonagh Roundabout	Tower loads will take the second exit at the roundabout.  Loads will occupy the entire carriageway, however no physical mitigation measures are required.  A Swept path drawing SK23 is included in Appendix B.
38	Clondrinagh Roundabout	Tower loads will take the second exit at the roundabout.  Loads will oversail the southern verge on approach to the roundabout where one road sign and several stone bollards will need to be removed.  Loads will oversail the southern edge of the central island where one chevron sign should be removed.  A Swept path drawing SK24 is included in Appendix B.
39	R445 Roundabout North East of the Two Mile Inn	Tower loads will take the first exit at the roundabout and continue on the R445.  Loads will oversail the southern verge of the centra island, however no physical mitigation works are required.  A Swept path drawing SK25 is included in Appendix B.

# POI Constraint Details 40 R445 / N18 Slip Road Roundabout Tower loads will take the second exit at the roundabout. Loads will oversail the southern verges of both the exit arm / entry arm and the southern verge of the central island. One road sign should be removed from the entry. The tower loads will then join the blade loads and will proceed northbound on the N18. A Swept path drawing SK26 is included in Appendix B. M6 Gortnahoon Toll - Limerick Tunnel Blade loads should utilise the wide load lane to transit through the toll area. The tunnel has a height restriction of 4.65m. Upon selection of the haulier, they should confirm that they are able to load and carry the blade to meet these height restrictions.

Ballycasey Roundabout	Loads will depart the N18 and turn left onto the R471.  Loads will oversail the central island safety barriand bollards and the blade tip will oversail into the northern verge where trees and vegetation should be cleared. Potential third party land required.  Loads will oversail the verge on the inside of the same contents.
VED	and bollards and the blade tip will oversail into the northern verge where trees and vegetation shound be cleared. Potential third party land required.
	Loads will oversail the vorce on the incide of t
	left bend where three road signs, two lightic columns, trees, vegetation and the crash barr should be removed. A land search recommended to confirm the extent of the adopt boundary.
	A Swept path drawing SK27 is included Appendix B.
Cappagh Bends	Loads will continue through the right / left be section.
772	Loads will oversail both sides of the road throuthe section and <b>third party land</b> will be required both sides. Vegetation, trees, fence and to chevron signs to be removed.
	A Swept path drawing SK28 is included Appendix B.
Railway Bridge, Sixmilebridge	Loads will transit over the railway line enter Sixmilebridge.
	The vertical profile of the road at this location pronounced and should be reviewed during the trun stage to ascertain if tar wedges will be requir to prevent grounding.

#### POI Constraint **Details** will 45 R471 Right Bend, Sixmilebridge Loads transit through the town of Sixmilebridge. It is recommended that the swept path assessment is repeated on a topographical survey base to confirm the feasibility of the manoeuvre. The client has received confirmation from Clare County Council that there are no weight restrictions on the River Bridge. A full traffic management plan will be required for the movement of loads through the town and parking restrictions will be required. Loads will overrun and oversail the northern footway on entry to the town where a load bearing surface should be laid and one road sign and one tree should be removed. Loads will oversail both the northern footway and the southern bridge parapet when crossing the bridge. Third party land will be required. Loads will oversail the northern footway on exit from the bridge and overrun the footway buildout where load bearing surface should be laid. Parking should be suspended. The vertical profile of the road over the bridge is pronounced and should be reviewed during the test run stage to ascertain if tar wedges will be required to prevent grounding. Early engagement with Clare County Council is recommended to ensure that they agree with the proposed mitigation measures. A Swept path drawing SK29 is included in Appendix B.

POI	Constraint	Details
46, 47	R471 Bends, Sixmilebridge	Loads will continue through the constrained left / right bends section where a topographical survey is recommended.
		Loads will oversail both sides of the road throughout the bends with <b>third party land</b> required on both sides of the road.
		Loads will overrun and oversail the verge on the inside of the right bend where a load bearing surface should be laid and bollards should be removed. A land search is required to confirm whether this is part of the adopted road boundary.
		Vegetation, trees, five utility poles, two road signs and bollards should be removed throughout the section.
		A Swept path drawing SK30 is included in Appendix B.
48	R471 Right Bends North of Ballyliddane	Loads will continue through the left bend.
		Loads will overrun and oversail into third party land on the inside of the left bend where a load bearing surface should be laid. Trees and vegetation to be removed. Existing underground utilities should be protected.
		Loads will oversail the south western verge where a land search should be completed to confirm the extent of adopted boundary available.
		A Swept path drawing SK31 is included in Appendix B.
49	R471 East of Sixmilebridge	The vertical profile of the road at this location is pronounced and should be reviewed during the test run stage to ascertain if tar wedges will be required to prevent grounding.
.0		The road narrows at this point and widening will be required. A 4.5m wide running width and a 5.5m clearance width should be maintained along the route which will require the removal of trees, vegetation and street furniture.

POI	Constraint	Details
50	R471 East of Ballyliddane East	Subject to the results of a swept path assessment it is anticipated that loads will oversail both sides of the road. The verges should be reprofiled to allow oversail and vegetation, trees and street furniture should be removed. Three utility poles should be removed.
		The road narrows at this point and widening will be required. A 4.5m wide running width and a 5.5m clearance width should be maintained along the route which will require the removal
51	R471 East of Ballyliddane East	Subject to the results of a swept path assessment it is anticipated that loads will oversail the verge on the inside of the bend where vegetation should be cleared.
		The vertical profile of the road at this location is pronounced and should be reviewed during the test run stage to ascertain if tar wedges will be required to prevent grounding.
		It is strongly recommended that a full overhead utility search is carried out along the route prior to deliveries to ensure that height clearances are suitable for normal temperature ranges.
52	R471 West of Cooleycasey	Subject to the results of a swept path assessment it is anticipated that loads will oversail the verge on the inside of the right bend where trees and vegetation should be cleared. The proximity of the blade tip to the utility poles should be confirmed during the test run.
		The vertical profile of the road at this location is pronounced and should be reviewed during the test run stage to ascertain if tar wedges will be required to prevent grounding.
53	R471 West of Cooleycasey	The vertical profile of the road at this location is pronounced and should be reviewed during the test run stage to ascertain if tar wedges will be required to prevent grounding. The major concern is blade tip strike when the road starts to climb again.

POI	Constraint	Details
54	R471 Right Bend, Cooleycasey	Loads will continue through the right bend.
		Loads will oversail both verges through the bend with <b>third party land</b> required to the south of the road. Vegetation / trees should be trimmed and one utility pole should be removed.
		A Swept path drawing SK32 is included in Appendix B.
		ee <sup>S</sup>
55	R471 East of Cooleycasey	Subject to the results of a swept path assessment it is anticipated that loads will oversail the verge on the inside of the bend where vegetation, trees and street furniture should be cleared. Two utility poles should be removed and <b>third party land</b> will be required.
	and I have	The vertical profile of the road at this location is pronounced and should be reviewed during the test run stage to ascertain if tar wedges will be required to prevent grounding.
		It is strongly recommended that a full overhead utility search is carried out along the route prior to deliveries to ensure that height clearances are suitable for normal temperature ranges.
		The road narrows at this point and widening will be required. A 4.5m wide running width and a 5.5m clearance width should be maintained along the route which will require the removal.
56	R471 Right Bend, Cloughoolia	The road narrows on approach to POI 56 and some localised widening may be required to achieve the minimum 4.5m running width and vegetation trimming along the route will be necessary to provide the minimum 5m clearance envelope.
		Loads will oversail into <b>third party land</b> on both sides of the road through the right bend. Vegetation, two utility poles, a section of fence and one sign should be removed.
2/6		The vertical profile of the road at this location is pronounced and should be reviewed during the test run stage to ascertain if tar wedges will be required to prevent grounding.
		A Swept path drawing SK33 is included in Appendix B.

POI	Constraint	Details
57	R471 Oatfield	The road narrows at this point and widening will be required. A 4.5m wide running width and a 5.5m clearance width should be maintained along the route which will require the removal
58	R471 East of Clontra East	Subject to the results of a swept path assessment it is anticipated that loads will overrun and oversail the verge on the inside of the bend where the embankment, hedge, trees and one utility pole should be removed.  The vertical profile of the road at this location is pronounced and should be reviewed during the test run stage to ascertain if tar wedges will be required to prevent grounding.
59	R471 Truagh	The vertical profile of the road at this location is pronounced and should be reviewed during the test run stage to ascertain if tar wedges will be required to prevent grounding.
60	R471 East of Truagh	The vertical profile of the road at this location is pronounced and should be reviewed during the test run stage to ascertain if tar wedges will be required to prevent grounding.
3,6		It is strongly recommended that a full overhead utility search is carried out along the route prior to deliveries to ensure that height clearances are suitable for normal temperature ranges.  The road narrows at this point and widening will be required. A 4.5m wide running width and a 5.5m
		clearance width should be maintained along the route which will require the removal.

POI	Constraint	Details
61	R471 / R465 Crossroads	Loads will continue straight ahead at the crossroads. Escorts will need to hold all traffic on the A465 to allow loads to safely cross.
	STOP	The road narrows further following the crossroads. Checks will be required onsite to ensure that adequate width (5m minimum) is available for the proposed loads.
		The vertical profile of the road at this location is pronounced and should be reviewed during the test run stage to ascertain if tar wedges will be required to prevent grounding.
62	R471 Right Bend East of Truagh	Loads will continue through the right bend. It is recommended that a topographical survey is completed and the swept path assessment is repeated. It is not possible to accurately see the river bridge with available mapping.
		Loads will oversail into <b>third party land</b> on both sides of the road. Loads to be raised to their maximum suspension settings to allow oversail of the bridge parapet however care should be taken to ensure that the overhead utility wire is not impacted.
		Trees, vegetation and one utility pole to be removed.
	Khijonu	The vertical profile of the road at this location is pronounced and should be reviewed during the test run stage to ascertain if tar wedges will be required to prevent grounding.
		A Swept path drawing SK34 is included in Appendix B.
63	R471 West of Briarfield	Subject to the results of a swept path assessment, it is anticipated that loads will oversail and overrun the inside of the bend where vegetation should be cleared. Two road signs should be removed and potential <b>third party land</b> required.
46		

POI	Constraint	Details
64	R471 / R463 Junction	Loads will turn left onto the R463 at the junction.
		Loads will oversail the south western verge on approach to the junction.
		Loads will overrun and oversail the verge on the inside of the left bend where a load bearing surface should be laid and six road signs, one utility pole and trees / vegetation should be removed. <b>Third party land</b> required.
		A Swept path drawing SK35 is included in Appendix B.
27	R463 / R466 Junction	Loads will turn left onto the R466 at the junction.
		Loads will oversail the south eastern verge into third party land where one road sign and vegetation and trees should be removed.
		Loads will overrun and oversail the inside of the left bend where a load bearing surface should be laid. Four road signs and vegetation and trees should be removed. <b>Third party land</b> should be removed.
		Loads will oversail both verges on exit from the junction where vegetation should be trimmed.

Loads would then follow the same route as Route 1 shown in POIs 28-33.

## 3.4 Swept Path Assessment Results and Summary

The detailed swept path drawings for the locations assessed are provided in Appendix B for review. The drawings in Appendix B illustrate tracking undertaken for the worst-case loads at each location.

The colours illustrated on the swept paths are:

- Grey / Black OS / Topographical Base Mapping;
- Green Vehicle body outline (body swept path);
- Red Tracked pathway of the wheels (wheel swept path); and
- Purple The over-sail tracked path of the load where it encroaches outwith the trailer (load swept path).

Where mitigation works are required, the extents of over-run and over-sail areas are illustrated on the swept path drawings.

Please note that where assessments have been undertaken using Ordnance Survey (OS) base mapping, there can be errors in this data source.

Where provided by the client, topographical data has been utilised. Please note that PF cannot accept liability for errors on the data source, be that OSI base mapping or client supplied data. Mapping has been augmented with screen grabbed aerial imagery for illustration only. The accuracy of this mapping cannot be confirmed by PF.

#### 3.5 Land Ownership

The limits of road adoption can vary depending upon the location of the site and the history of the road agencies involved. The adopted area is generally defined as land contained within a defined boundary where the road agency holds the maintenance rights for the land. In urban areas, this usually defined as the area from the edge of the footway across the road to the opposing footway back edge.

In rural areas the area of adoption can be open to greater interpretation as defined boundaries may not be readily visible. In these locations, the general rule is that the area of adoption is between established fence / hedges lines or a maximum 2m from the road edge. This can vary between areas and location and should be confirmed by the developer.

### 3.6 Summary Issues

It is strongly suggested that following a review of the desk based RSR, FTC should undertake the following prior to the delivery of the first abnormal loads, to ensure load and road user safety:

- That any necessary topographical surveys are undertaken and the swept path results completed;
- A review of axle loading on structures along the entire access route with the various road agencies is undertaken immediately prior to the loads being transported in case of last minute changes to structures;
- A review of clear heights with utility providers and the transport agencies along the route to ensure that there is sufficient space to allow for loads plus sufficient flashover protection (to electrical installations);
- That any verge vegetation and tree canopies which may foul loads is trimmed prior to loads moving;
- That a review of potential roadworks and or closures is undertaken once the delivery schedule is established in draft form:
- That a test run is completed to confirm the route and review any vertical clearance issues; and
- That a condition survey is undertaken to ascertain the extents of road defects prior to loads commencing to protect the developer from spurious damage claims.

The developer should undertake the necessary land negotiations and obtain the rights and permits to upgrade the roads as appropriate. The liaison with overhead utility providers and an ecological review of the tree canopy should be undertaken.

## 4 Summary

### 4.1 Summary of Access Review

PF has been commissioned by Fehily Timoney and Company (FTC) to prepare a desk-based Route Survey Report to examine the issues associated with the transport of AIL turbine components to the development site. Swept path assessments have been prepared at a number of locations which were considered to be key along the route.

This report identifies the key points and issues associated with the proposed routes and outlines the issues that will need to be considered for successful delivery of components.

The report is presented for consideration to FTC. Various road modifications, structural reviews and interventions are required to successfully access the site. If these are undertaken, access to the consented wind farm site is considered feasible.

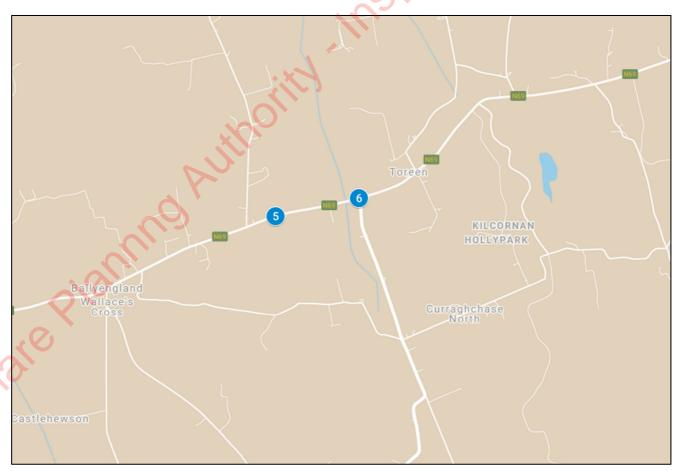
#### 4.2 Further Actions

The following actions are recommended to pursue the transport and access issues further:

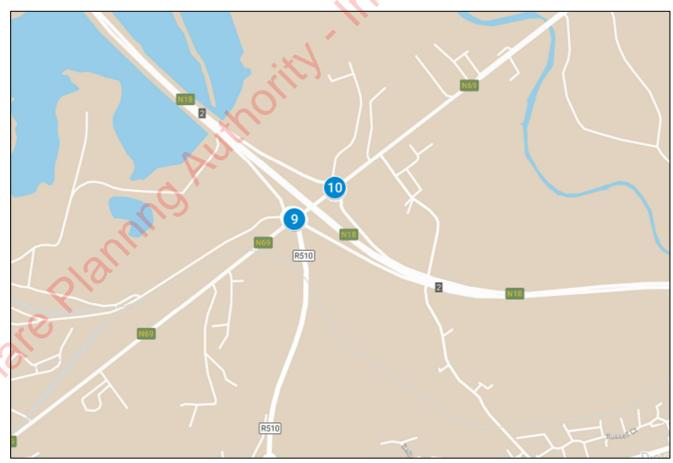
- Prepare detailed mitigation design proposals to help inform the land option / consultee discussions;
- Obtain the necessary land options;
- Undertake discussion with the affected utility providers and roads agencies;
- Obtain the necessary statutory licences to enable the mitigation measures; and
- Develop a detailed operational Transport Management Plan to assist in transporting the proposed loads.

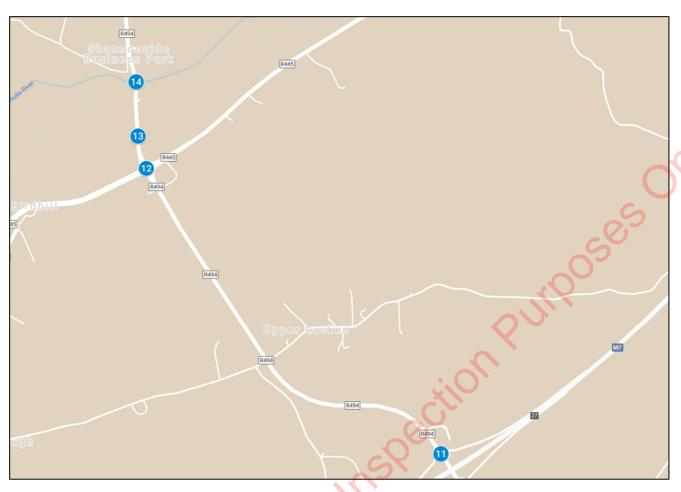
# Appendix A Points of Interest

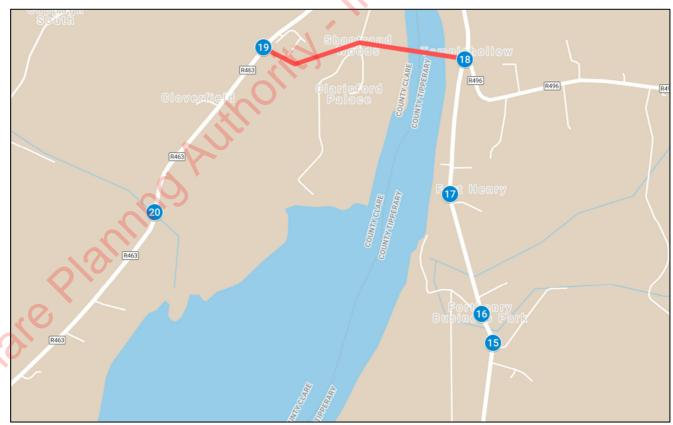


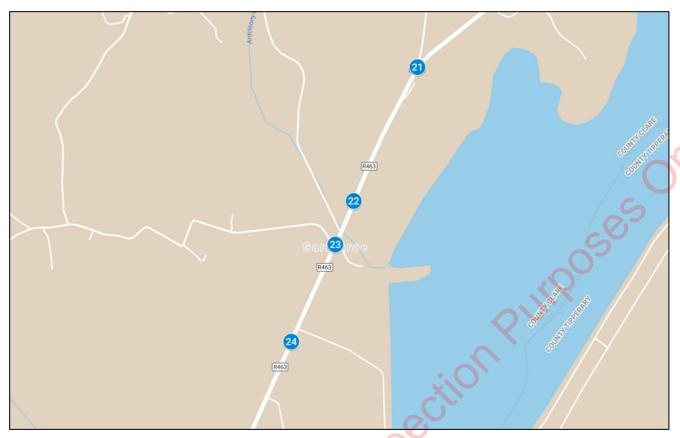


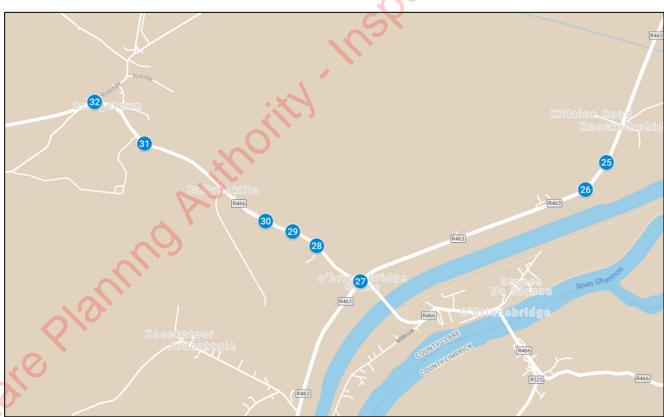


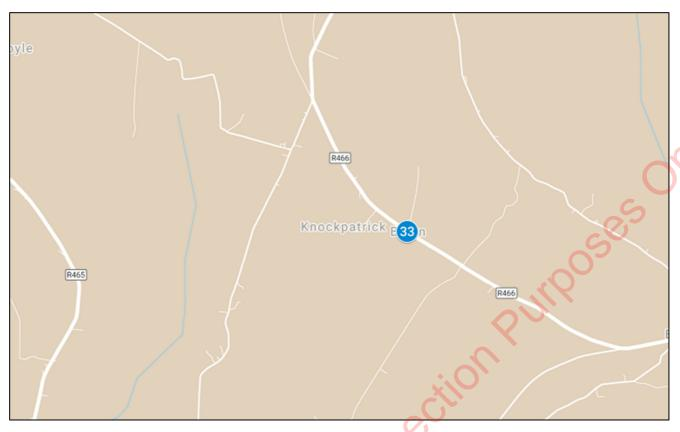


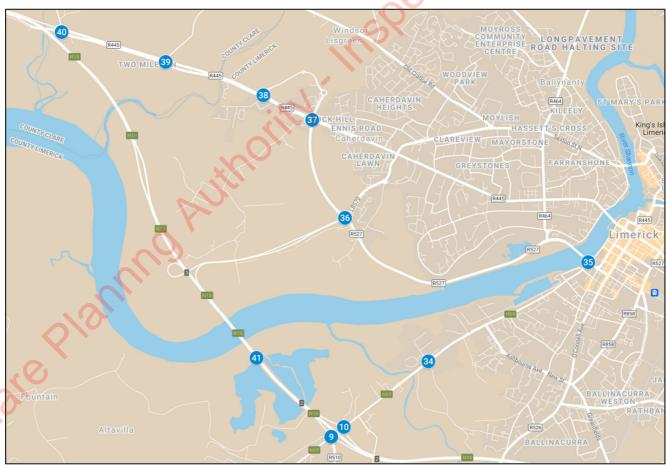


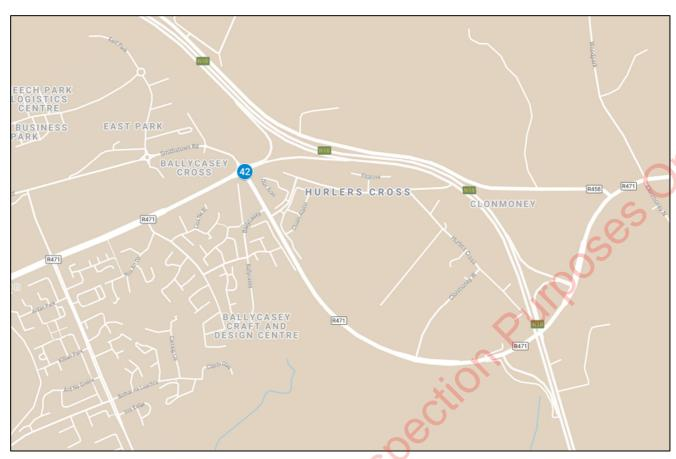


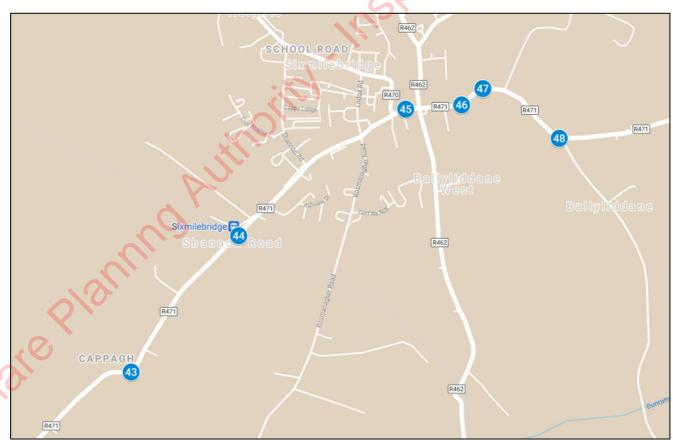


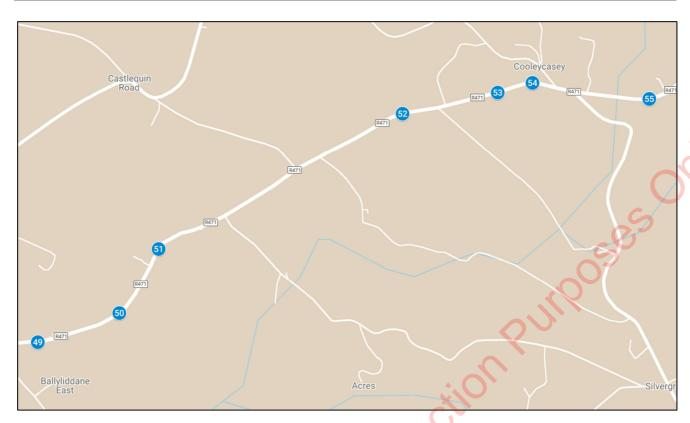


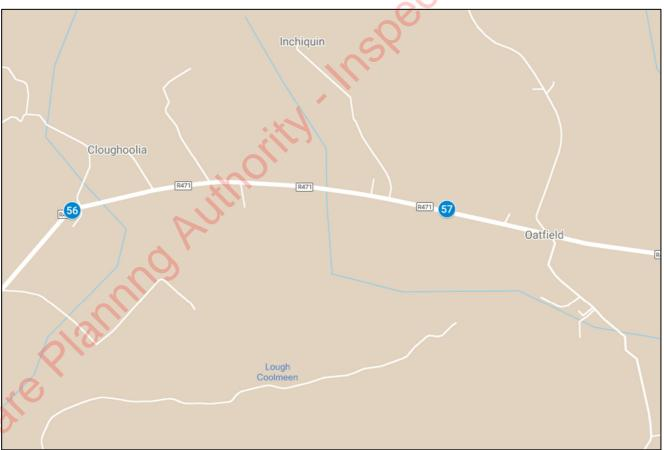


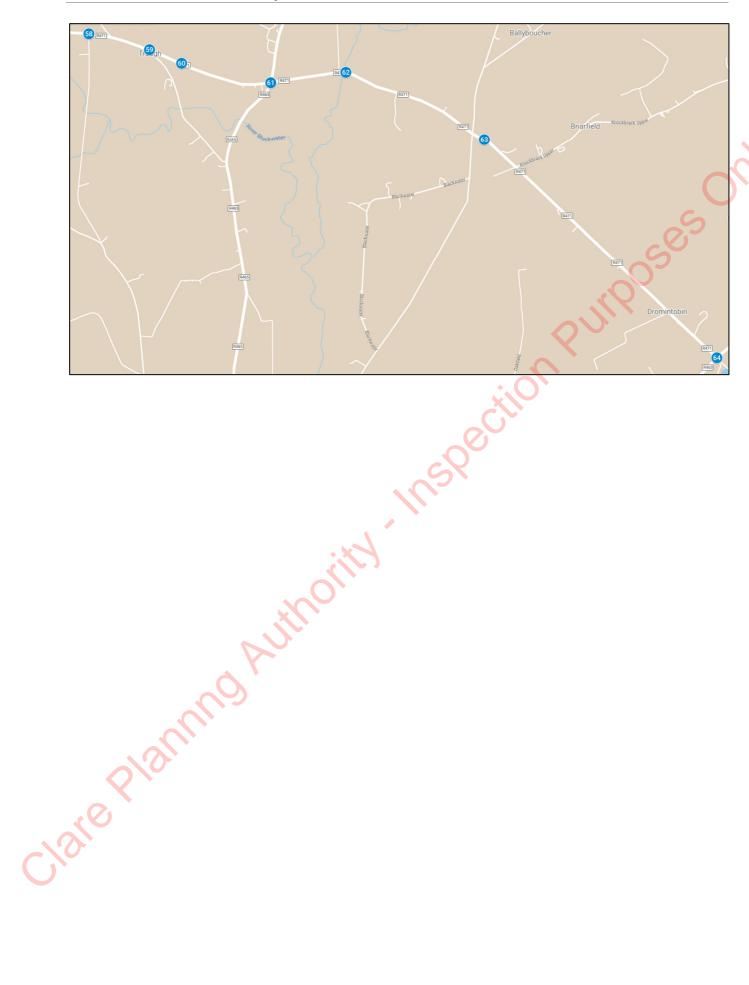








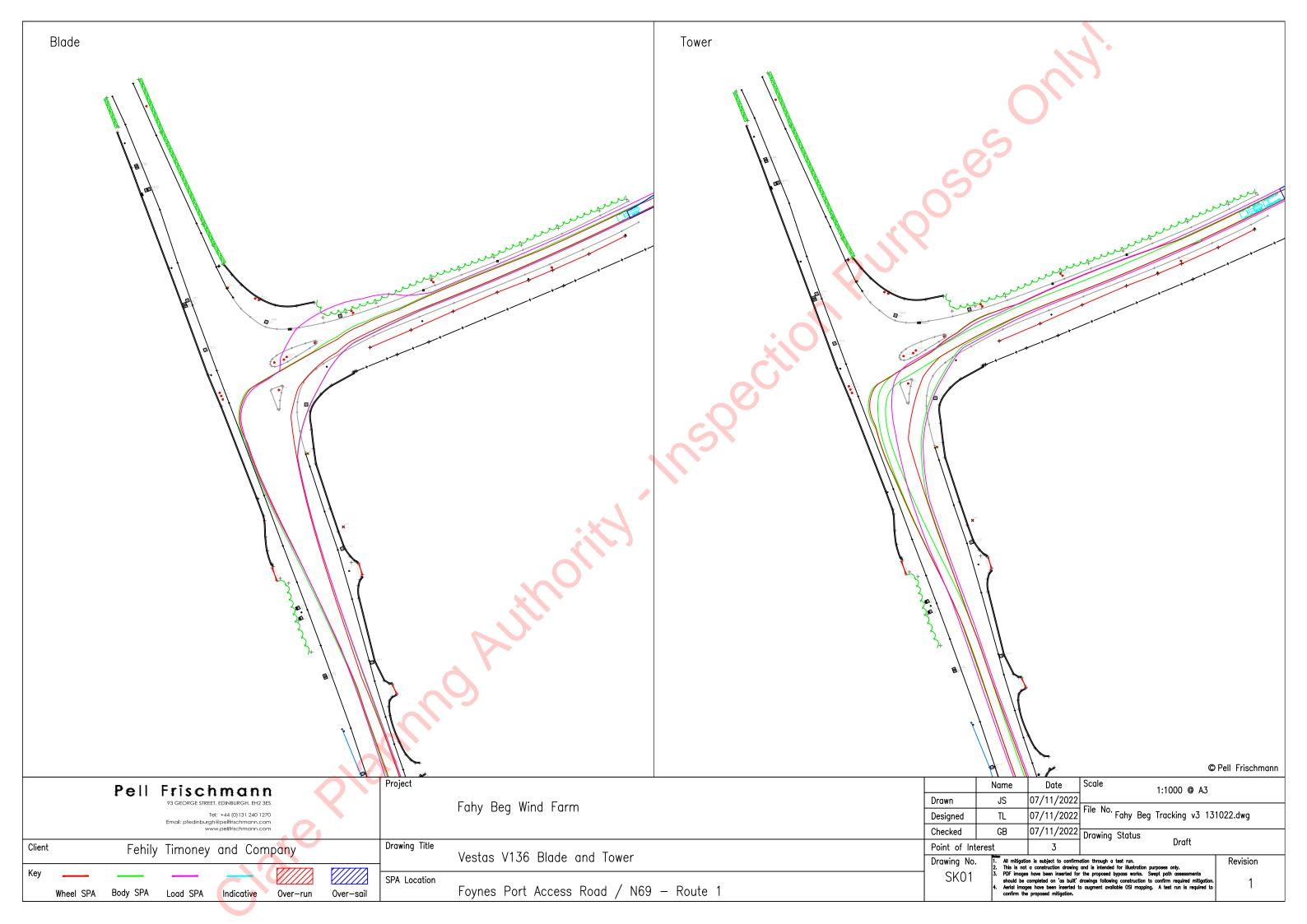


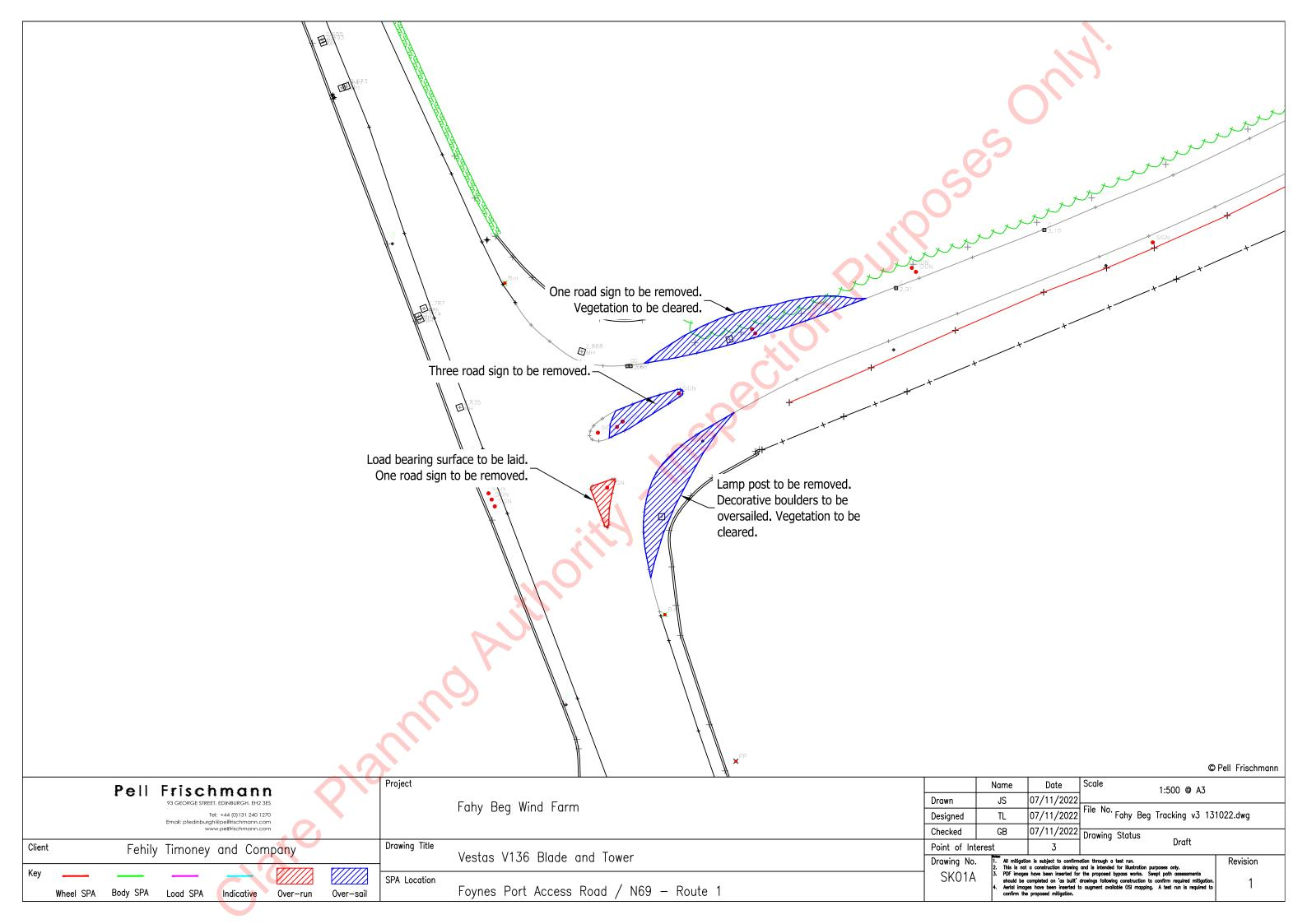


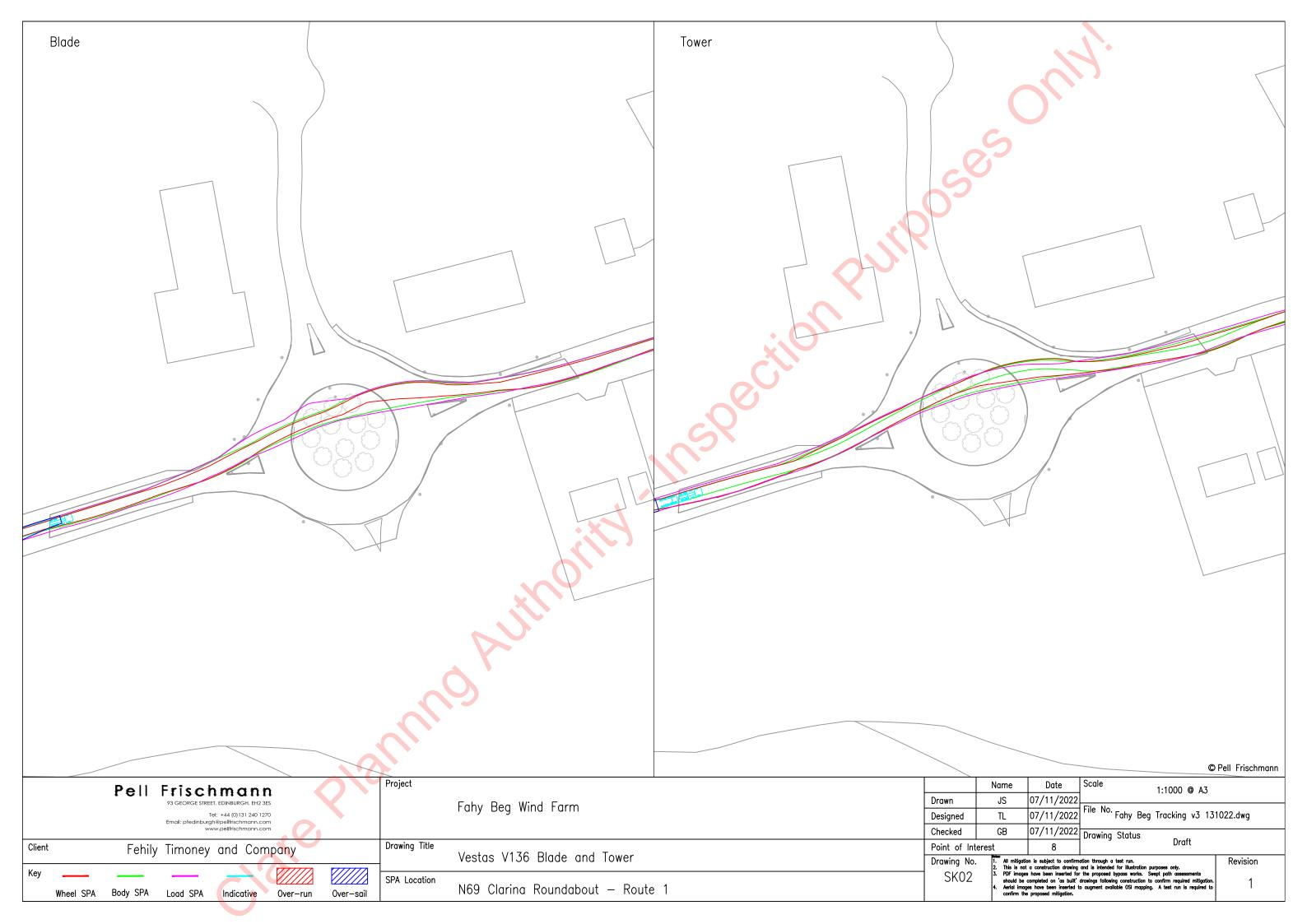
Pell Frischmann

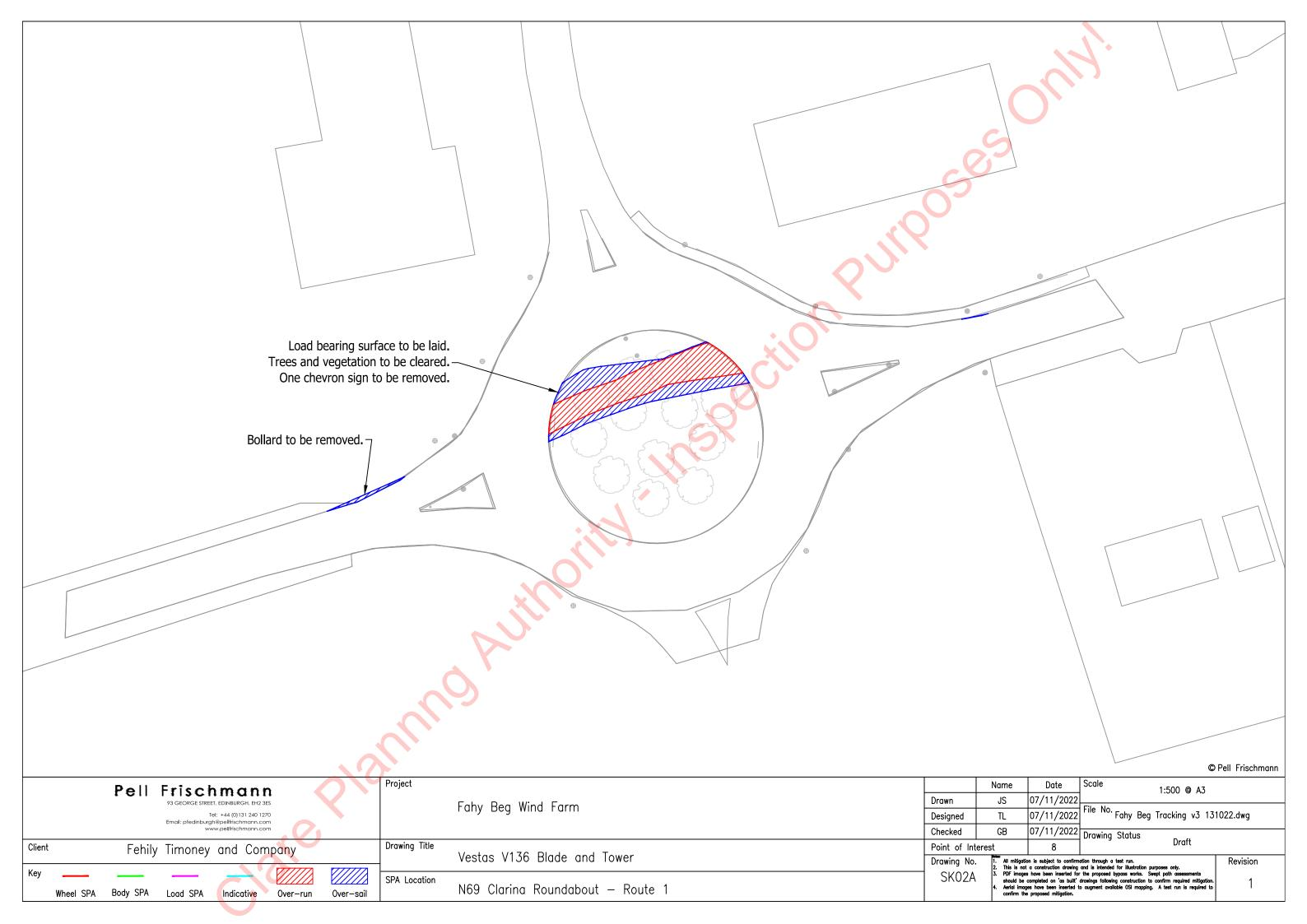
## Appendix B Swept Path Assessments

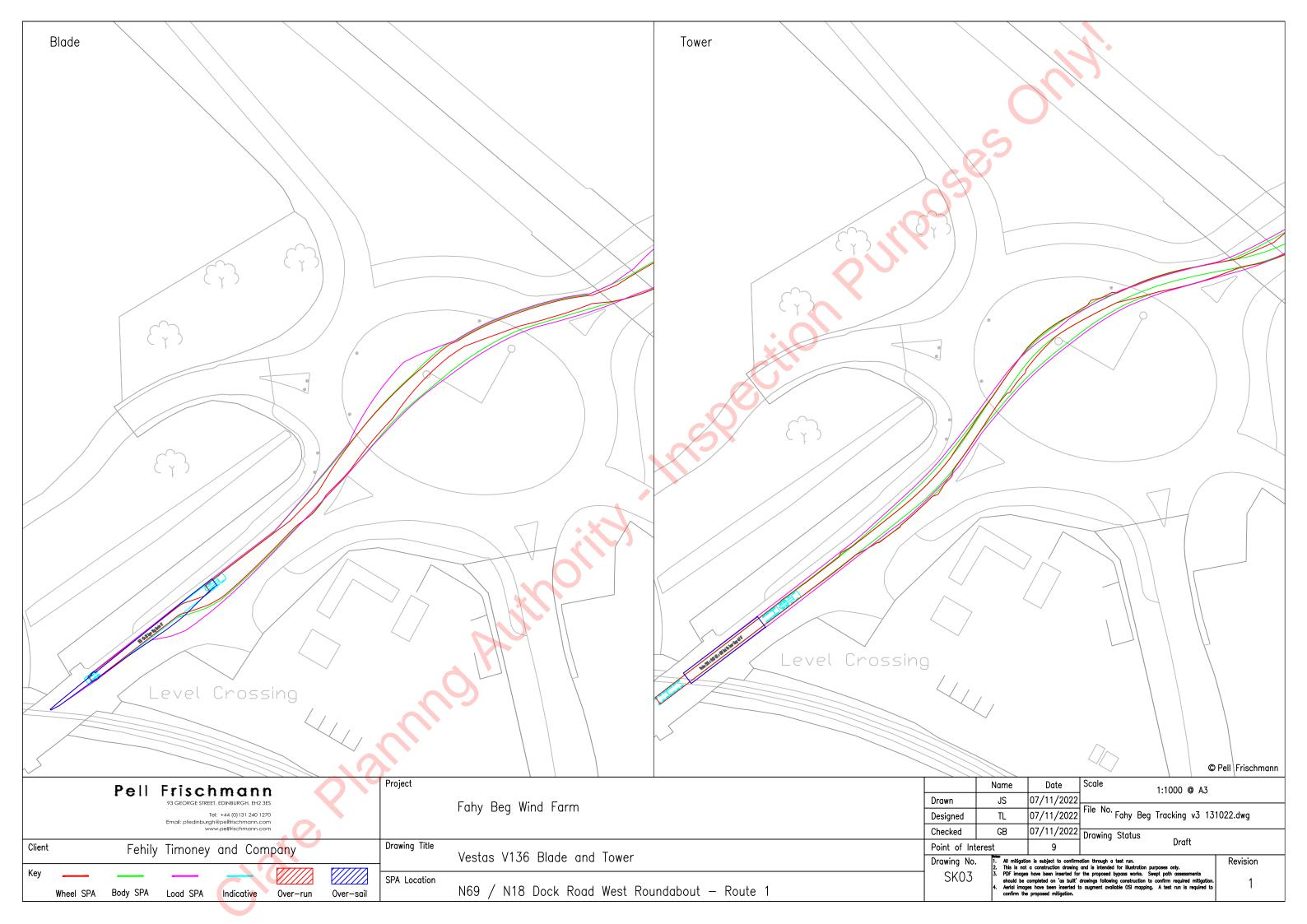


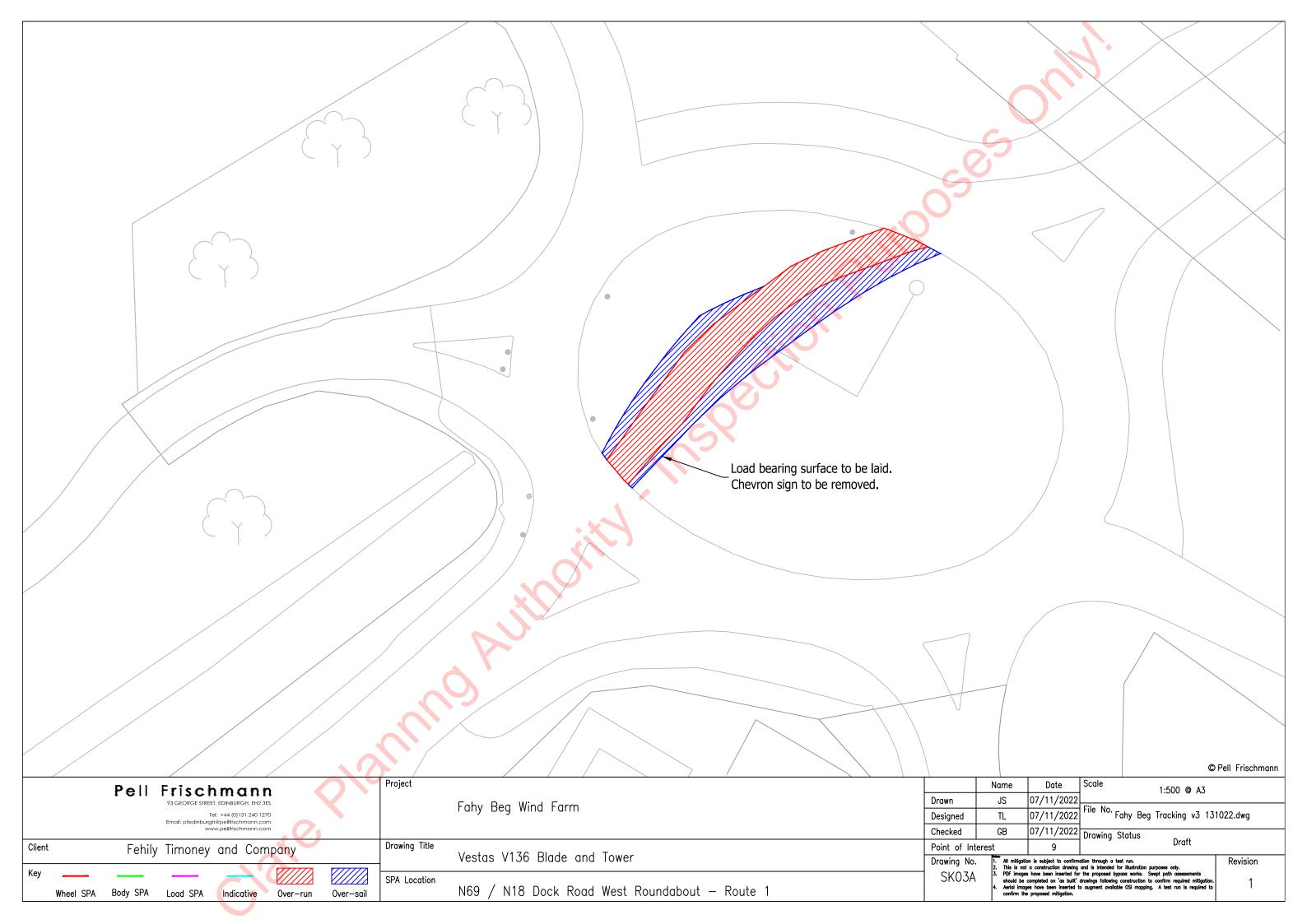


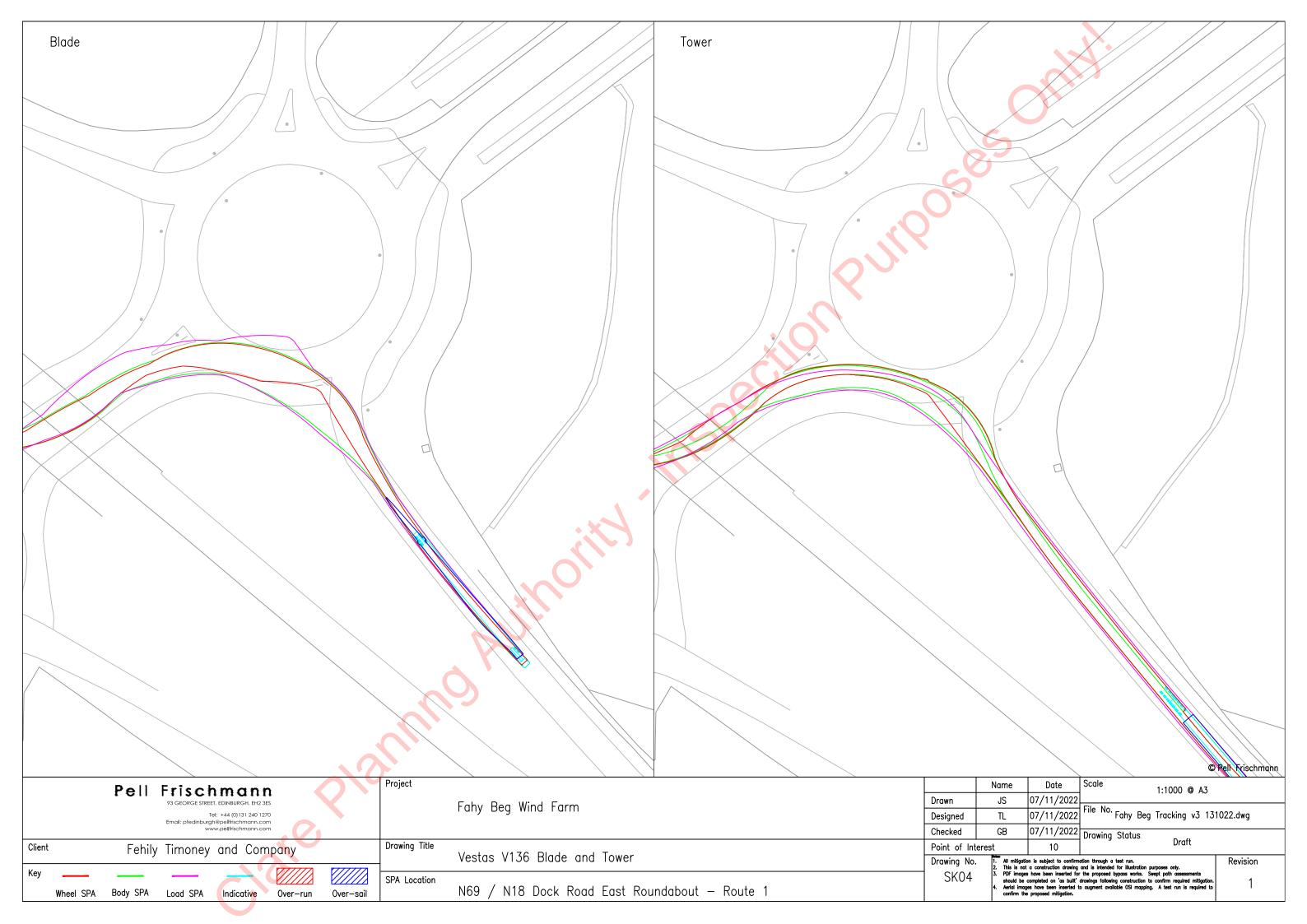


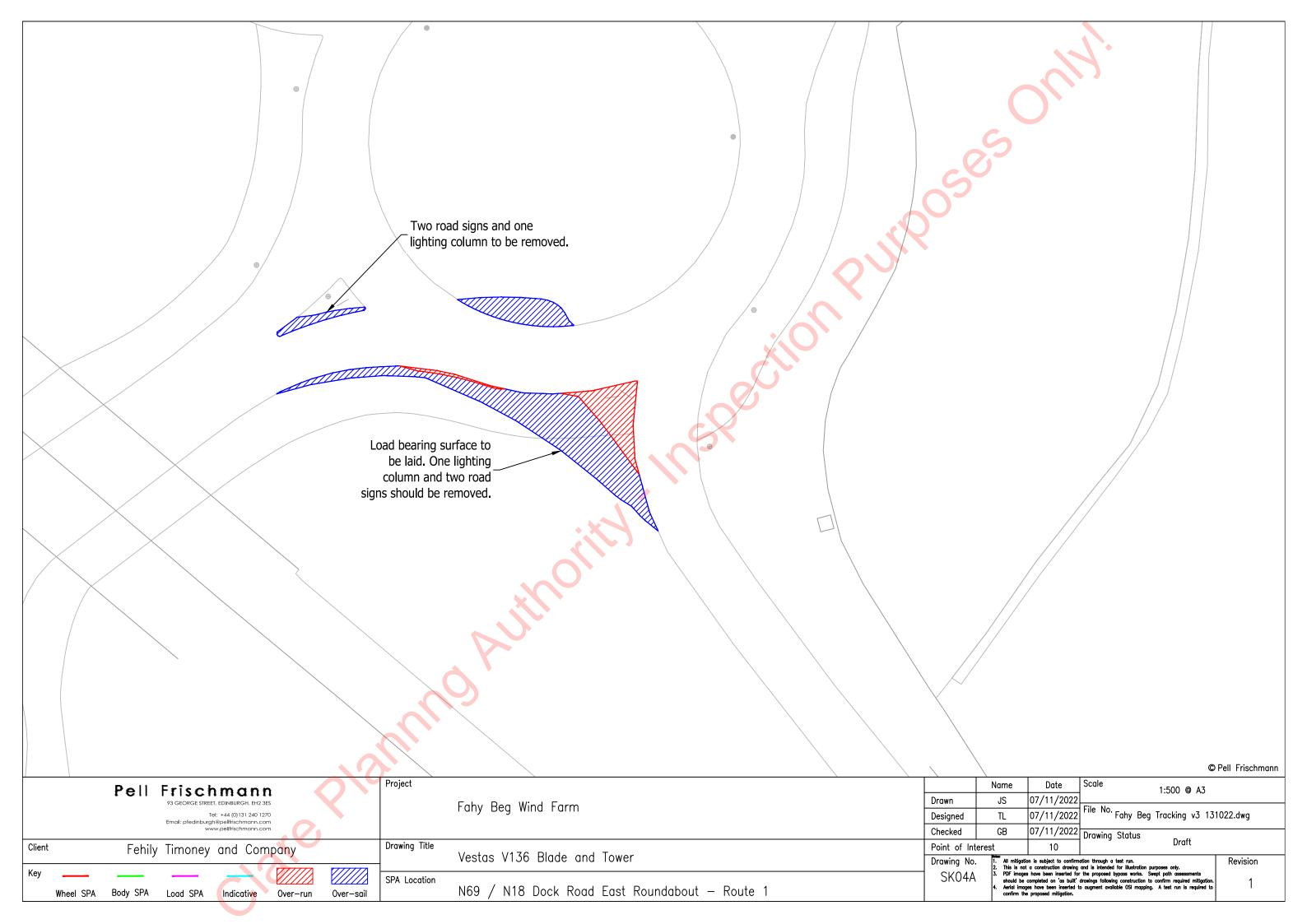


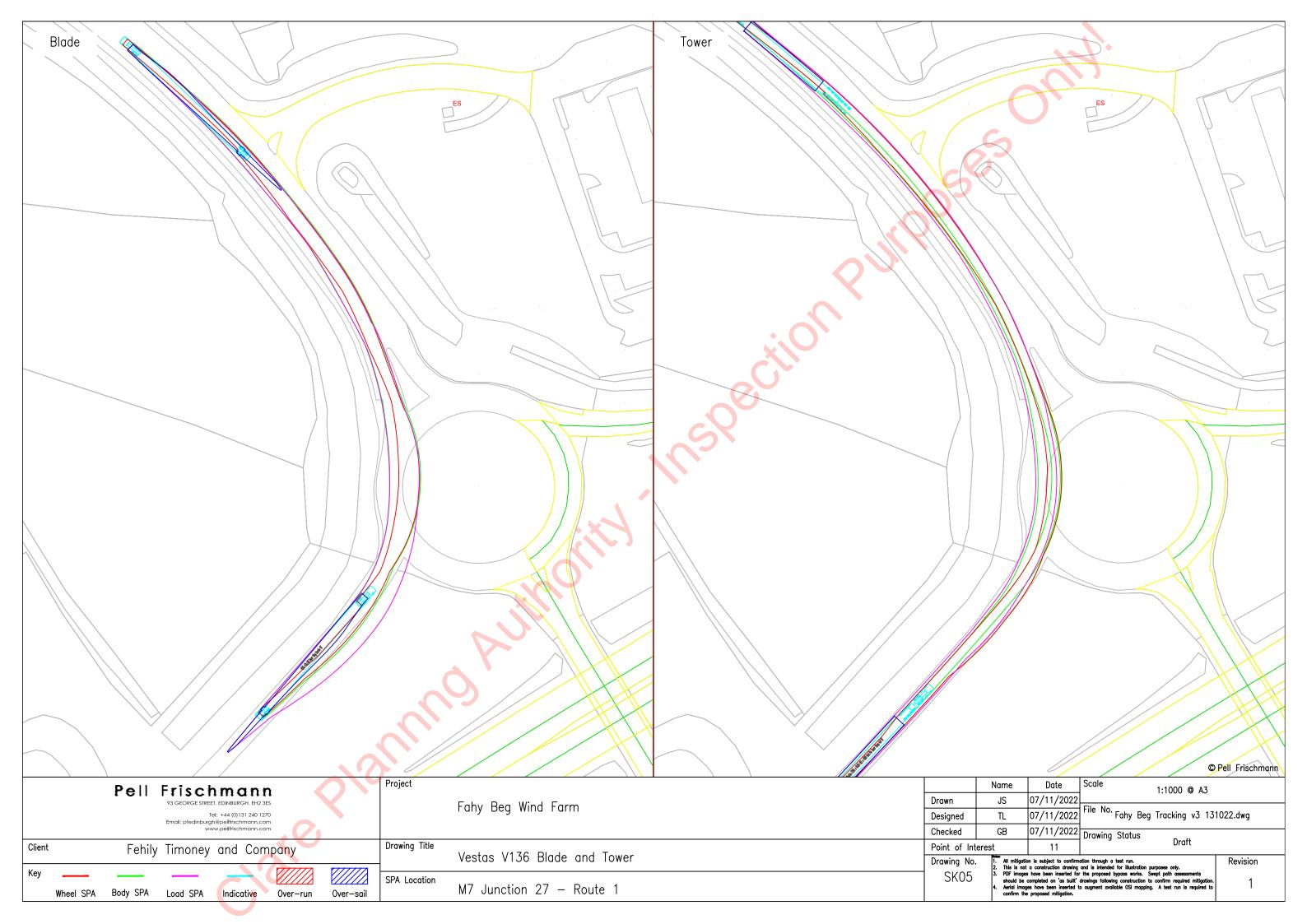


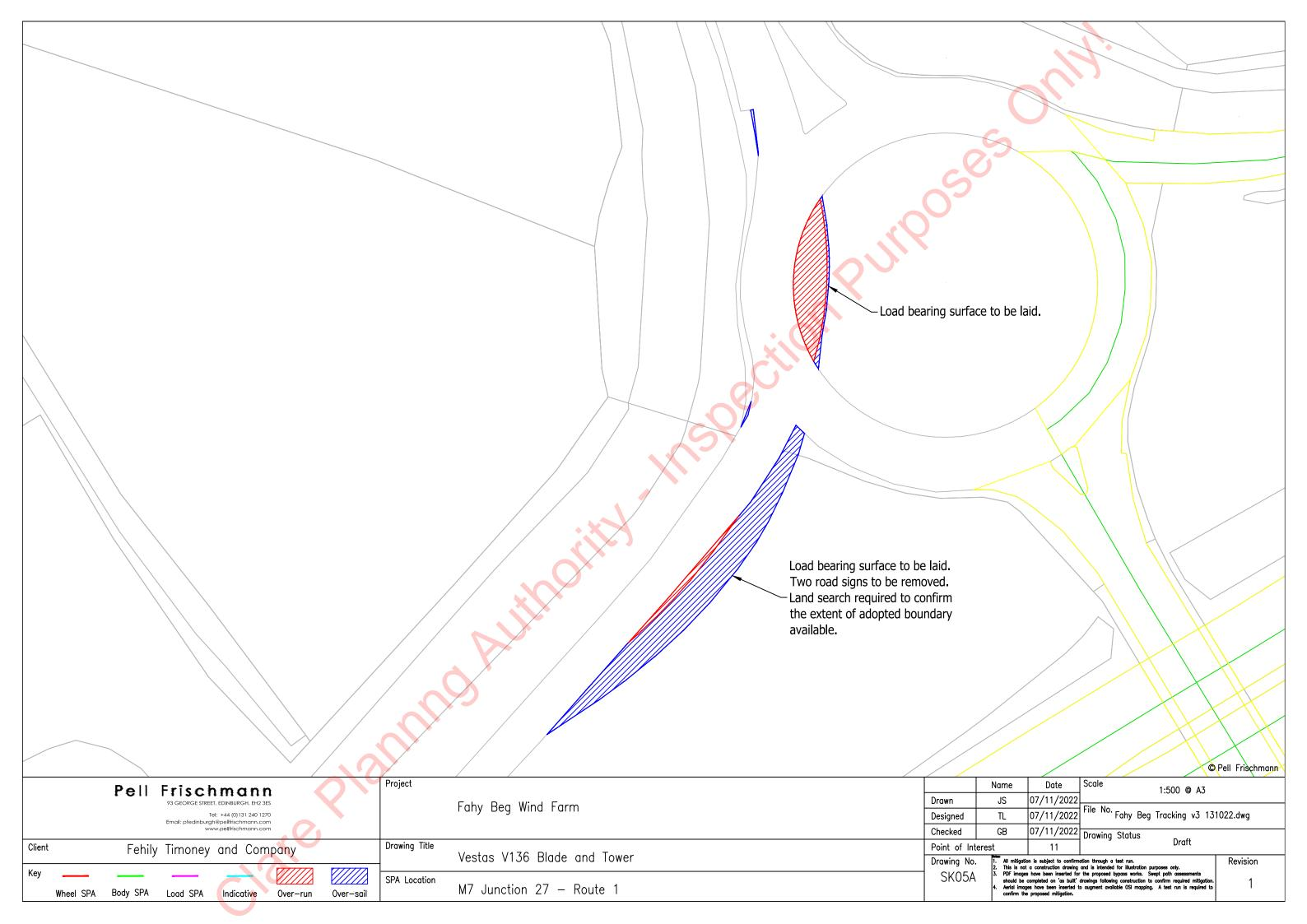


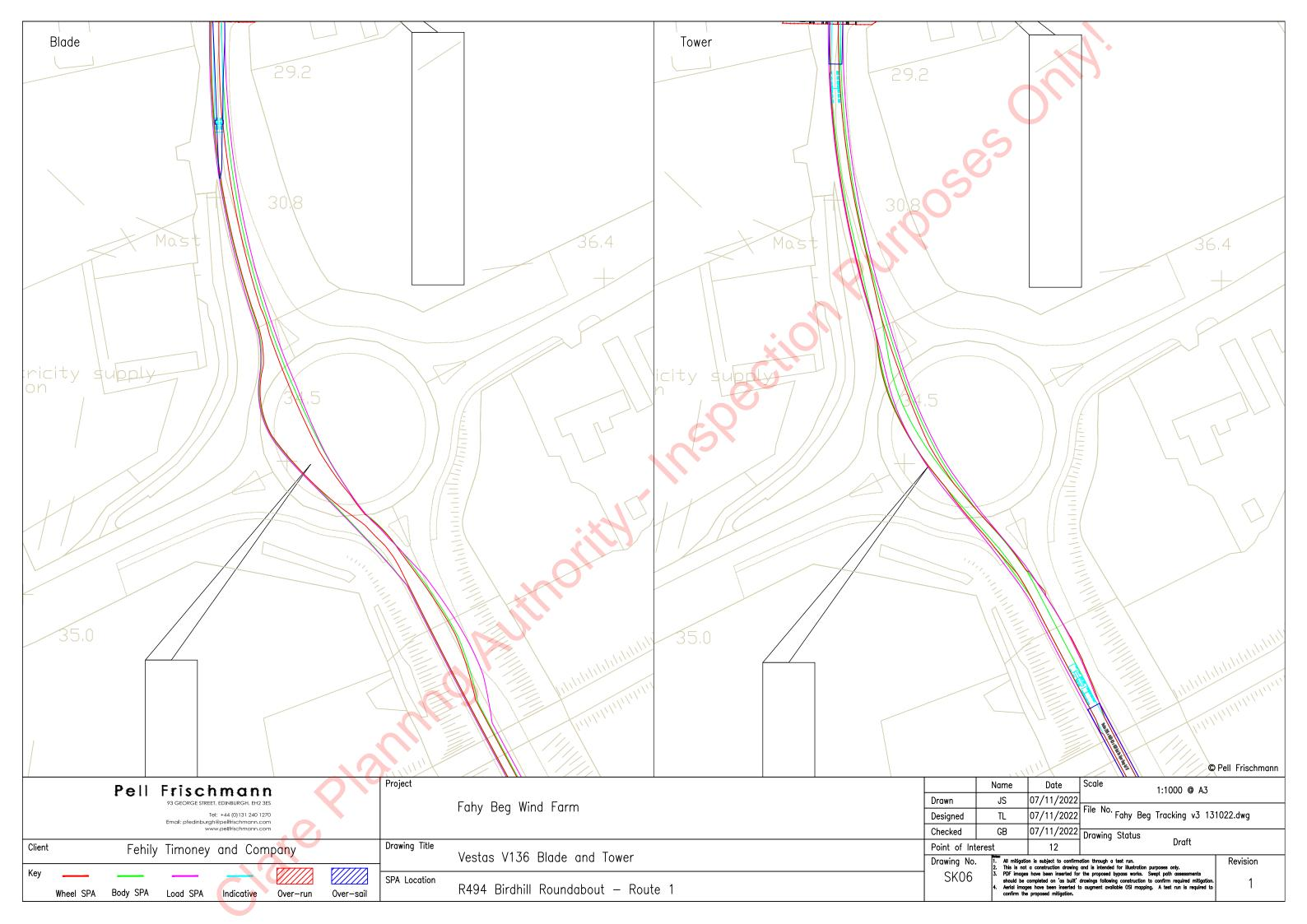


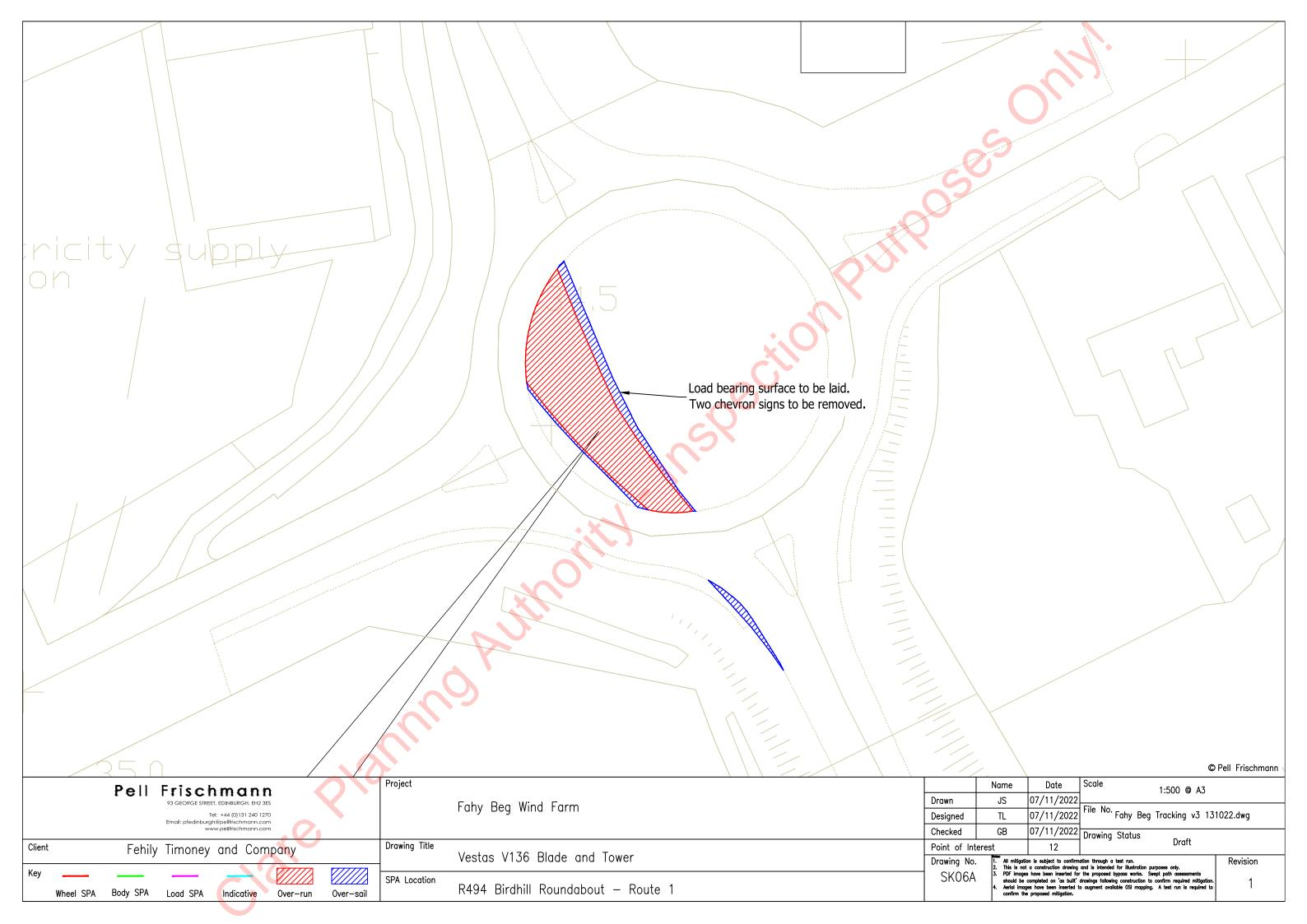


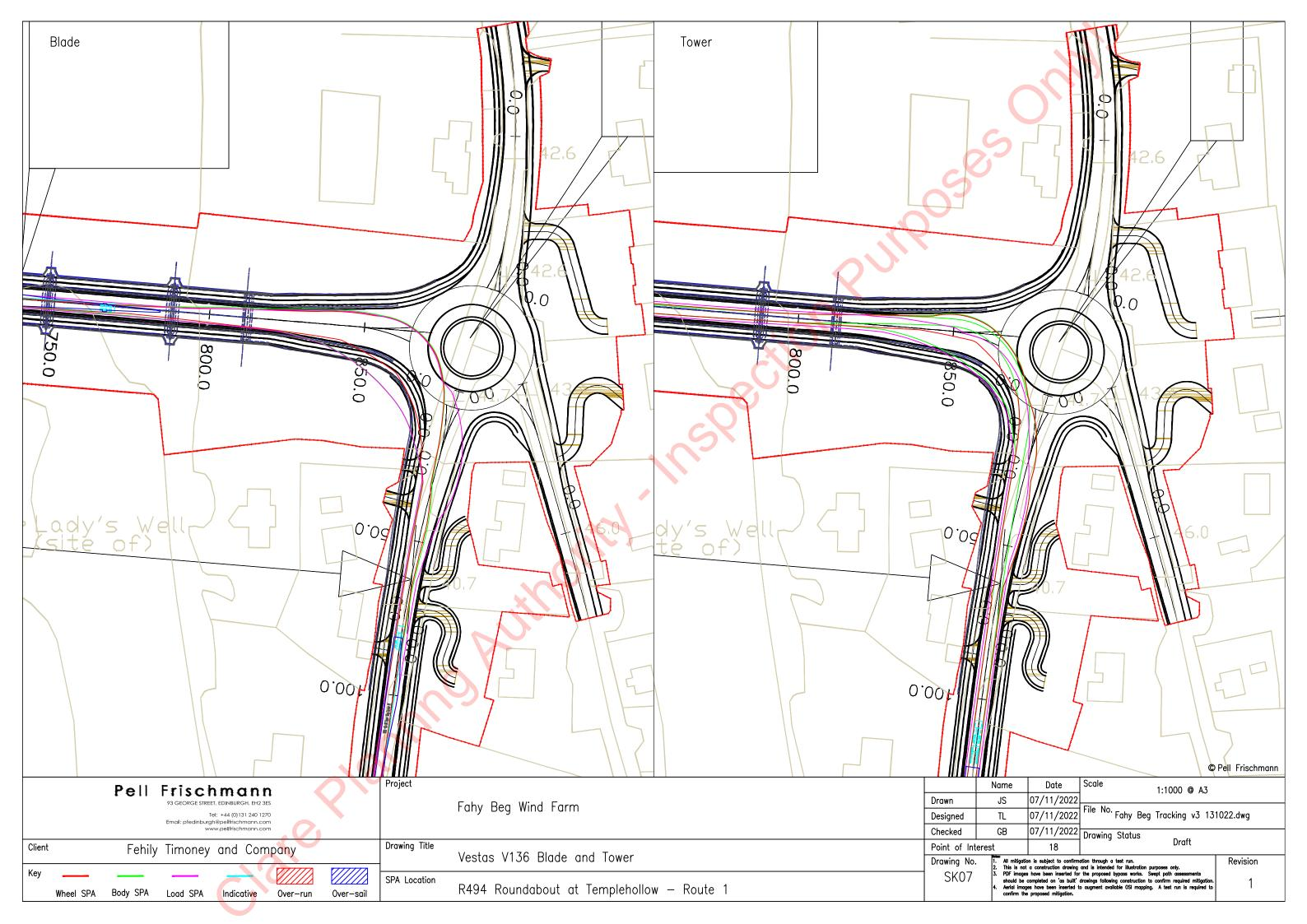


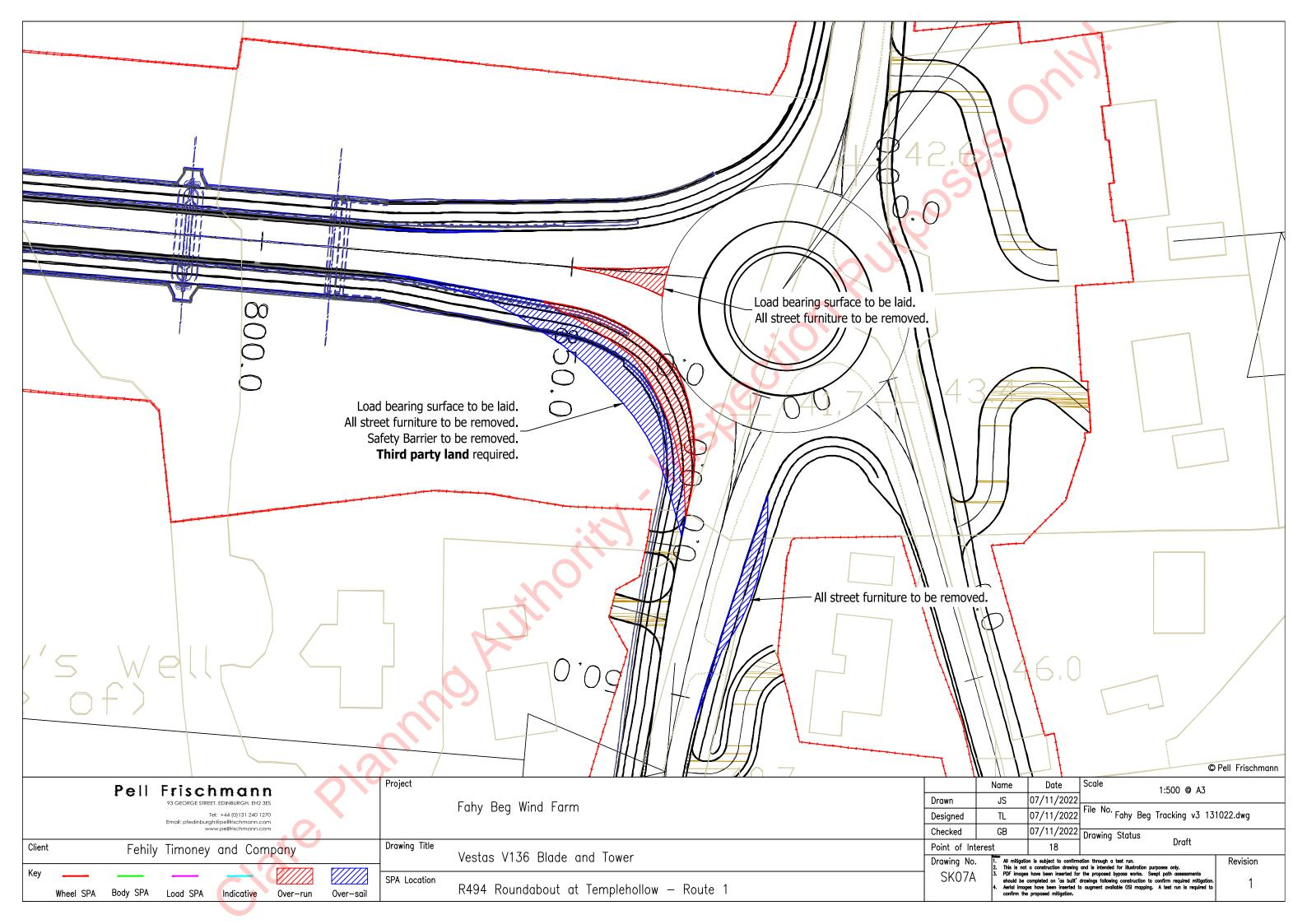


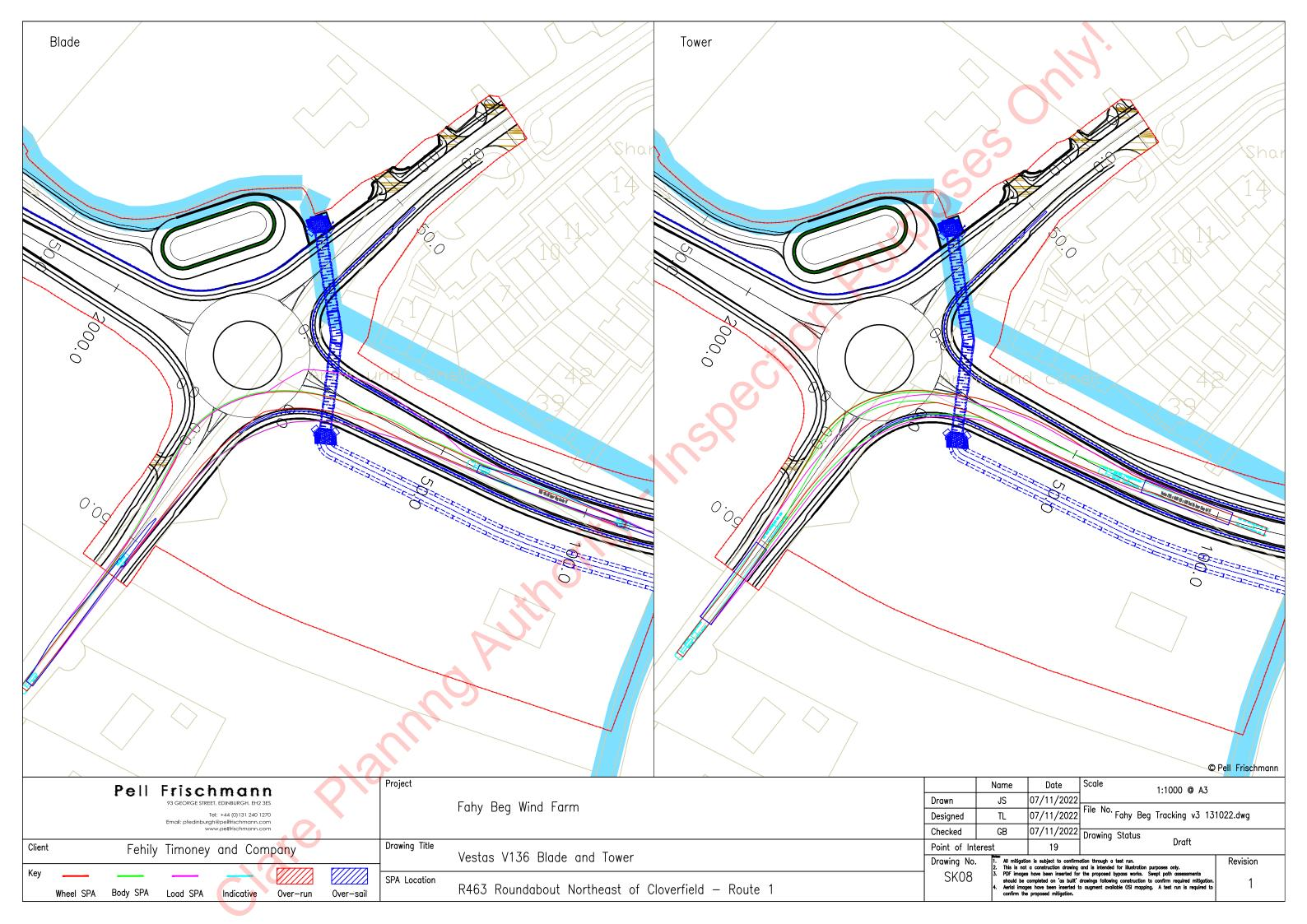


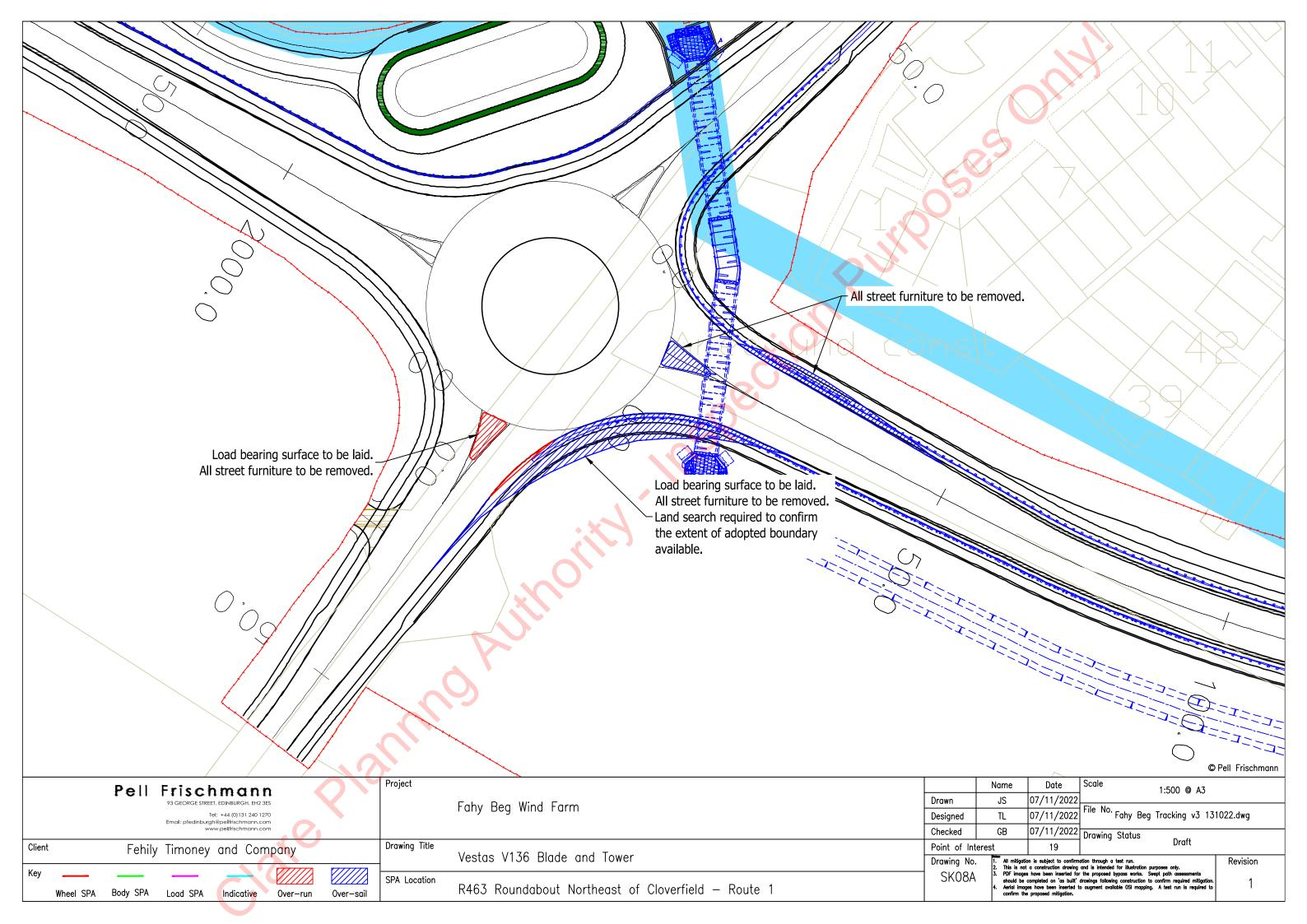




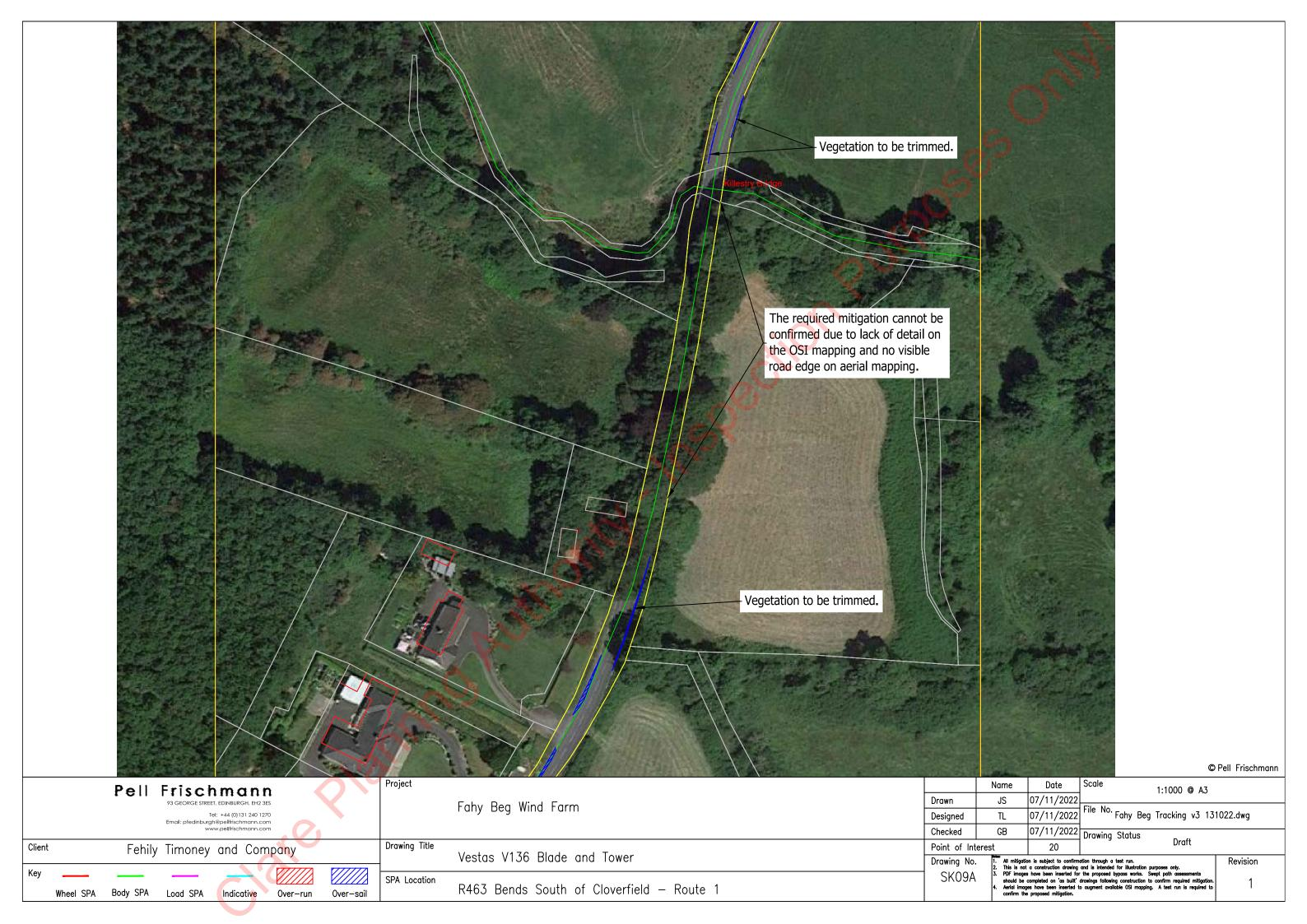




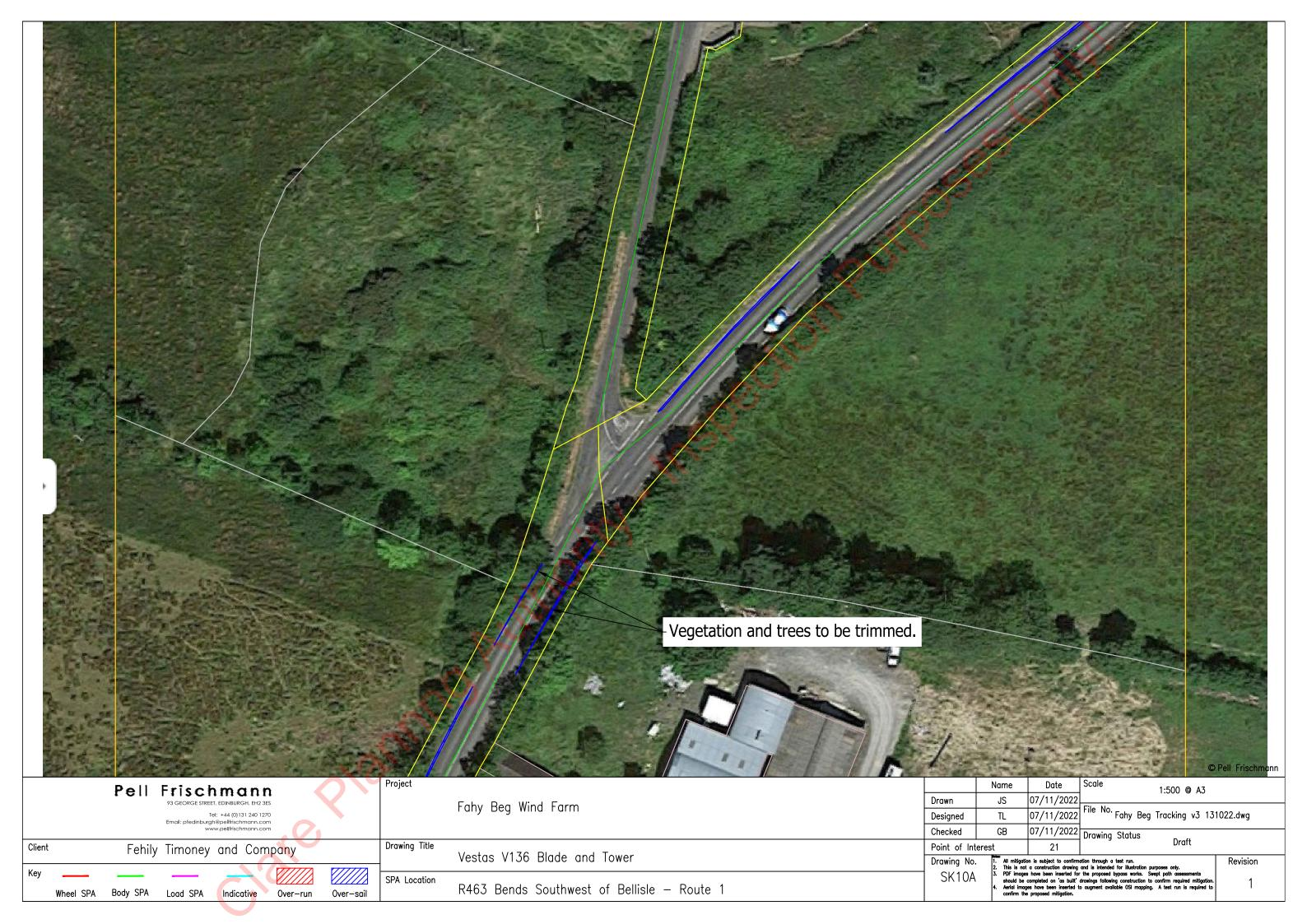




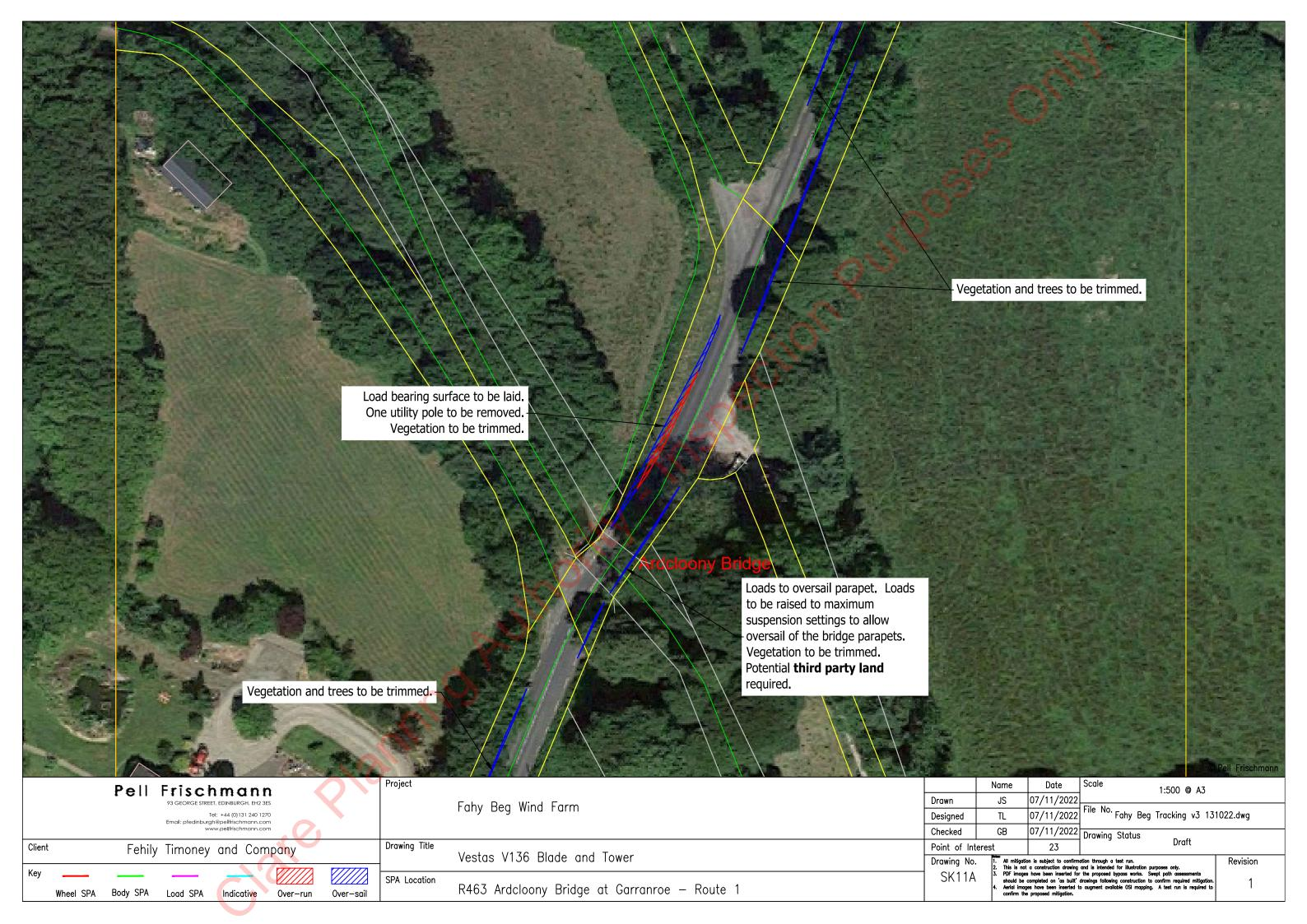




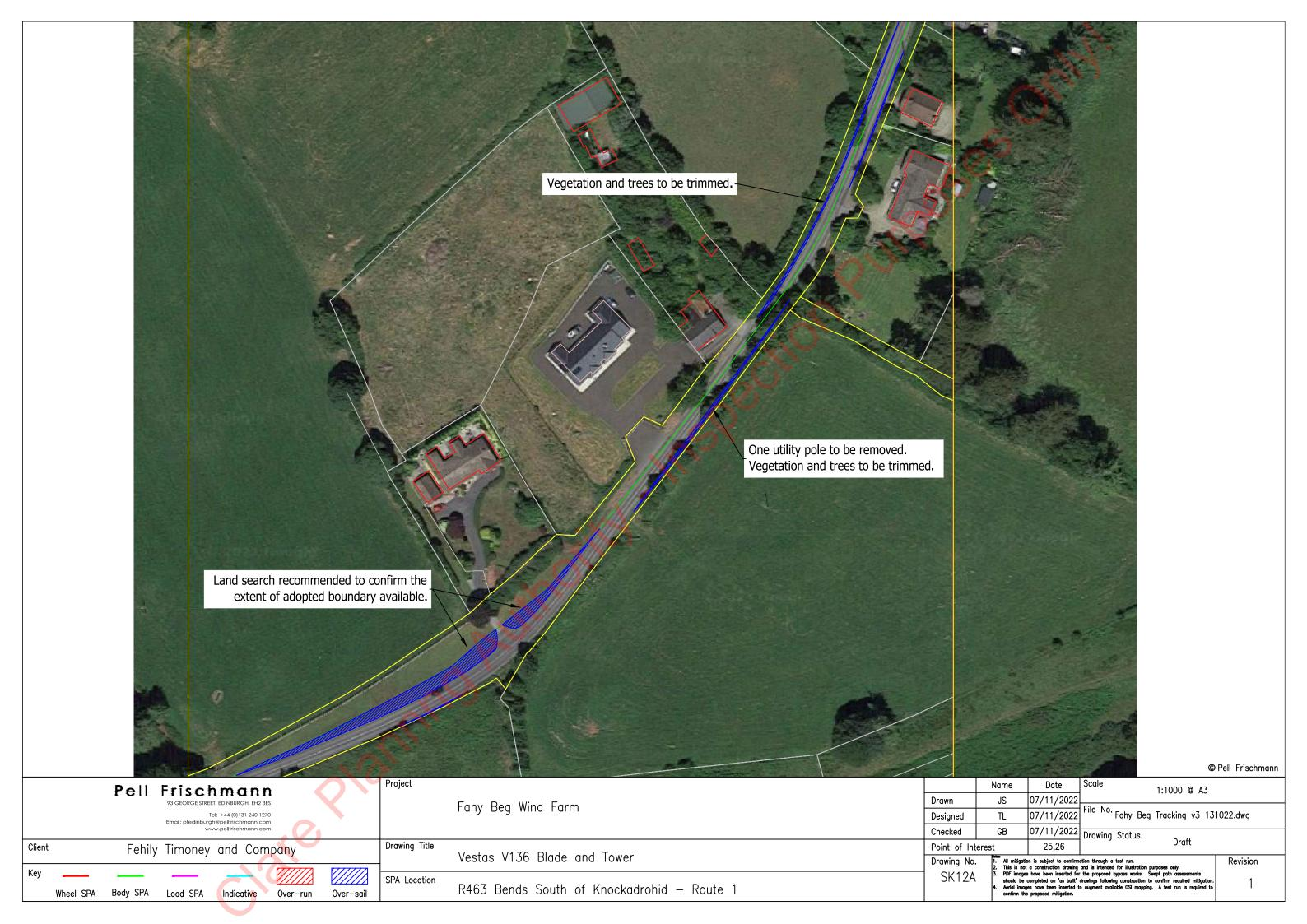




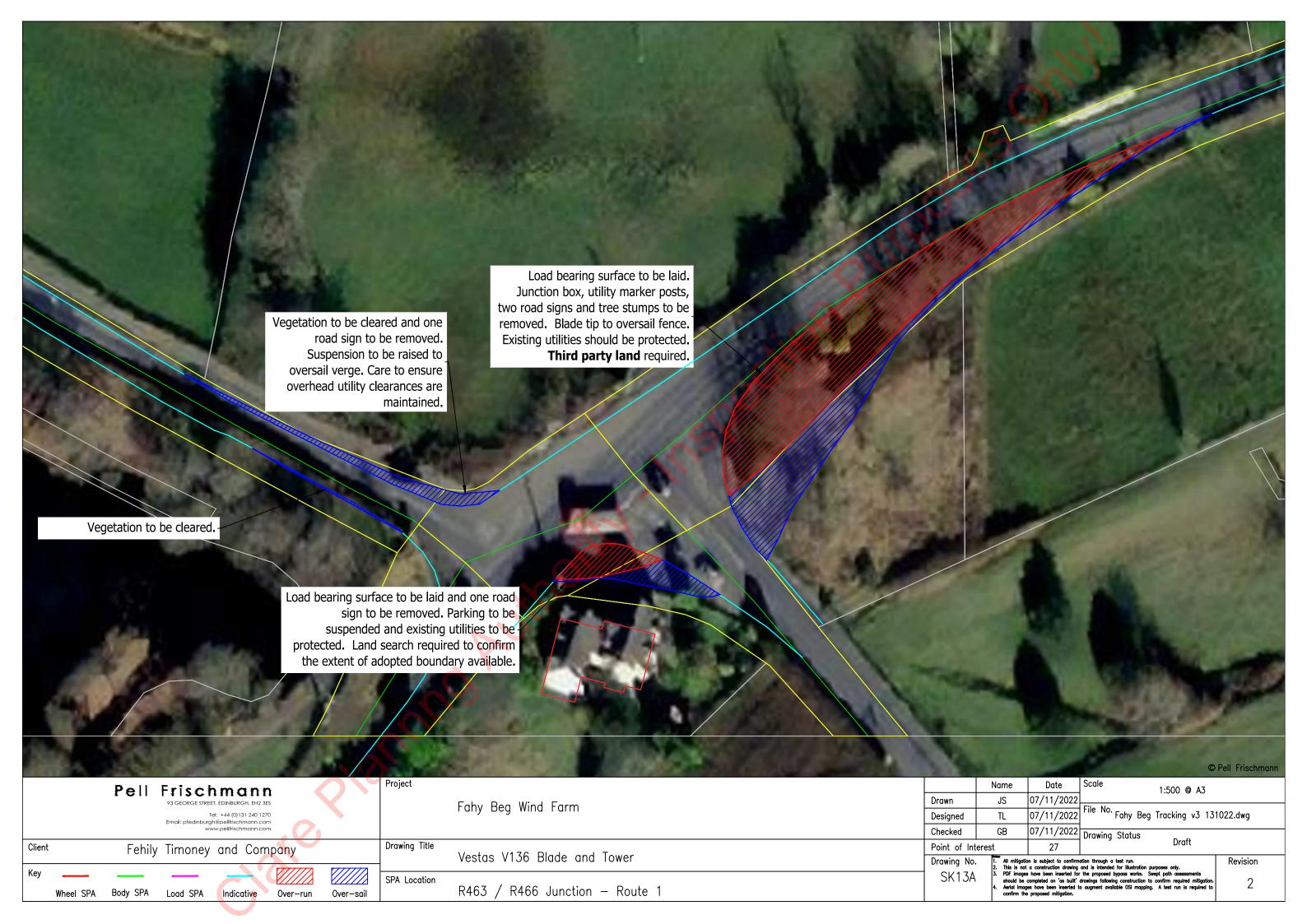











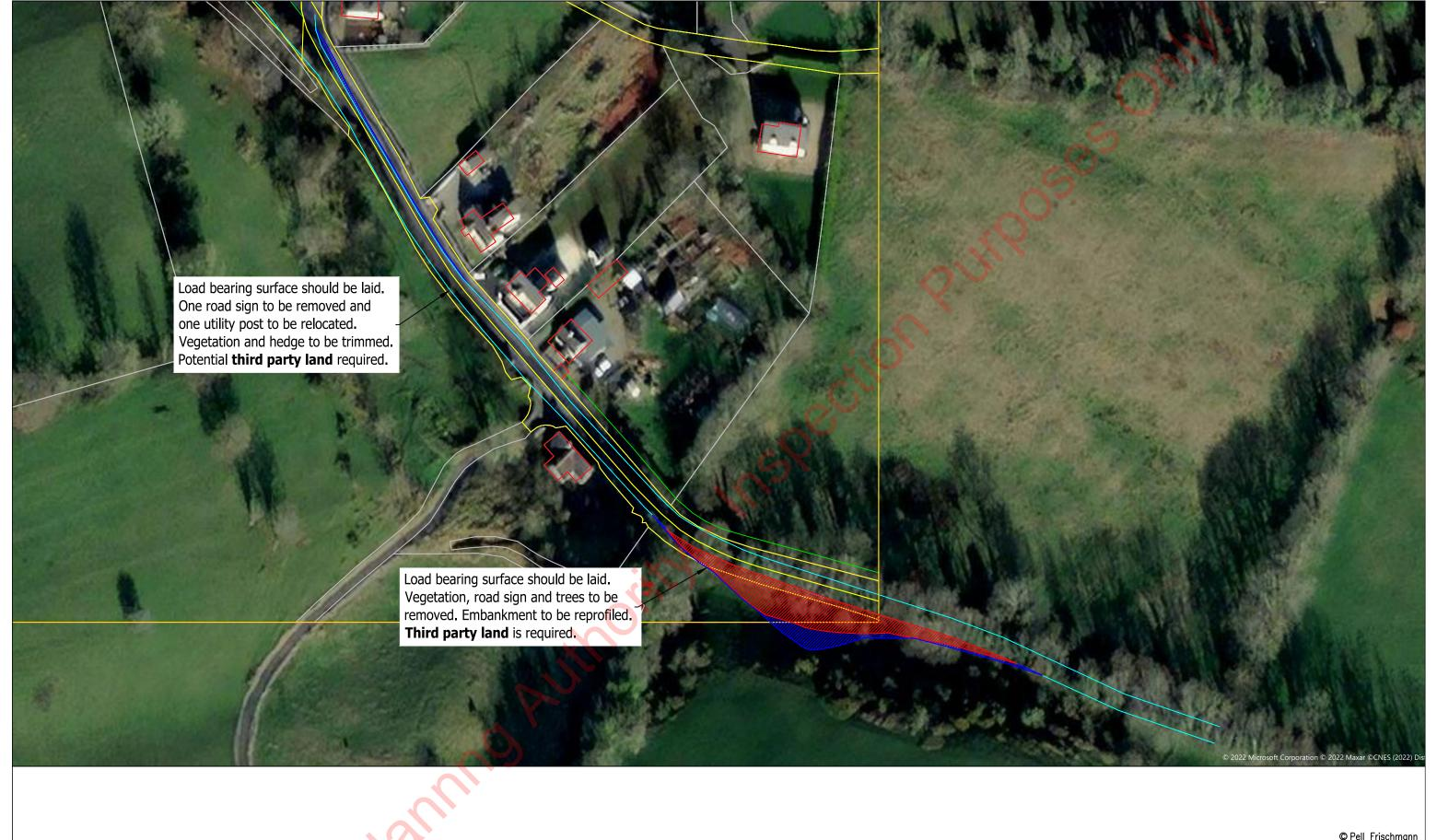






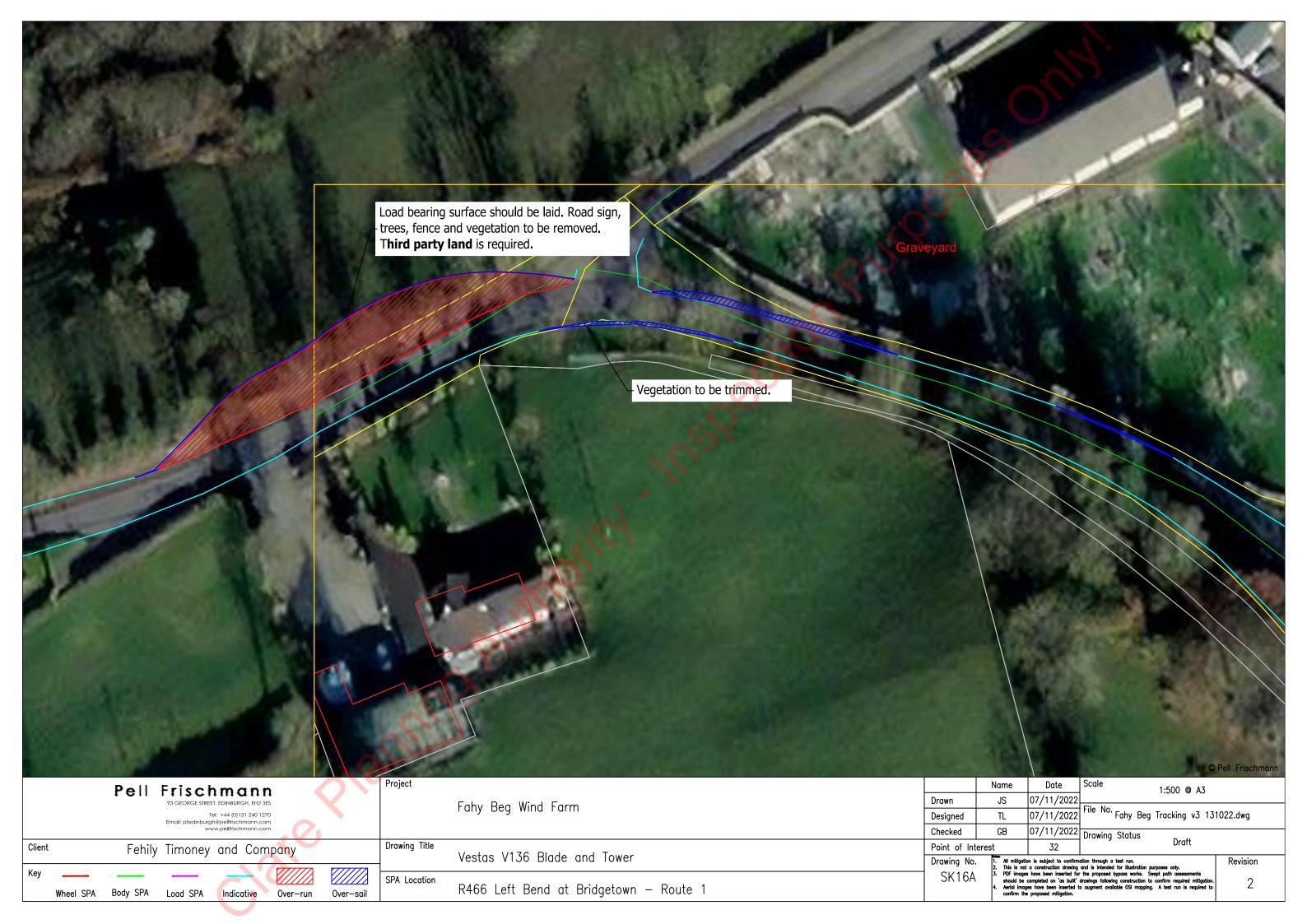




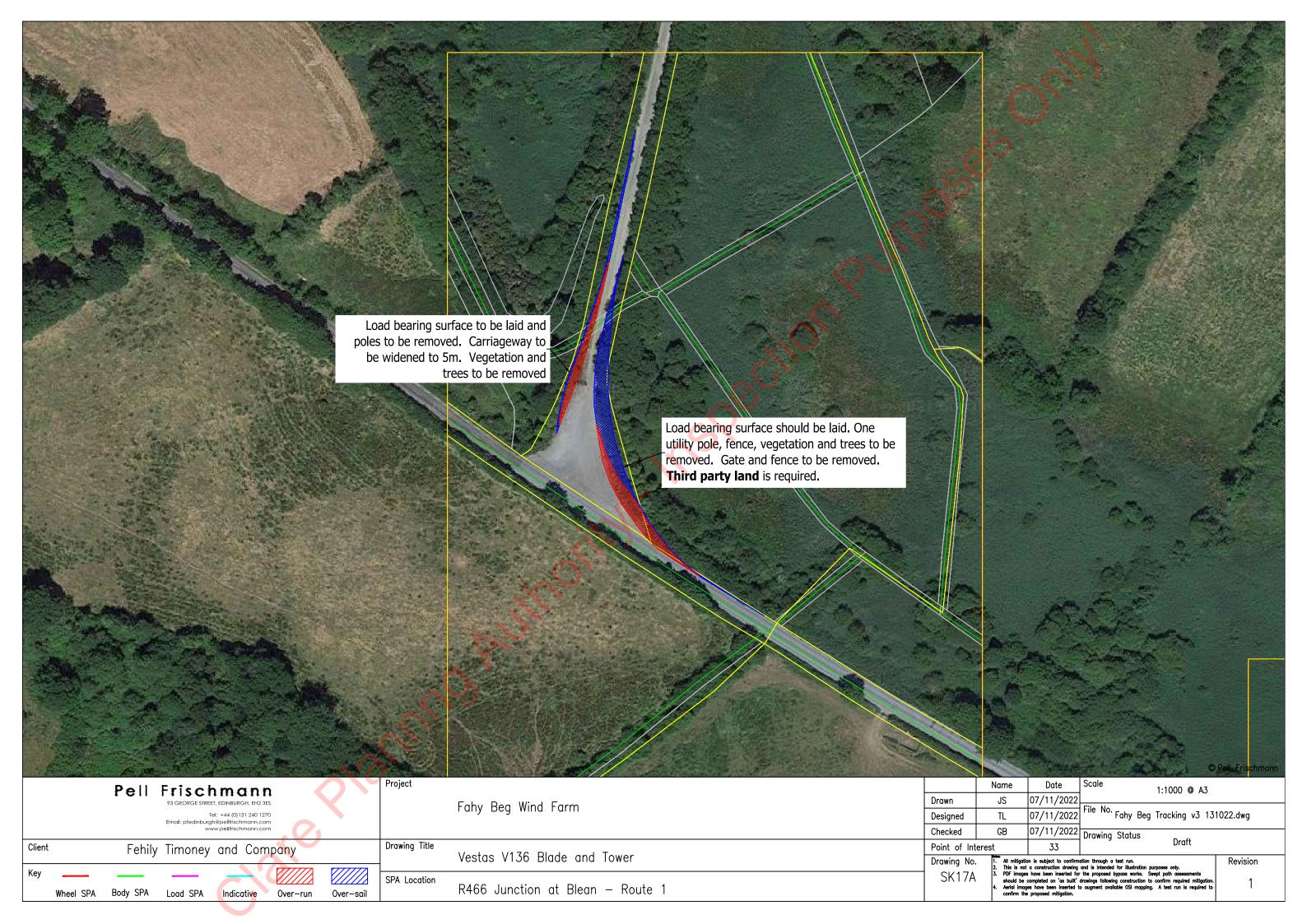


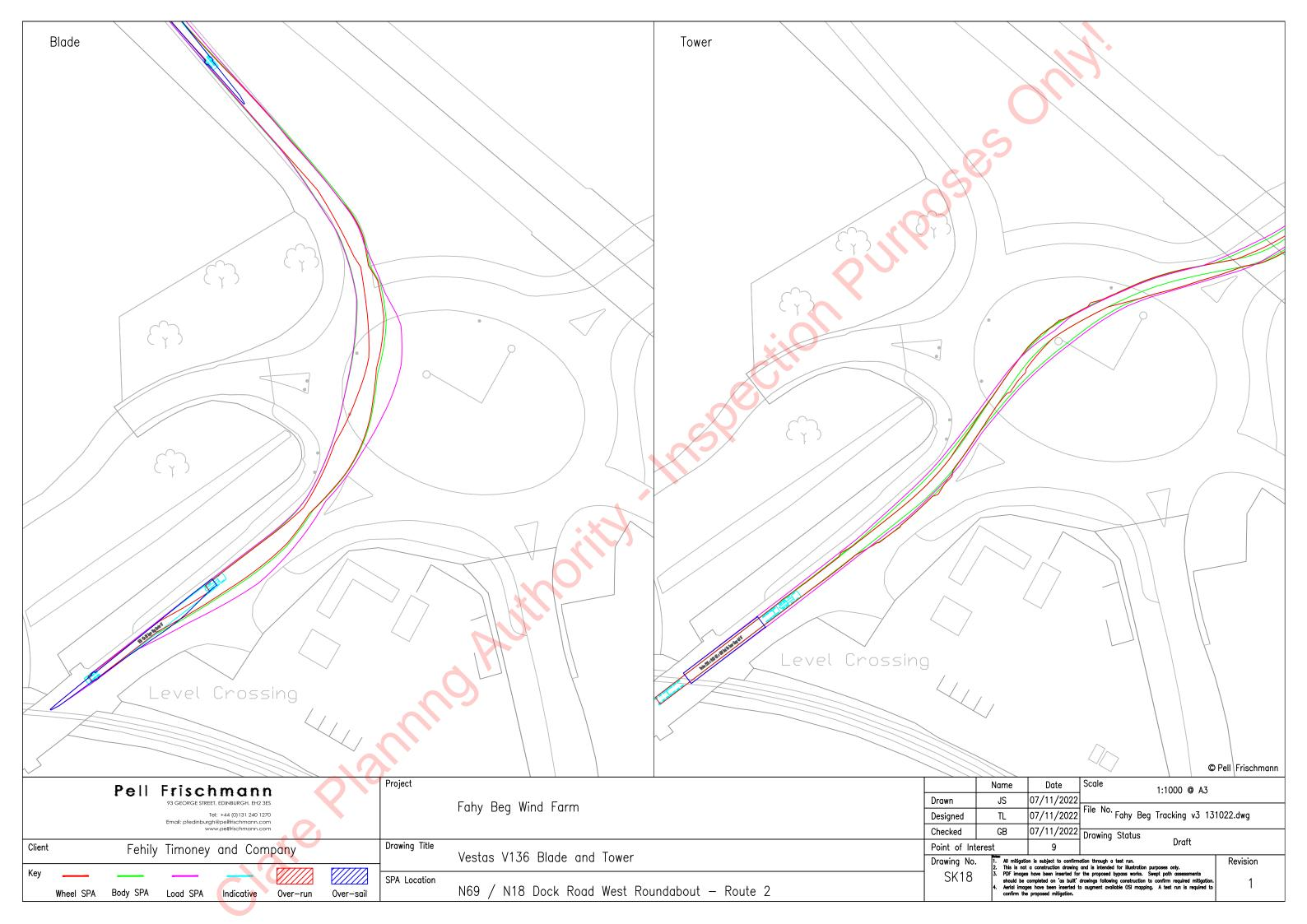
© Tell Triscillidin							
	Pell Frischmann	Project			Name	Date	Scale 1:1000 @ A3
	93 GEORGE STREET, EDINBURGH, EH2 3ES		Fahy Beg Wind Farm	Drawn	JS	07/11/2022	
	Tel: +44 (0)131 240 1270 Email: pfedinburah@pellfrischmann.com		Tany beg wind raini	Designed	TL	07/11/2022	File No. Fahy Beg Tracking v3 131022.dwg
	www.pellfrischmann.com			Checked	GB	07/11/2022	Drawing Status
Client	Fehily Timoney and Company	Drawing Title	V	Point of Ir	nterest	31	Draft
	, ,		Vestas V136 Blade and Tower	Drawing No	1. All mitiga 2. This is no		nation through a test run.  and is intended for illustration purposes only.
Key	<del></del>	SPA Location		SK15/	→ should be	completed on 'as built'	or the proposed bypass works. Swept path assessments drawings following construction to confirm required mitigation.
	Wheel SPA Body SPA Load SPA Indicative Over-run Over-sail		R466 Bends Southeast of Bridgetown — Route 1			iges have been inserted t he proposed mitigation.	to augment available OSI mapping. A test run is required to

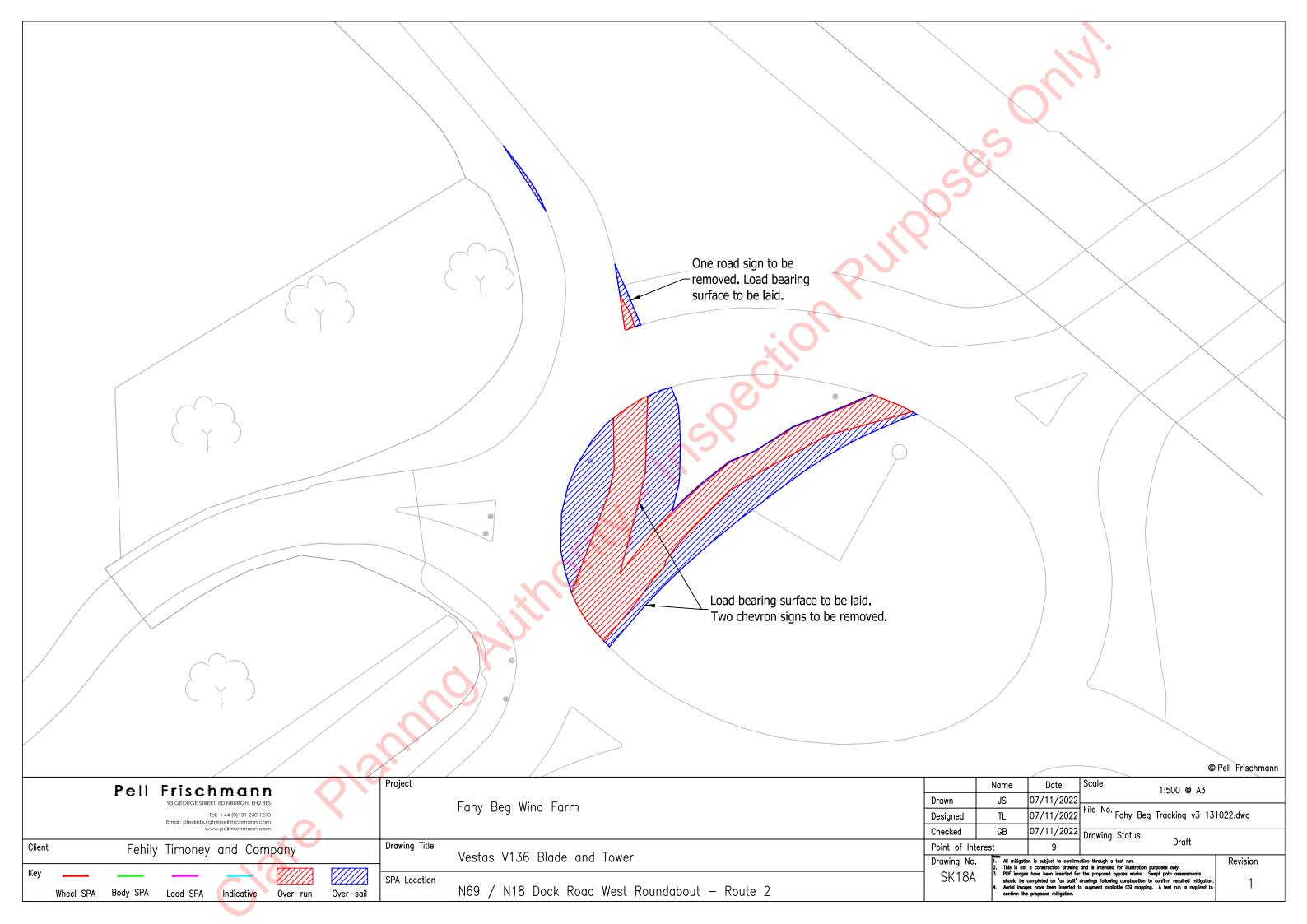


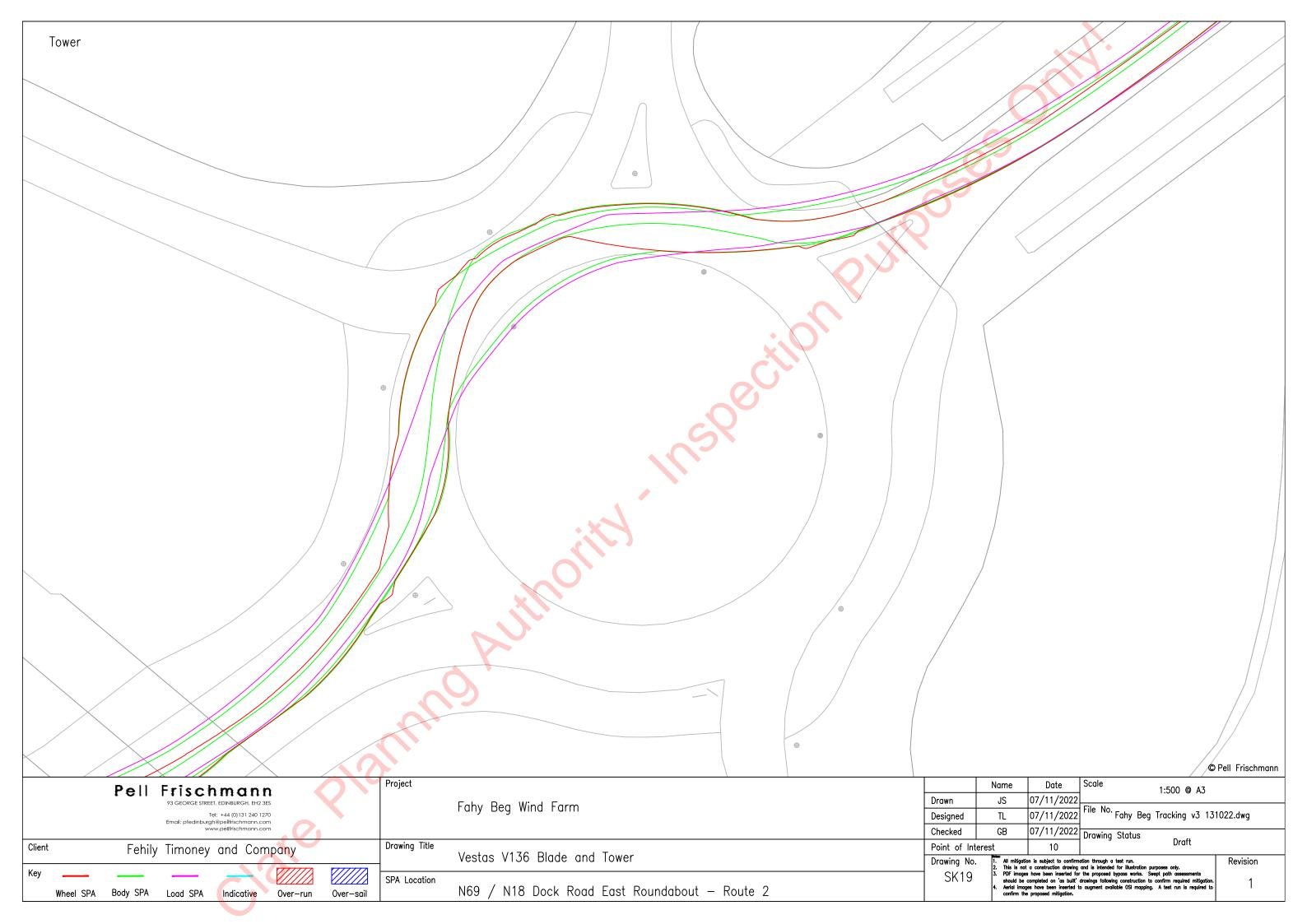


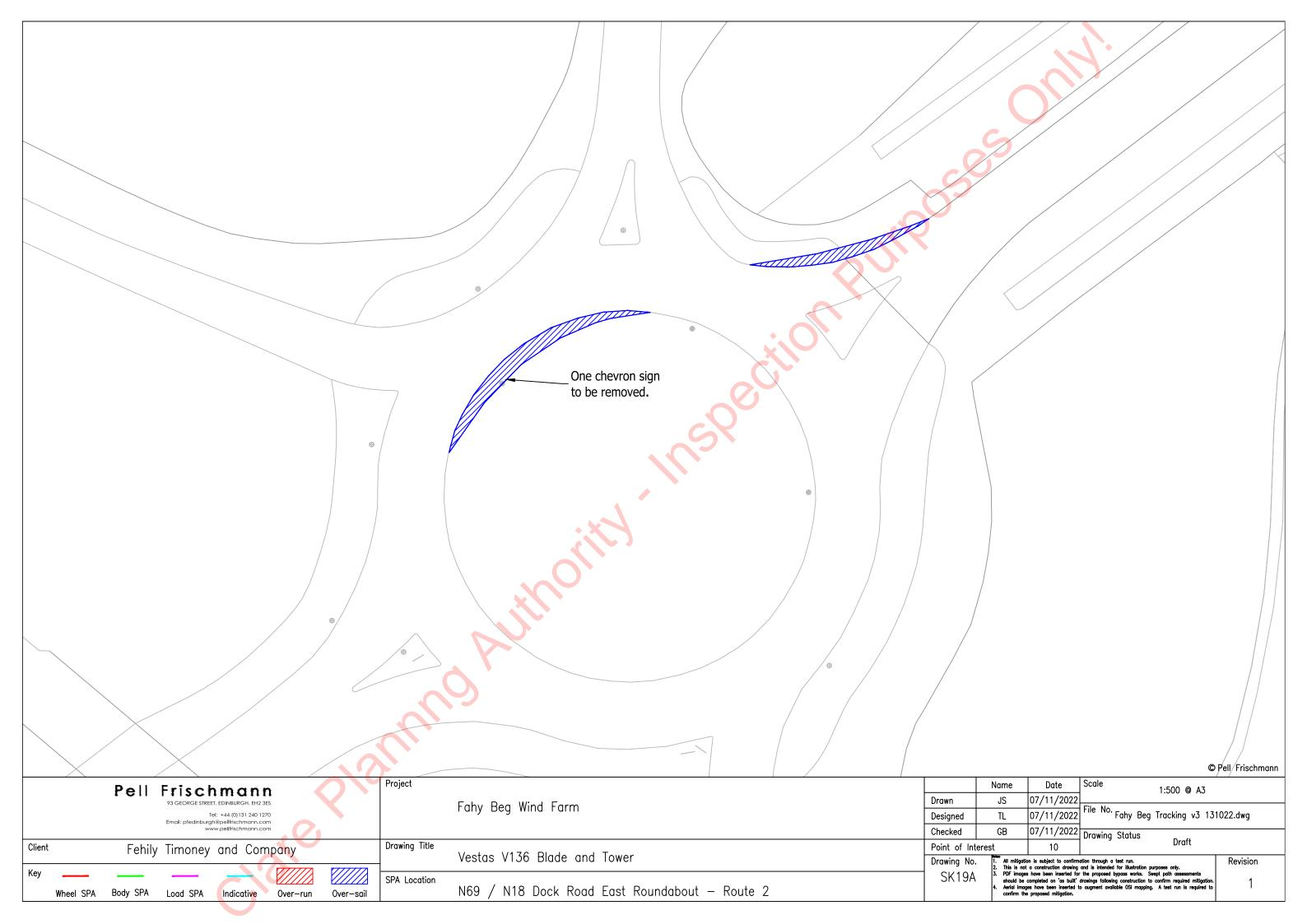


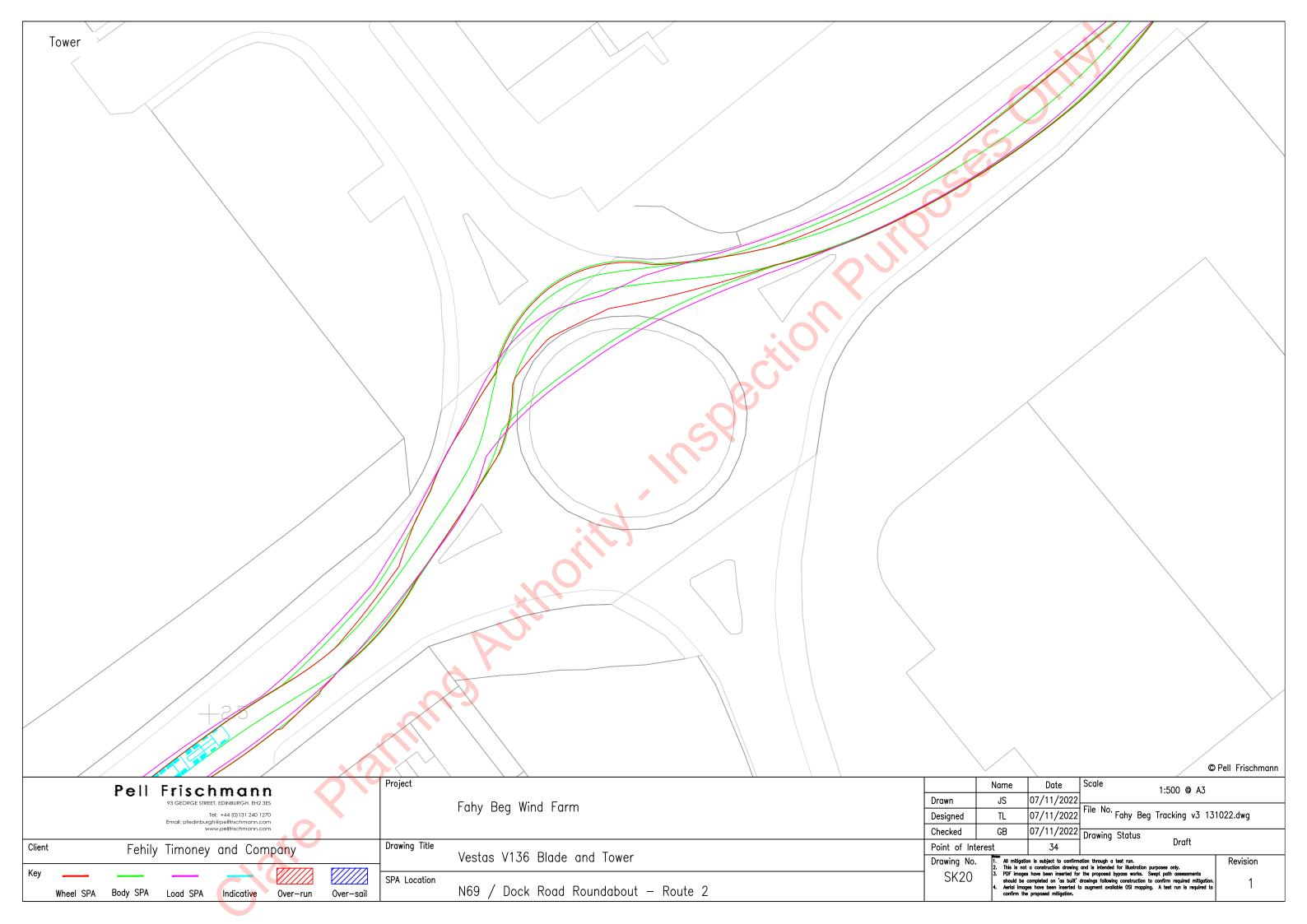


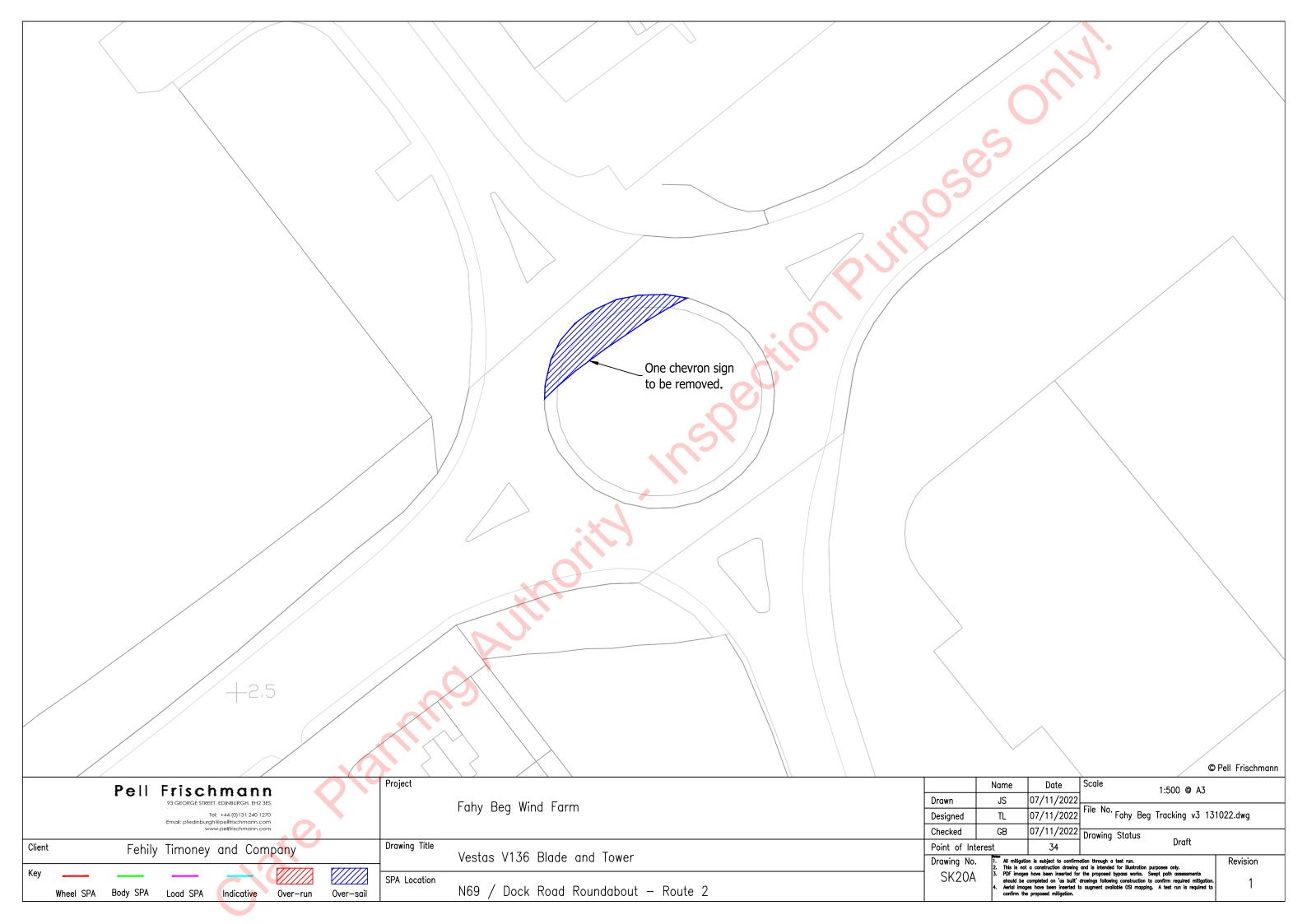


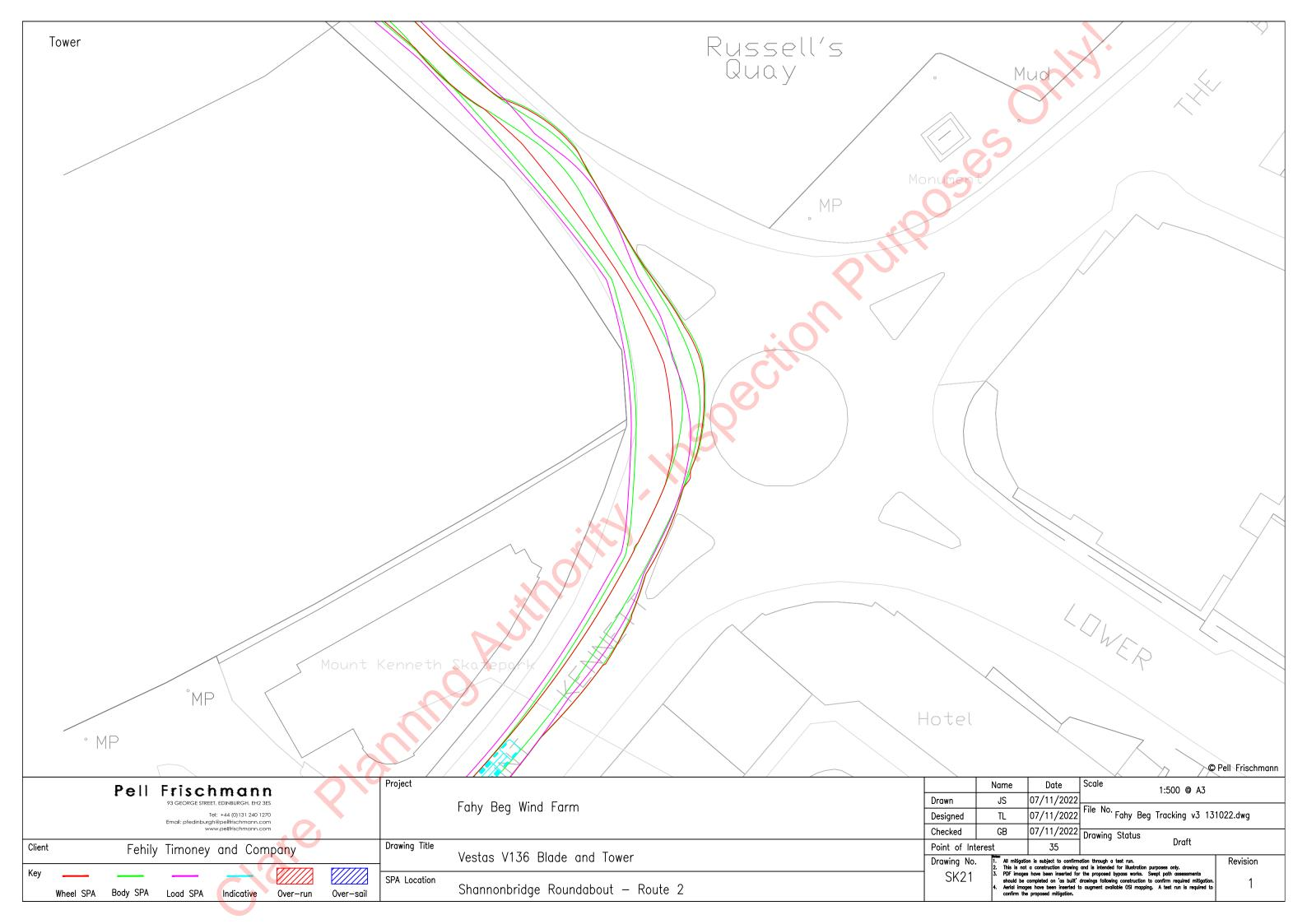


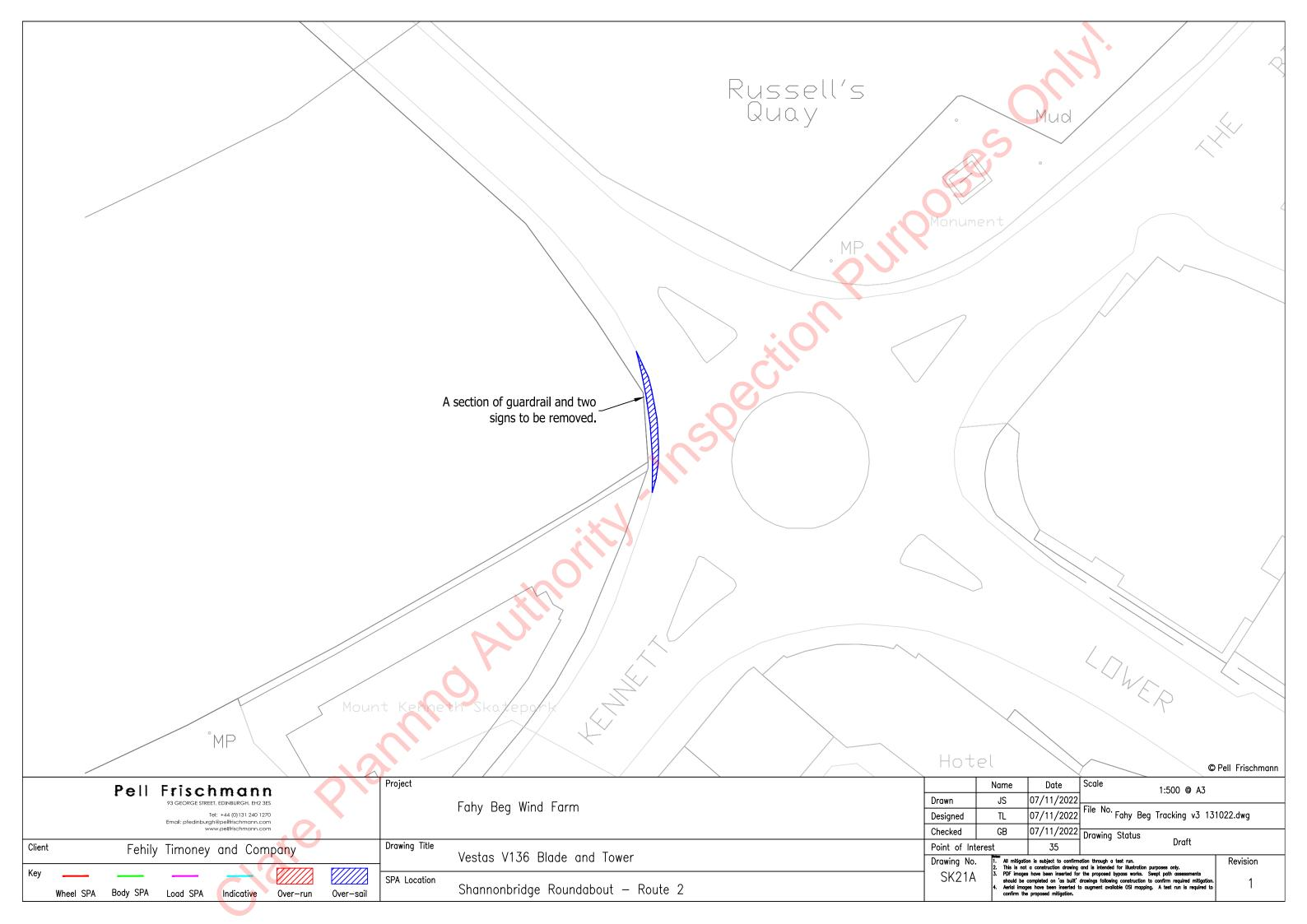


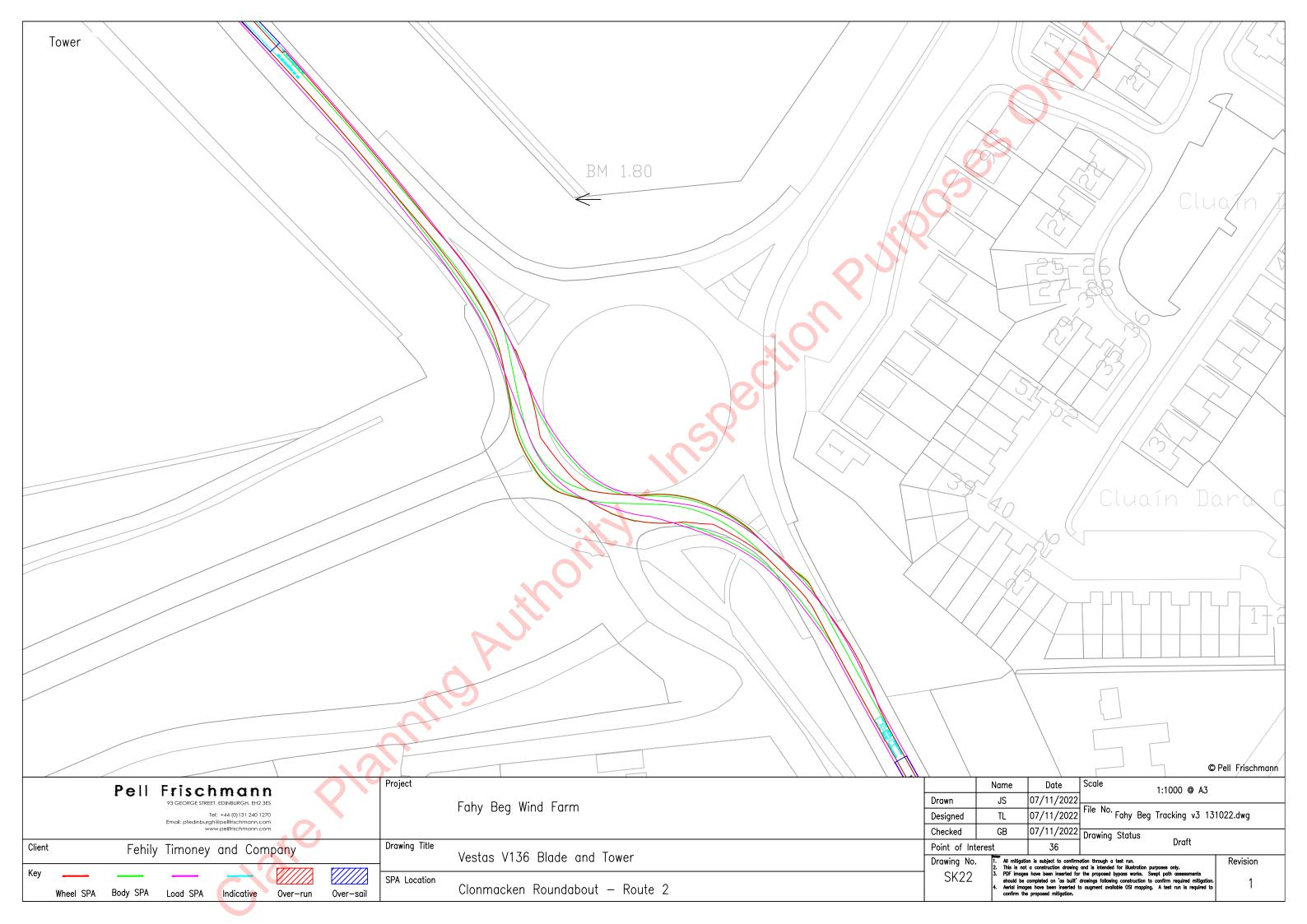


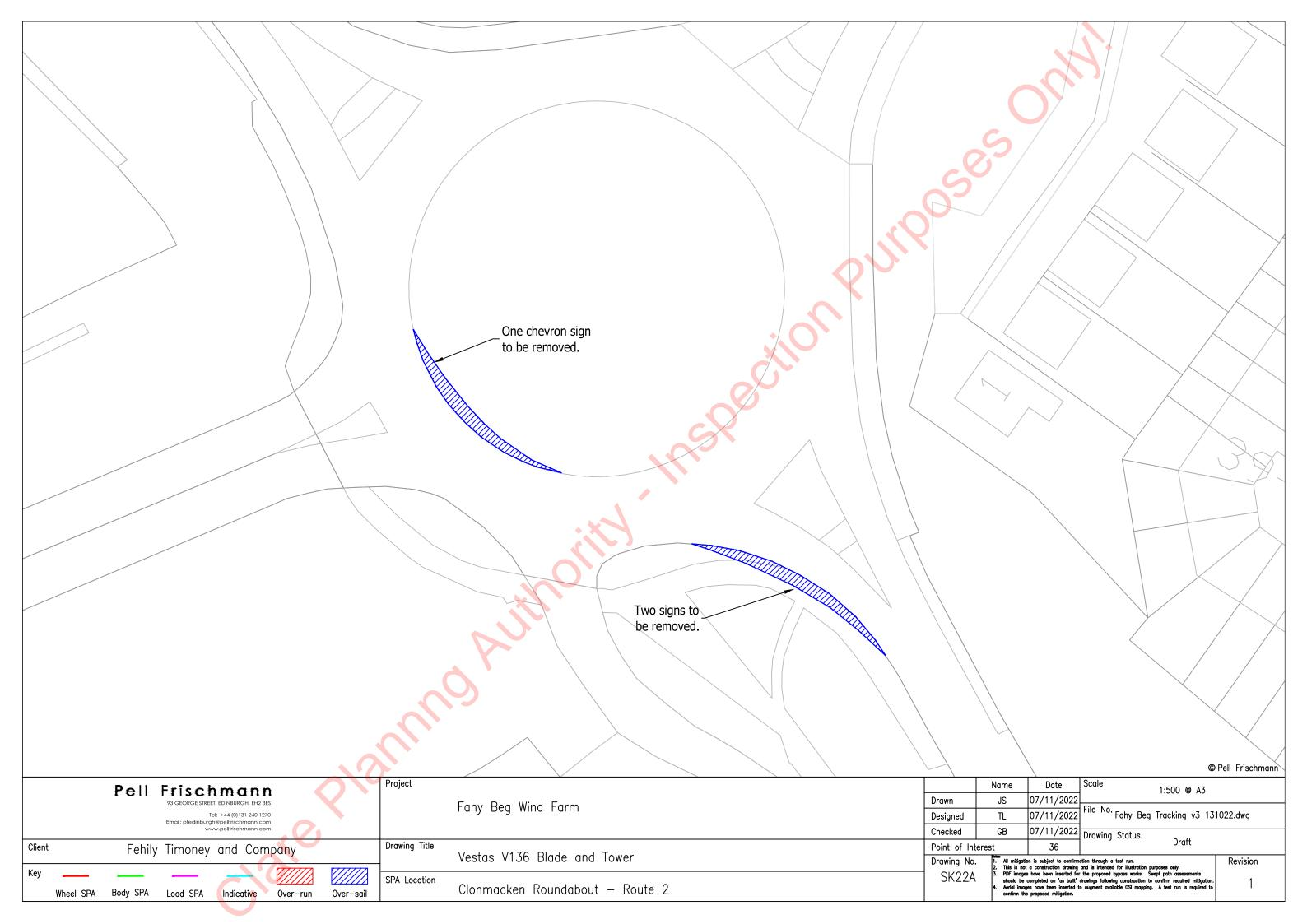


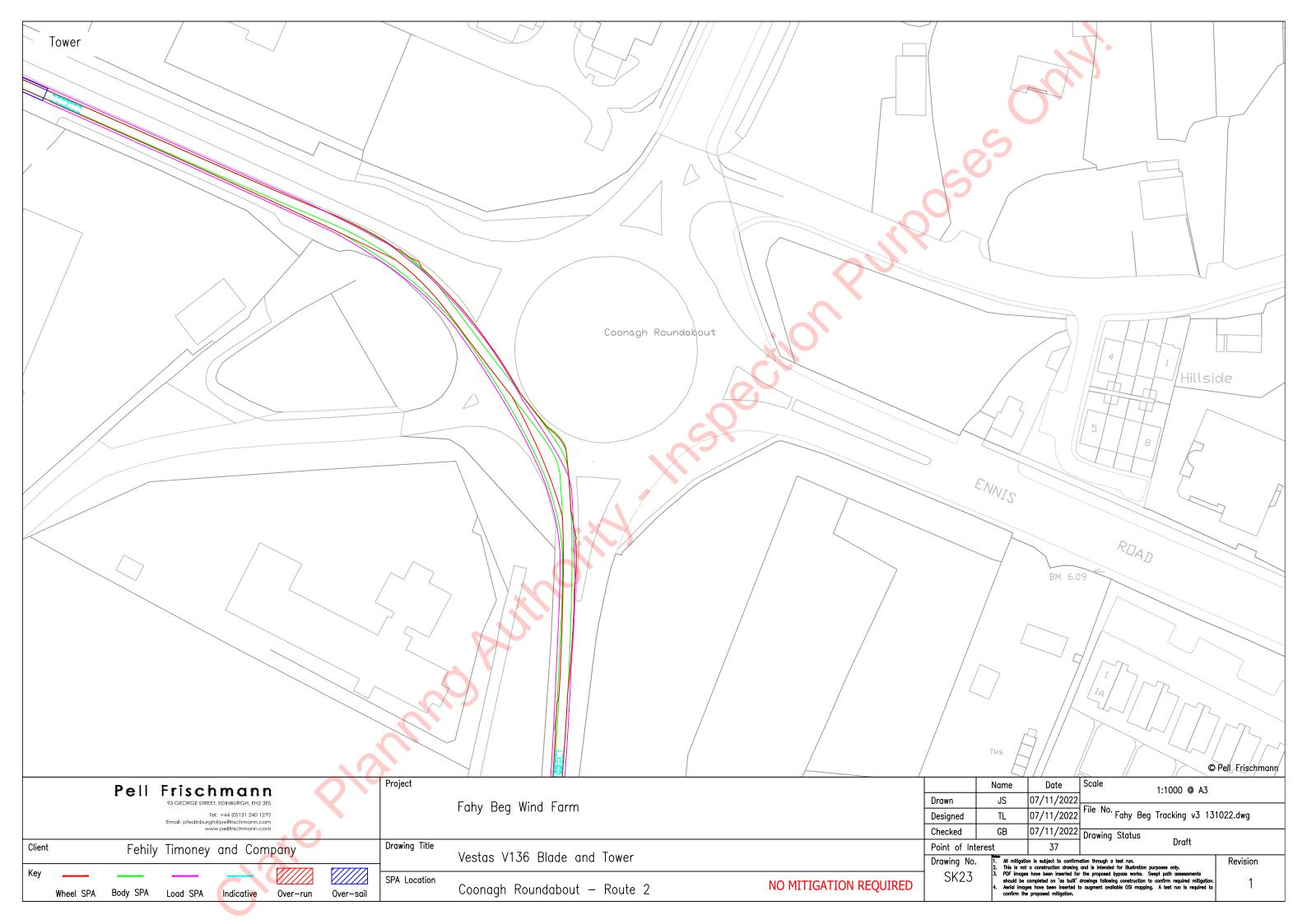


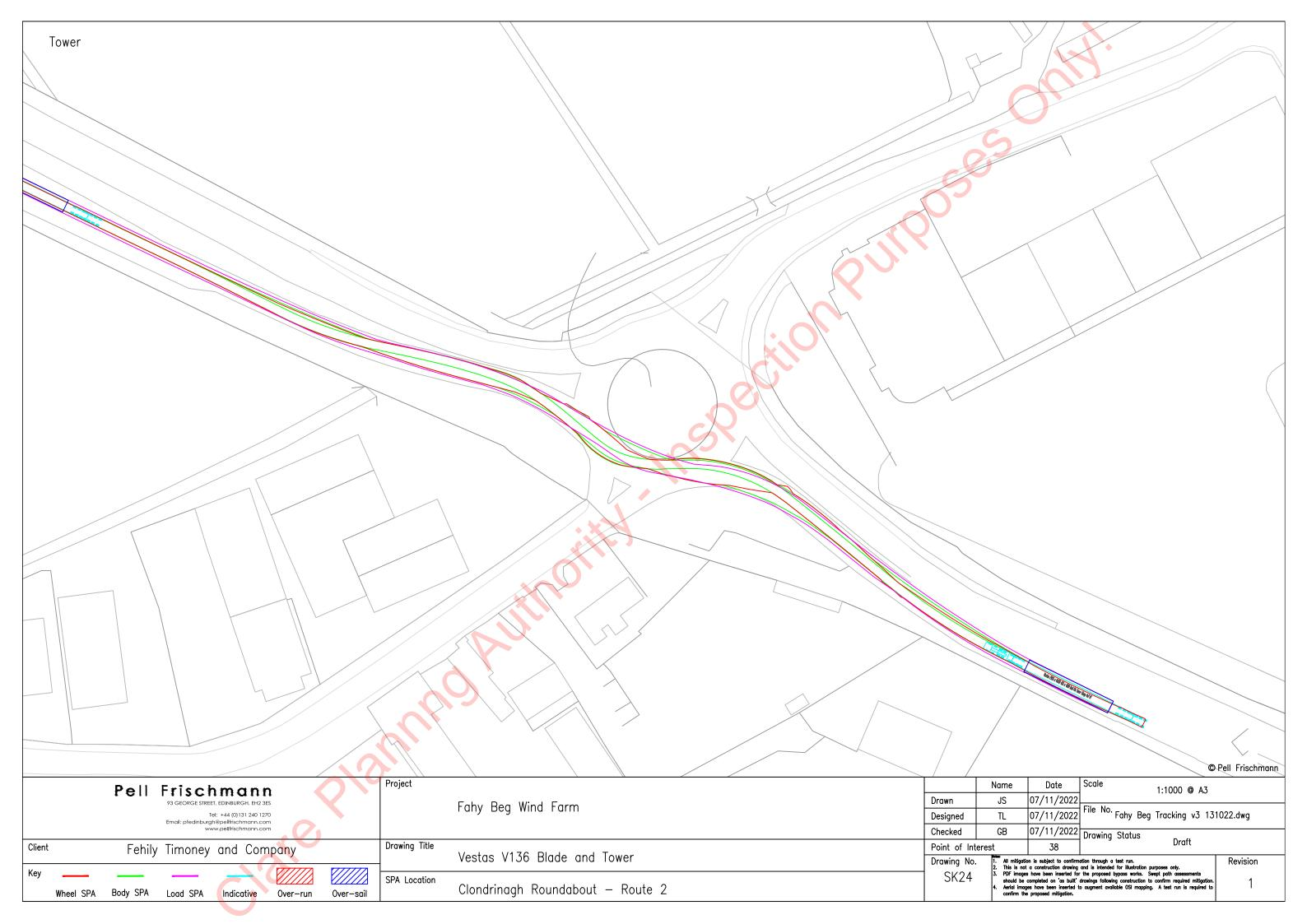


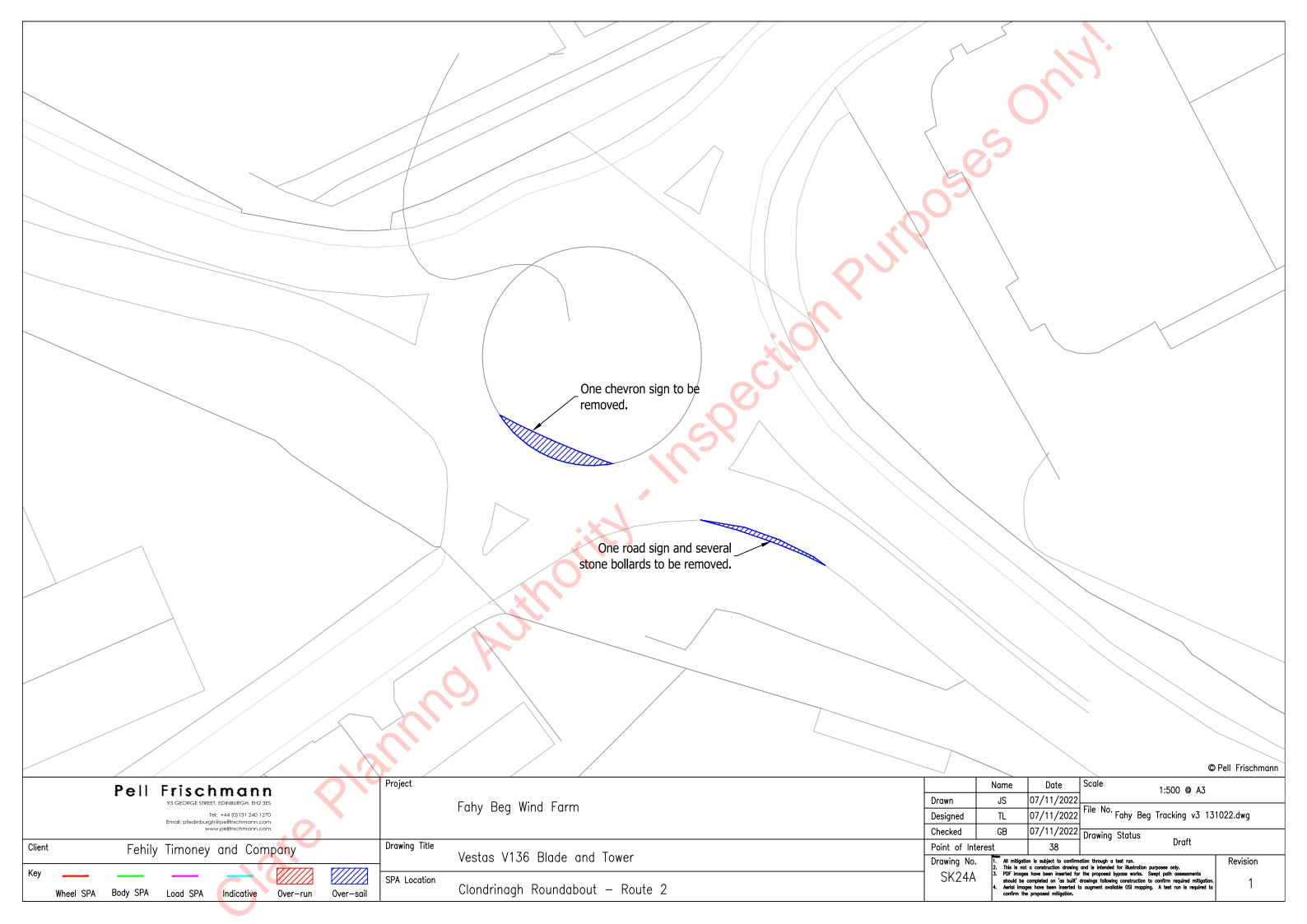


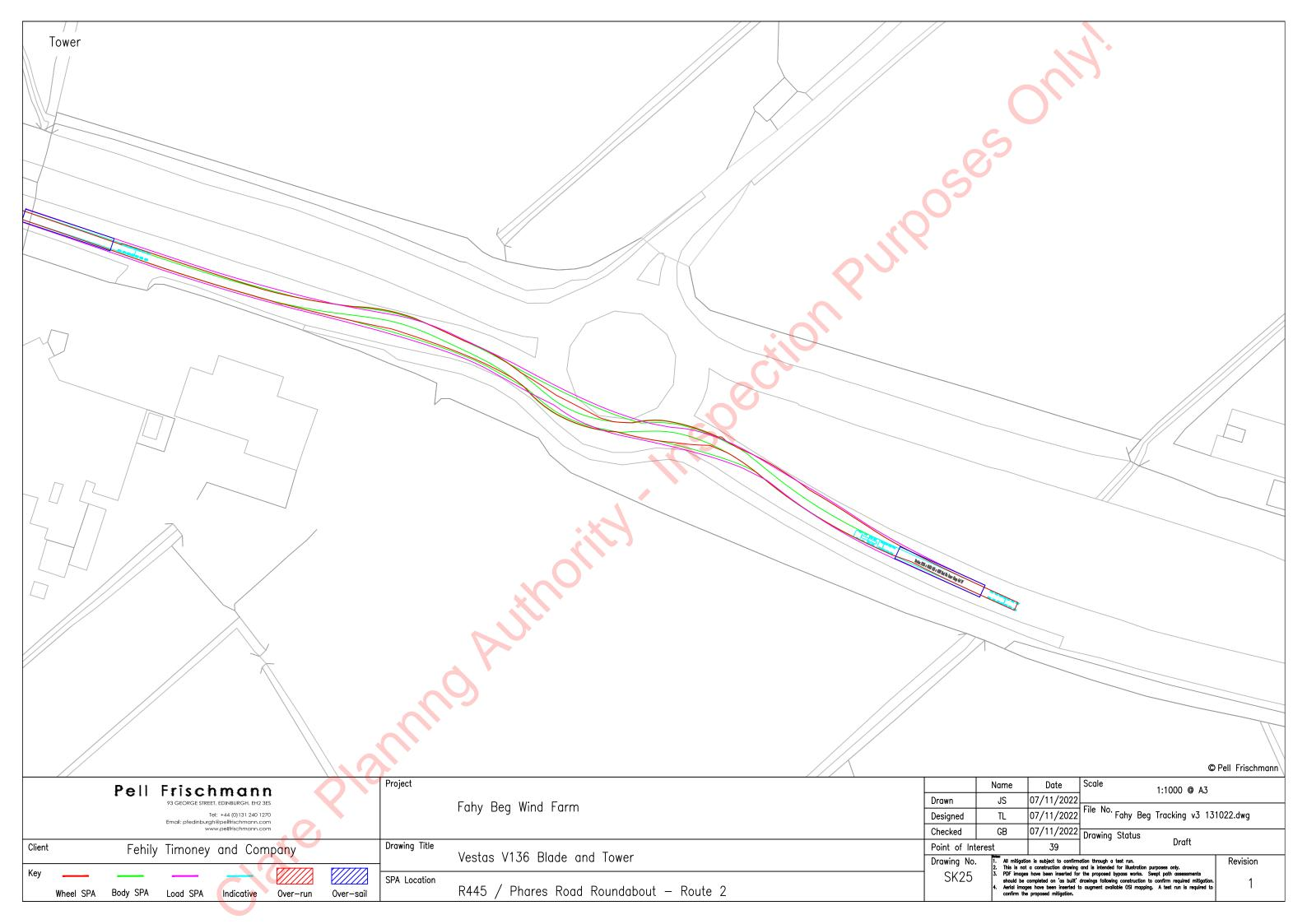


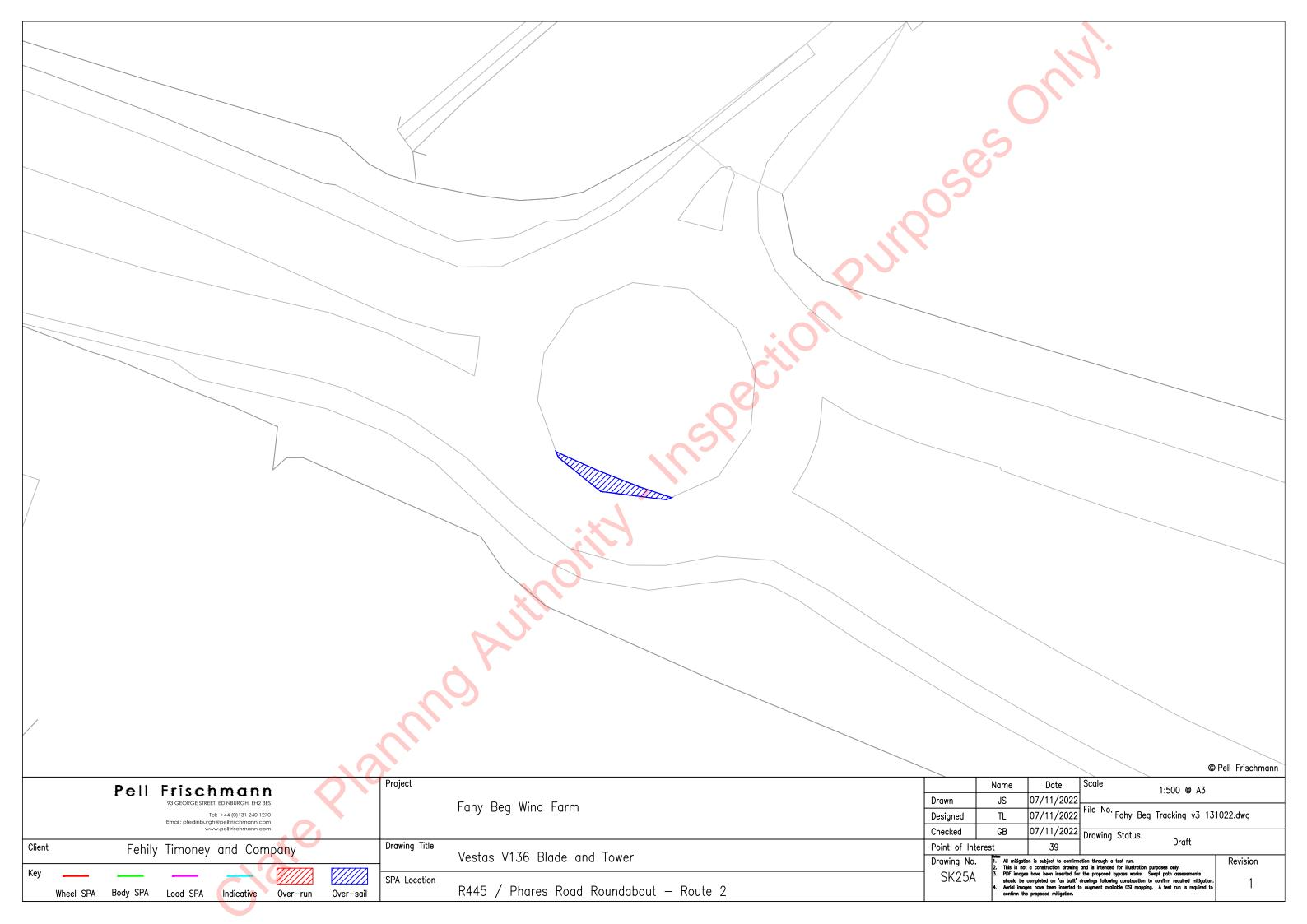


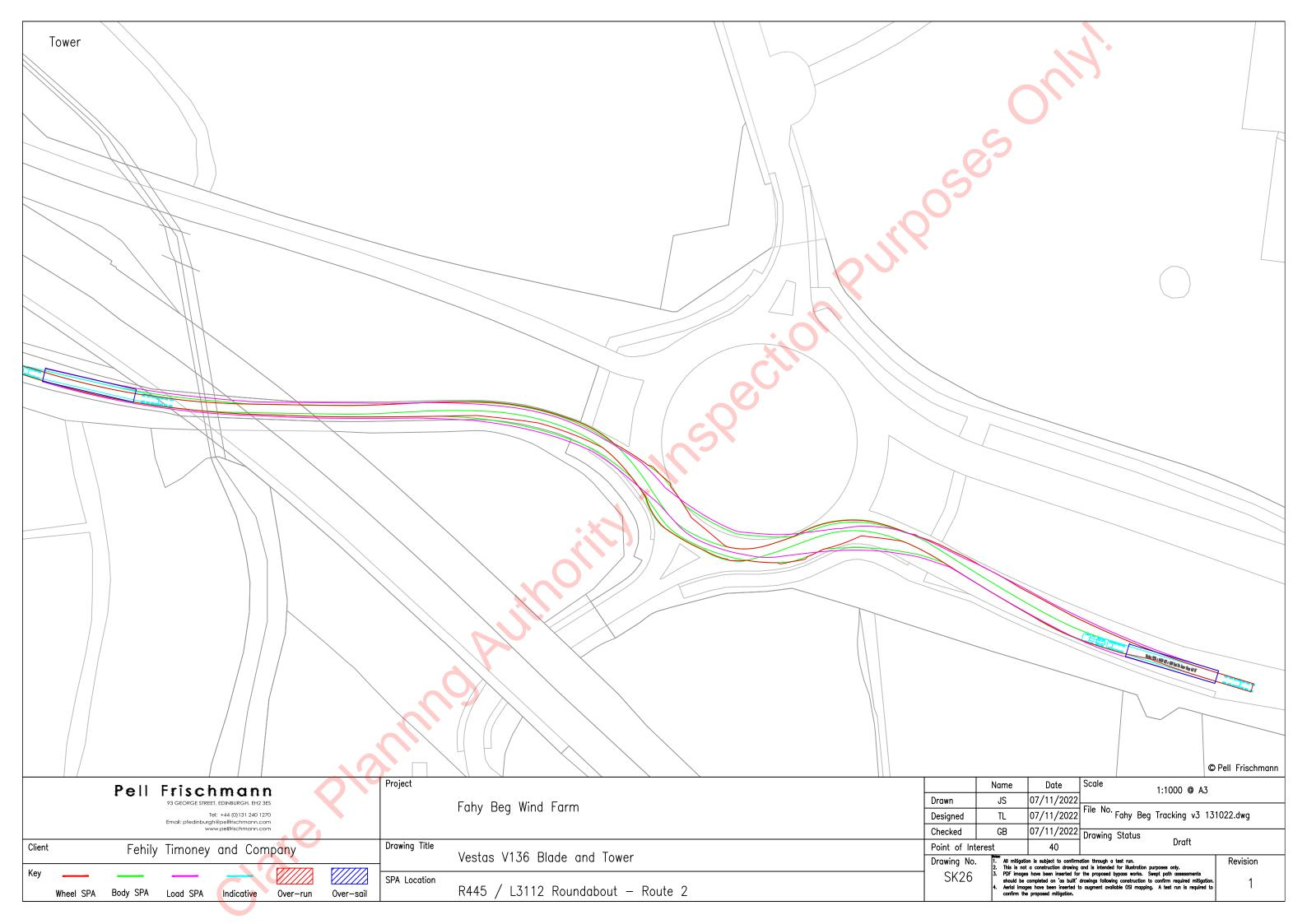


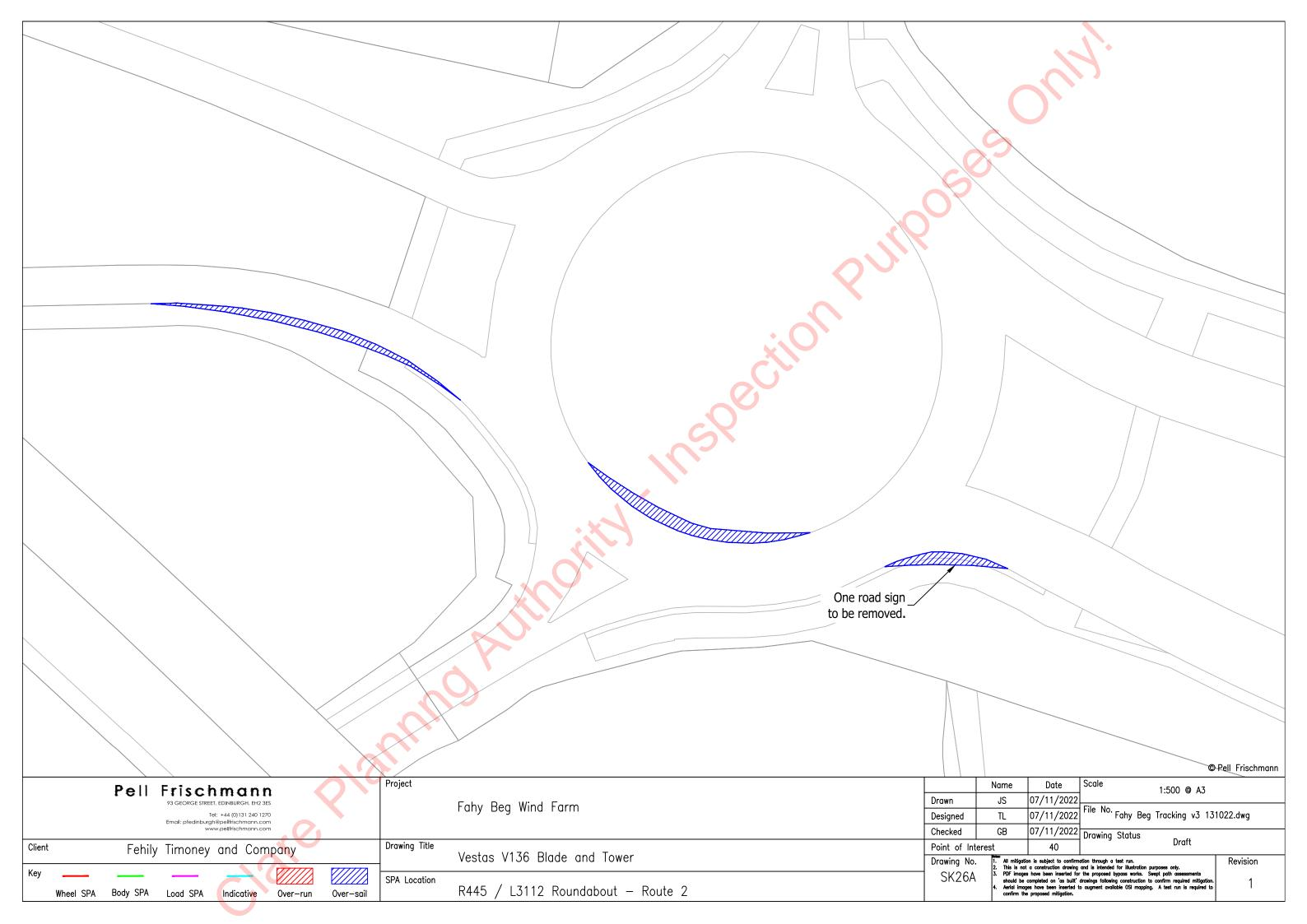


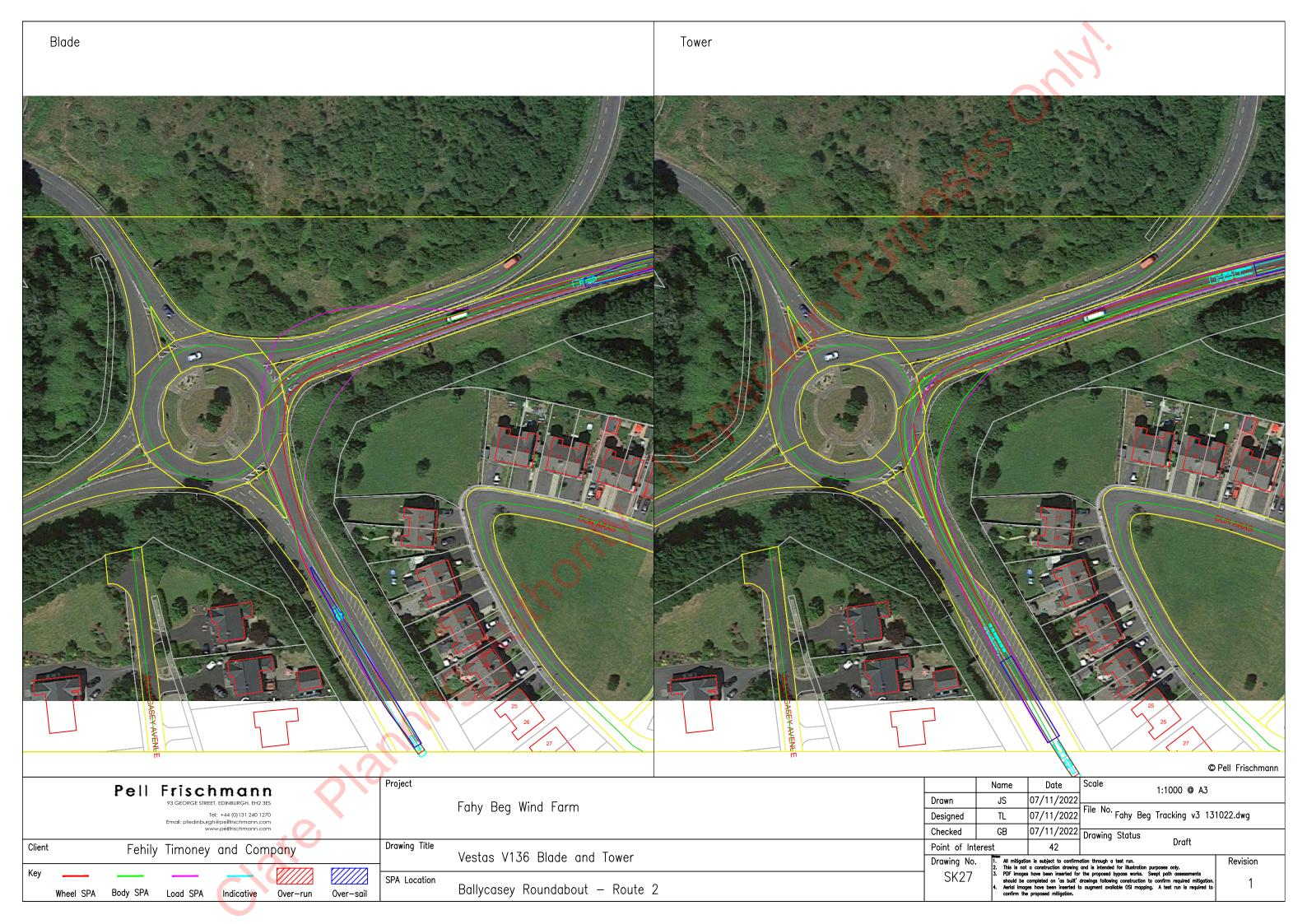


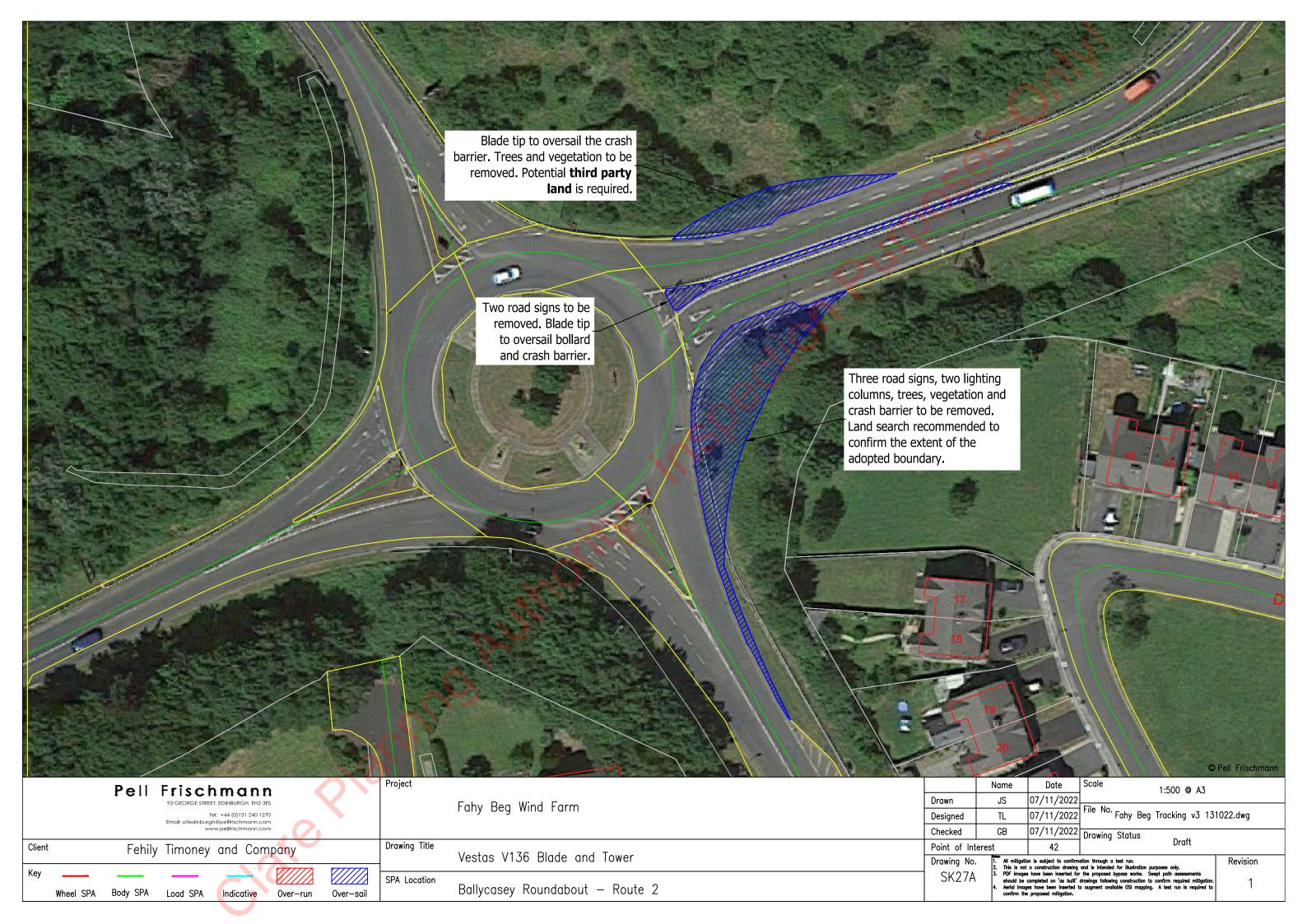





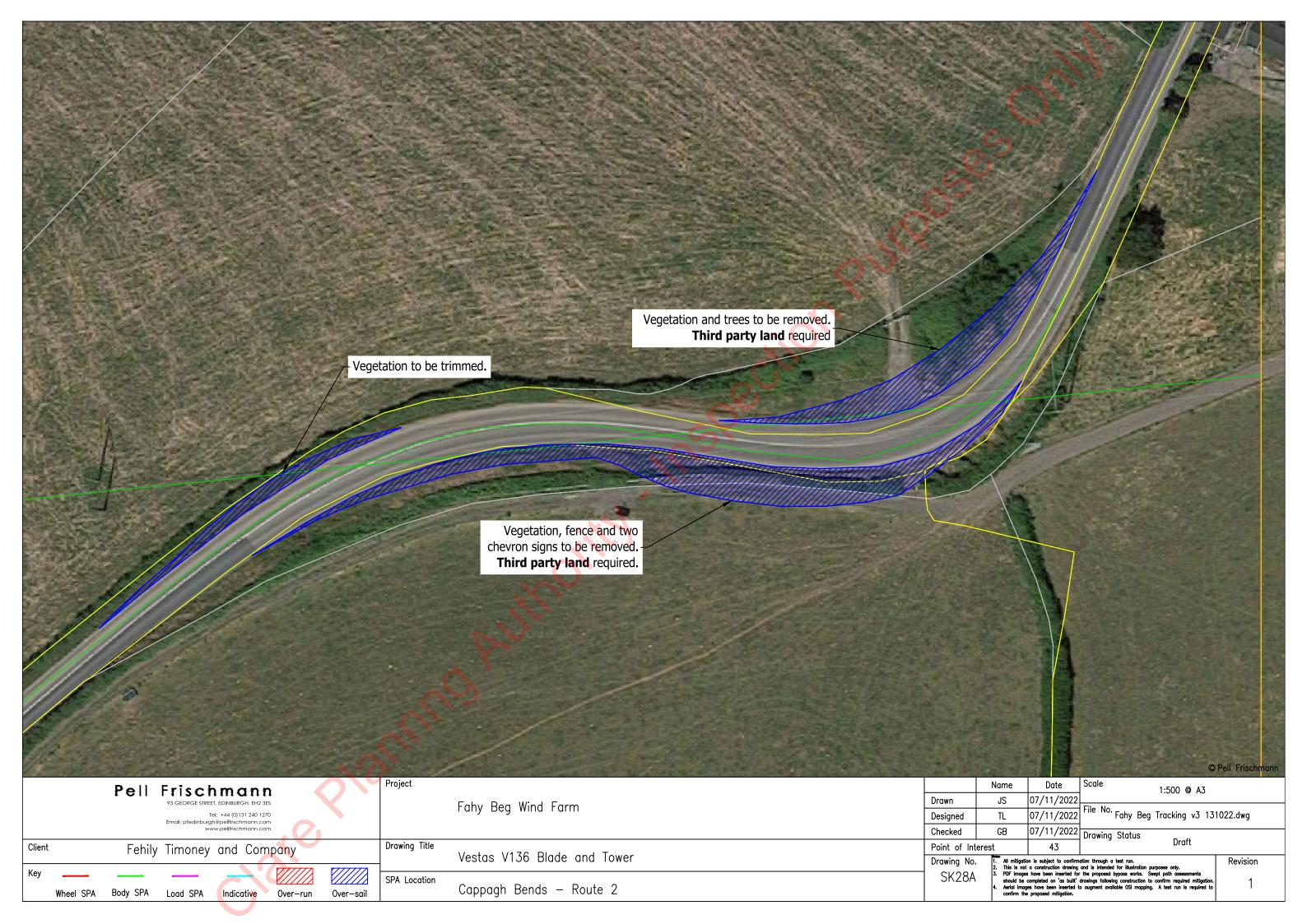


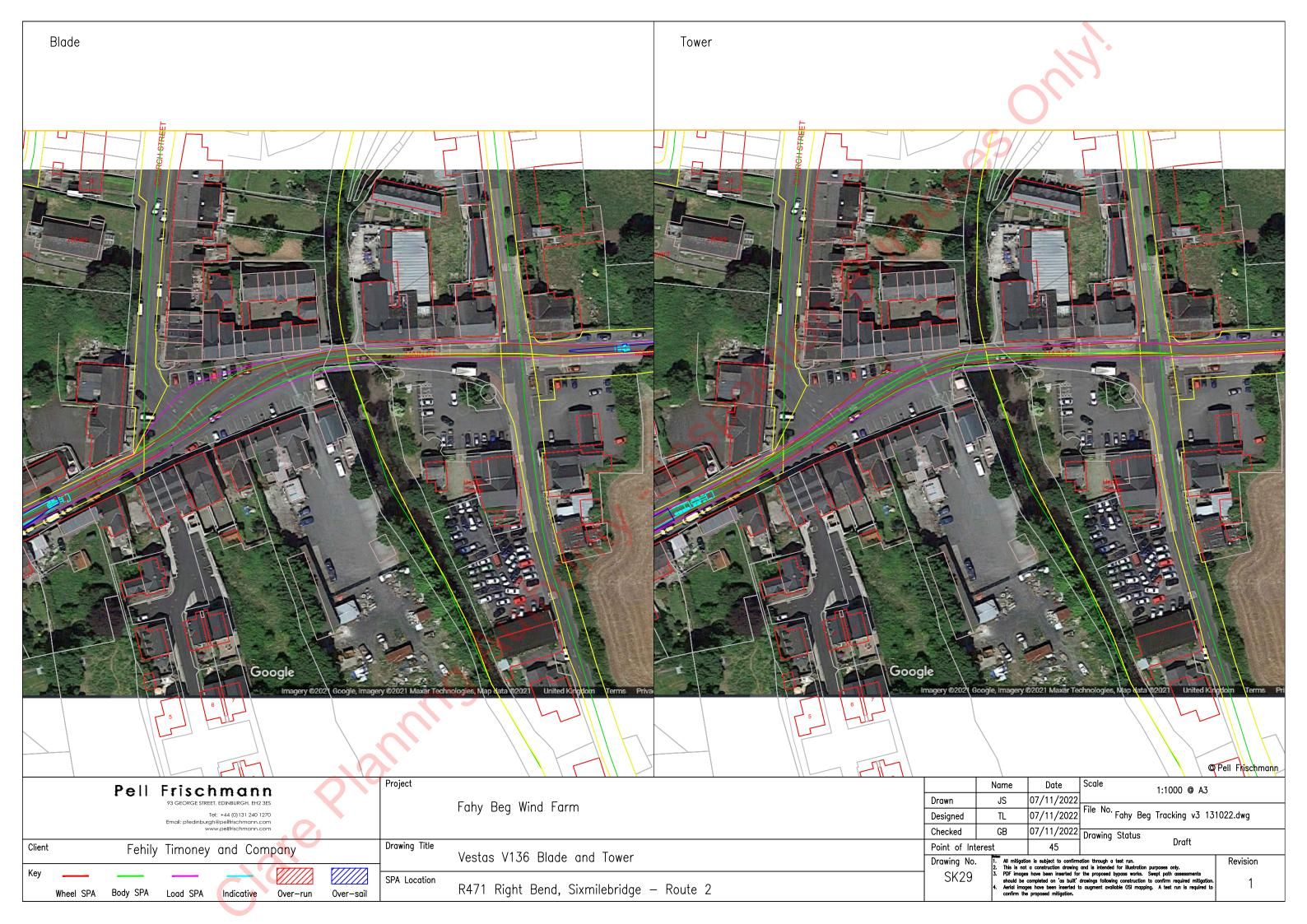


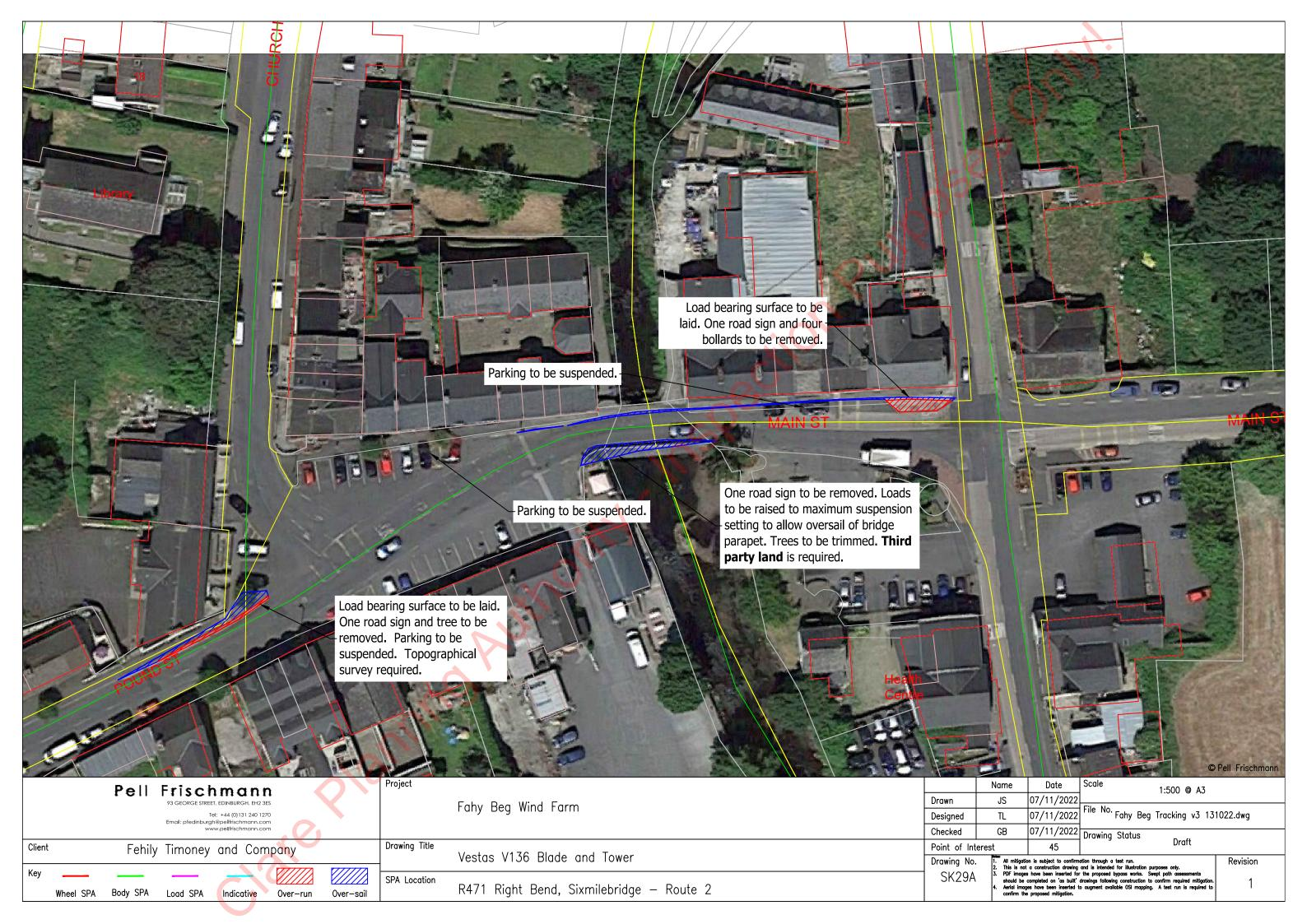


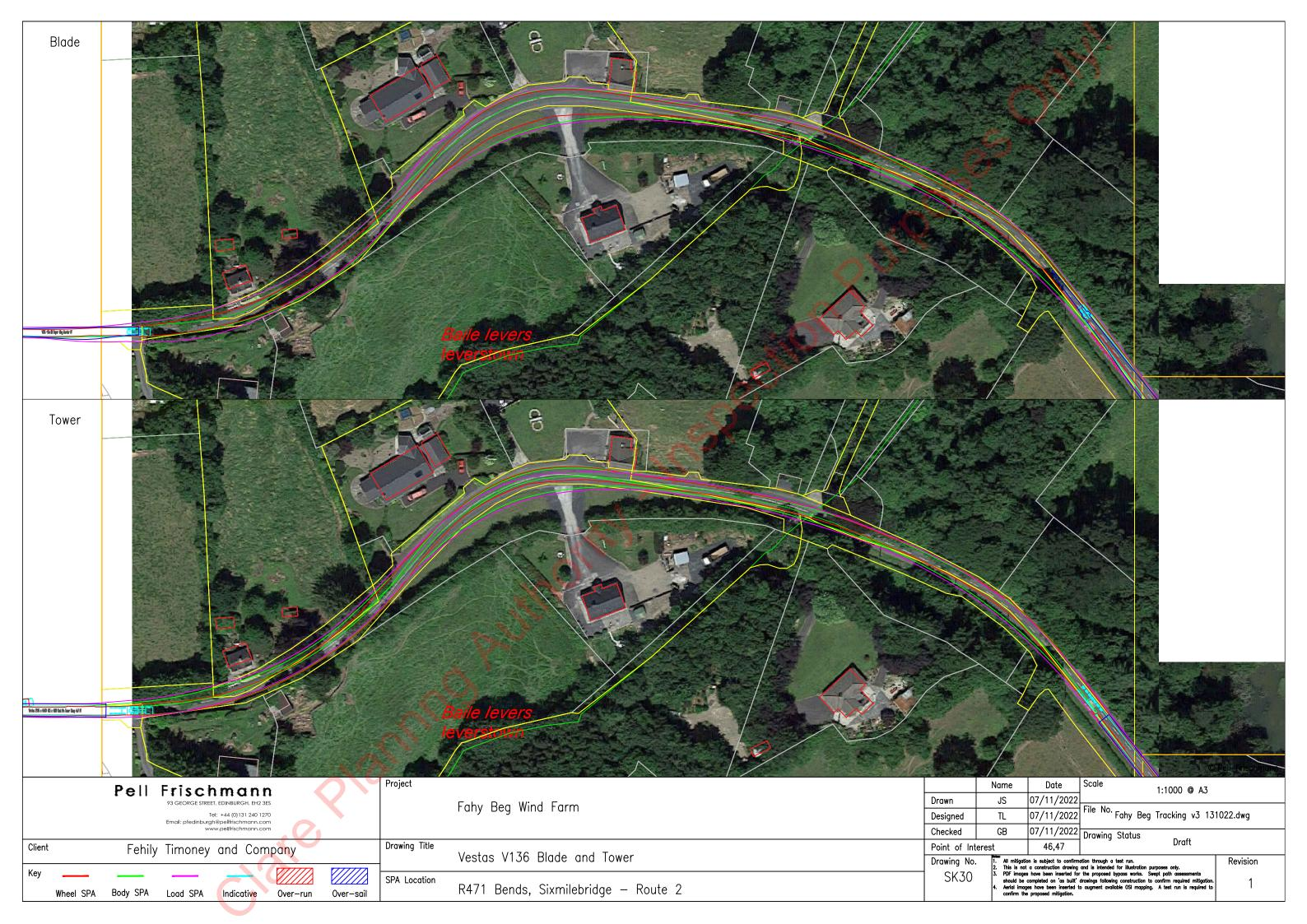


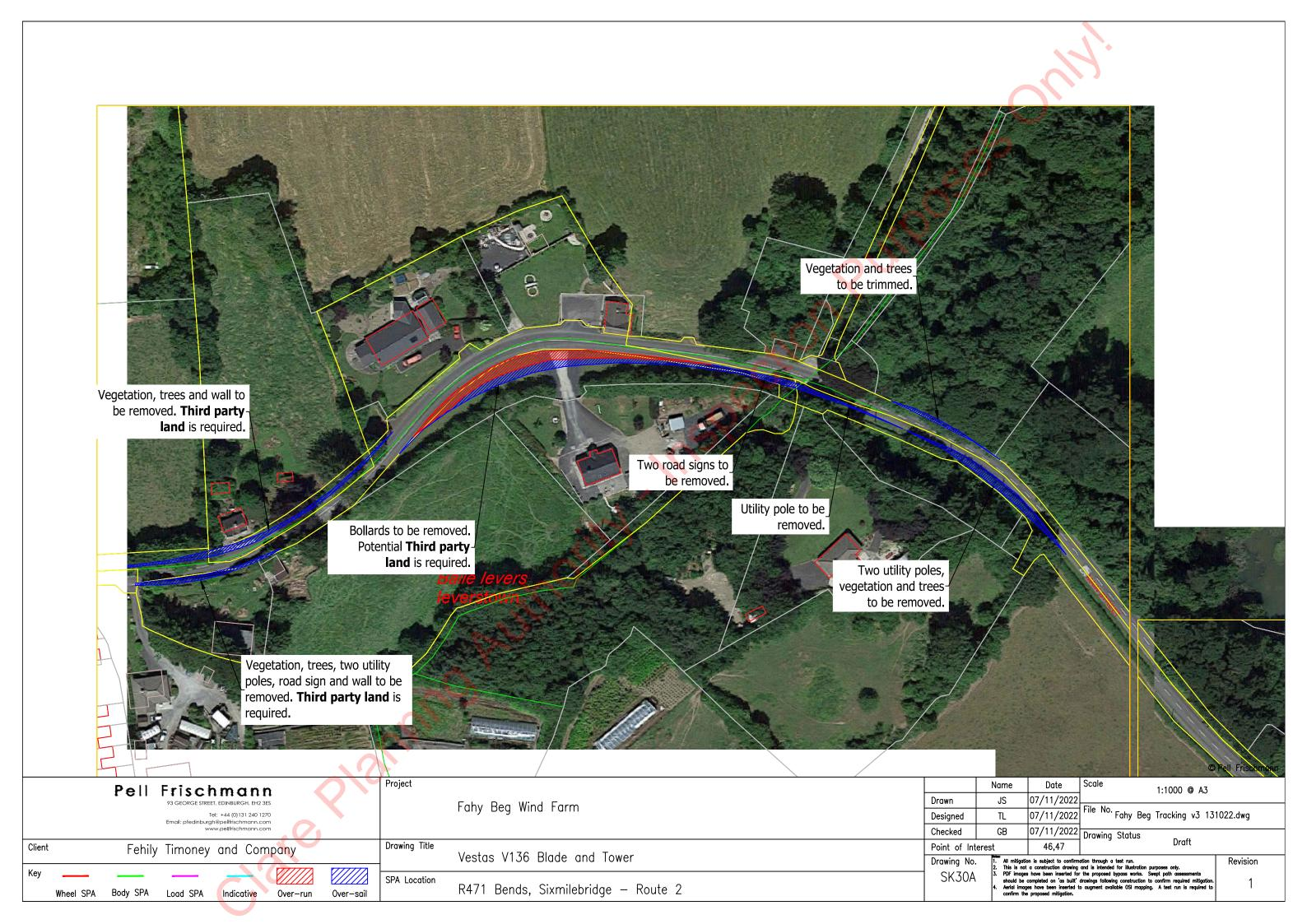


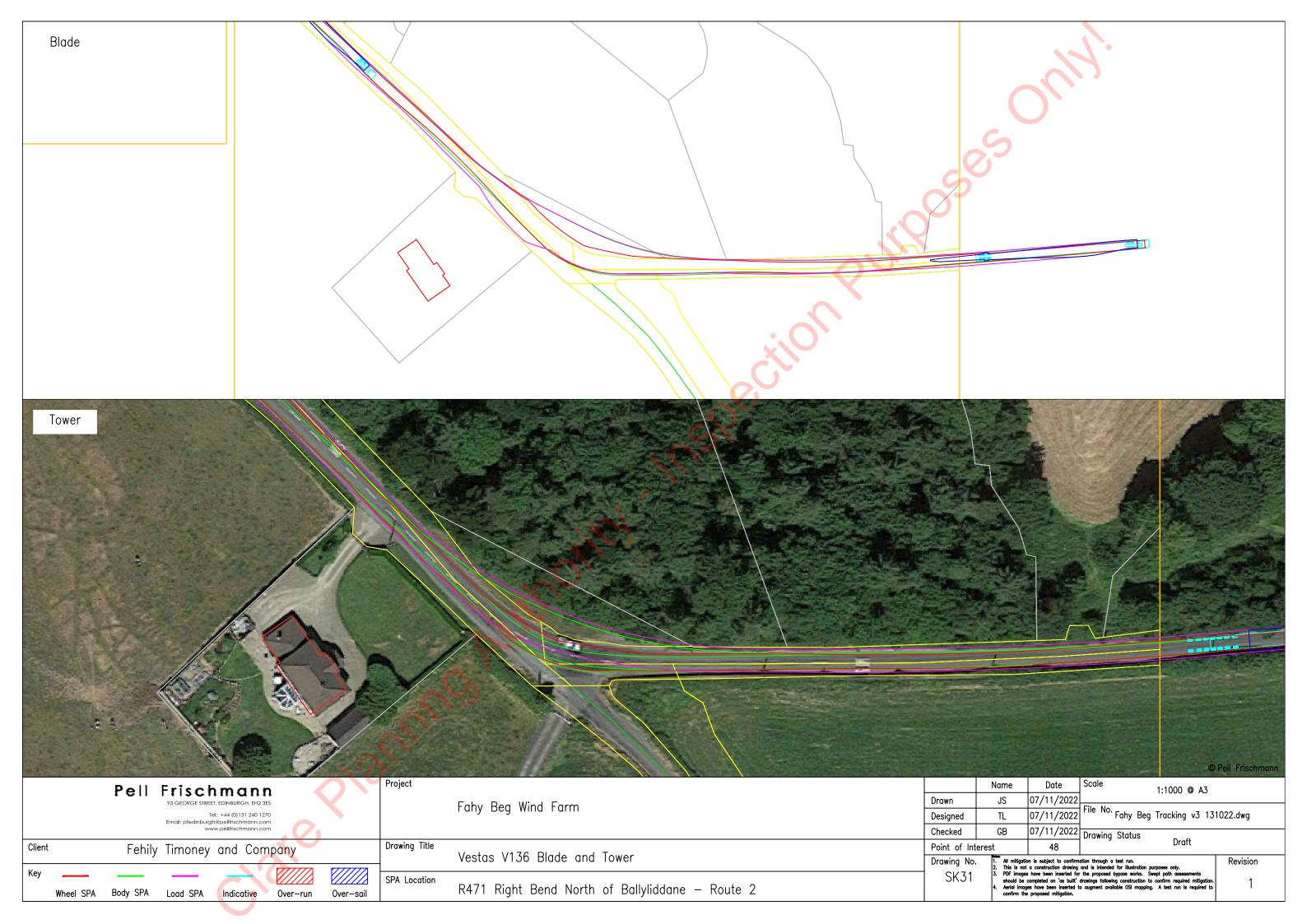


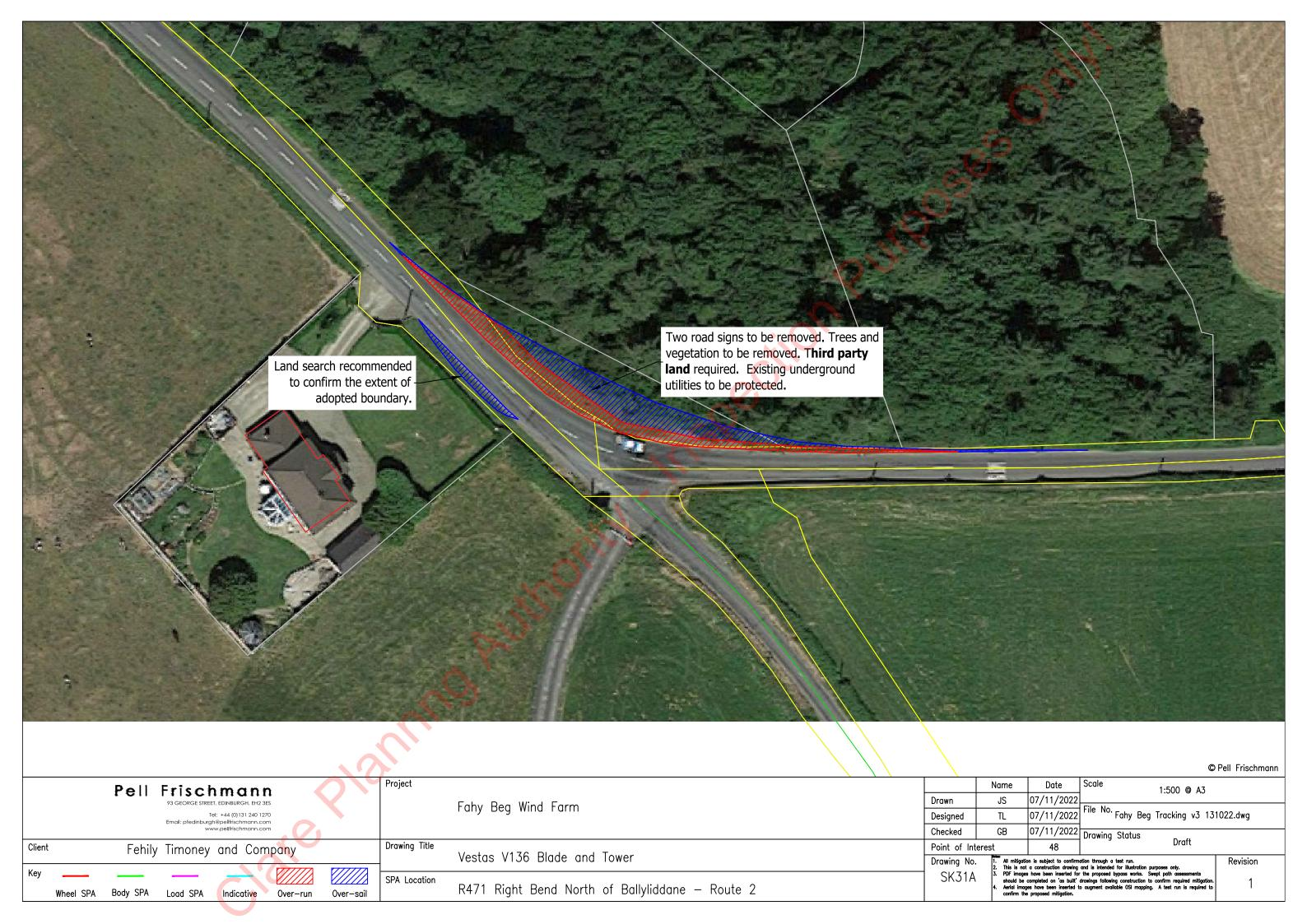


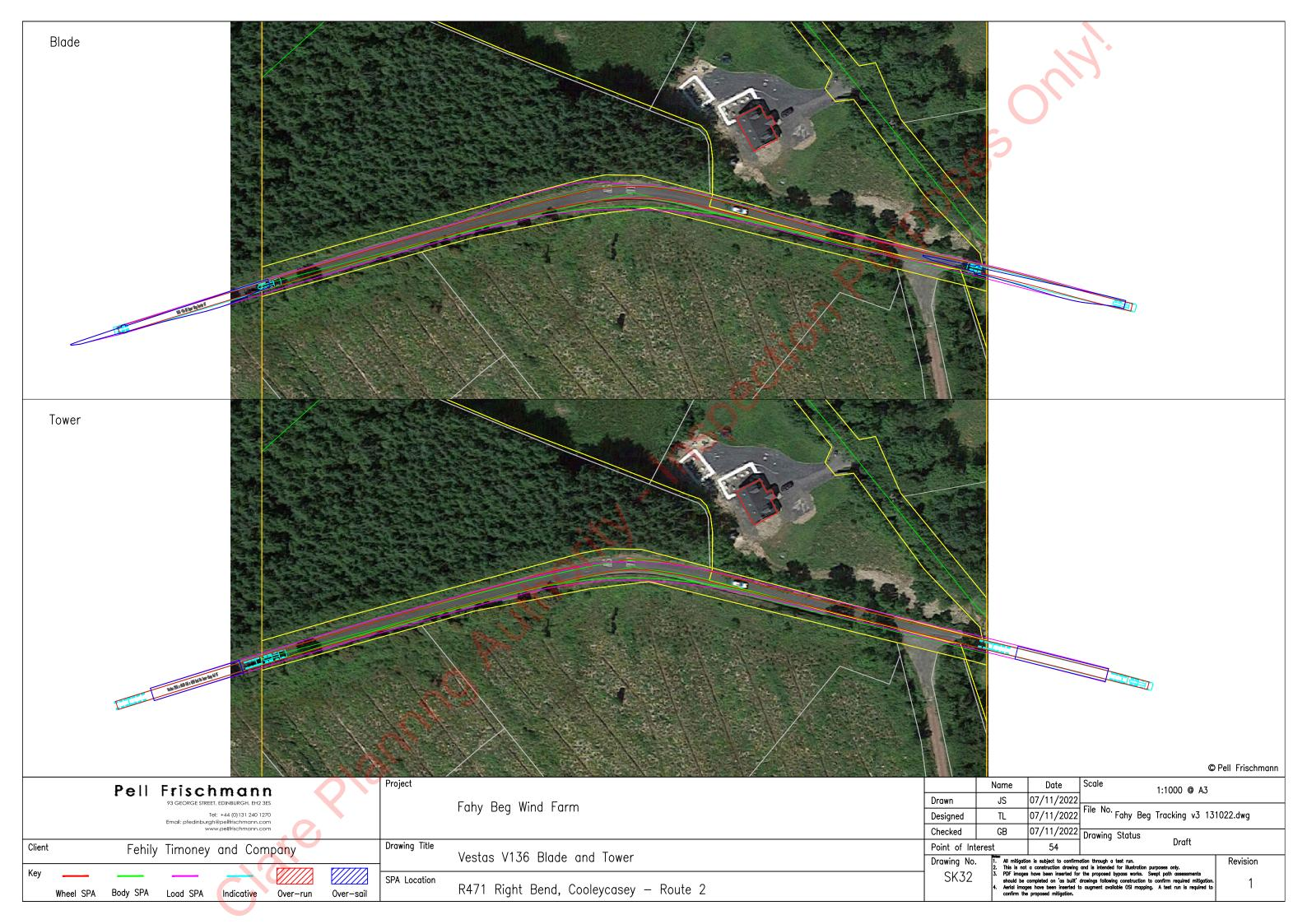


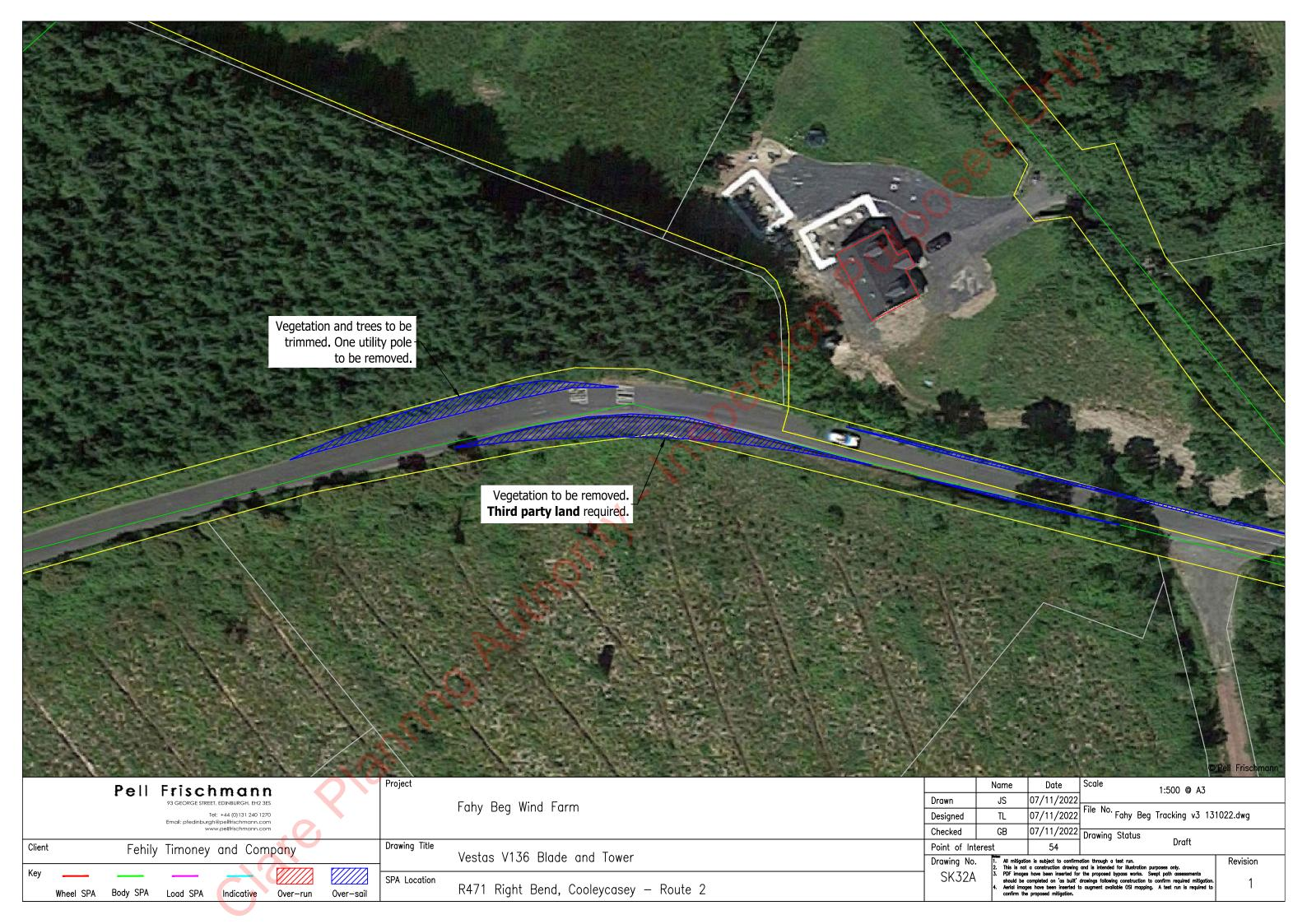





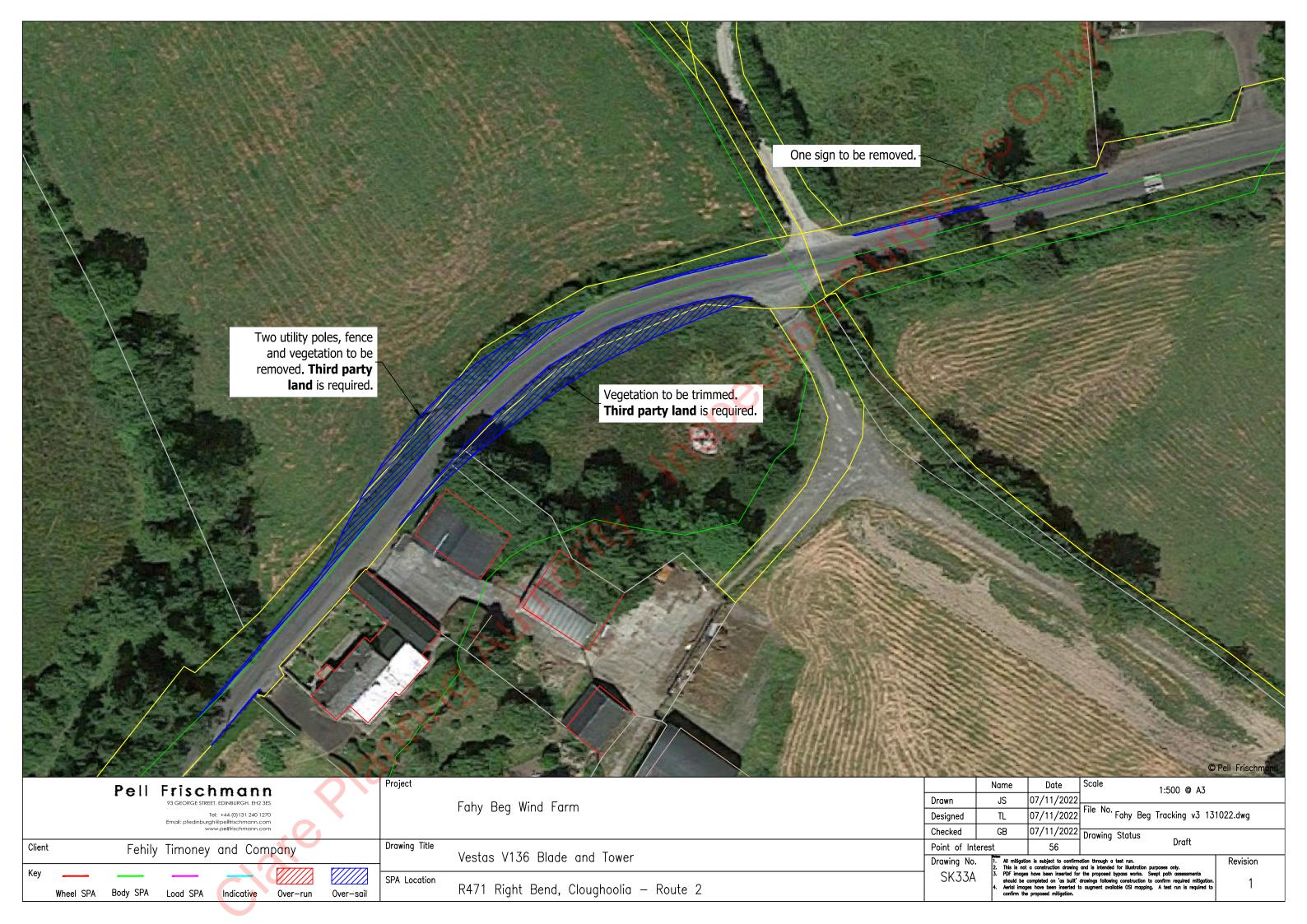




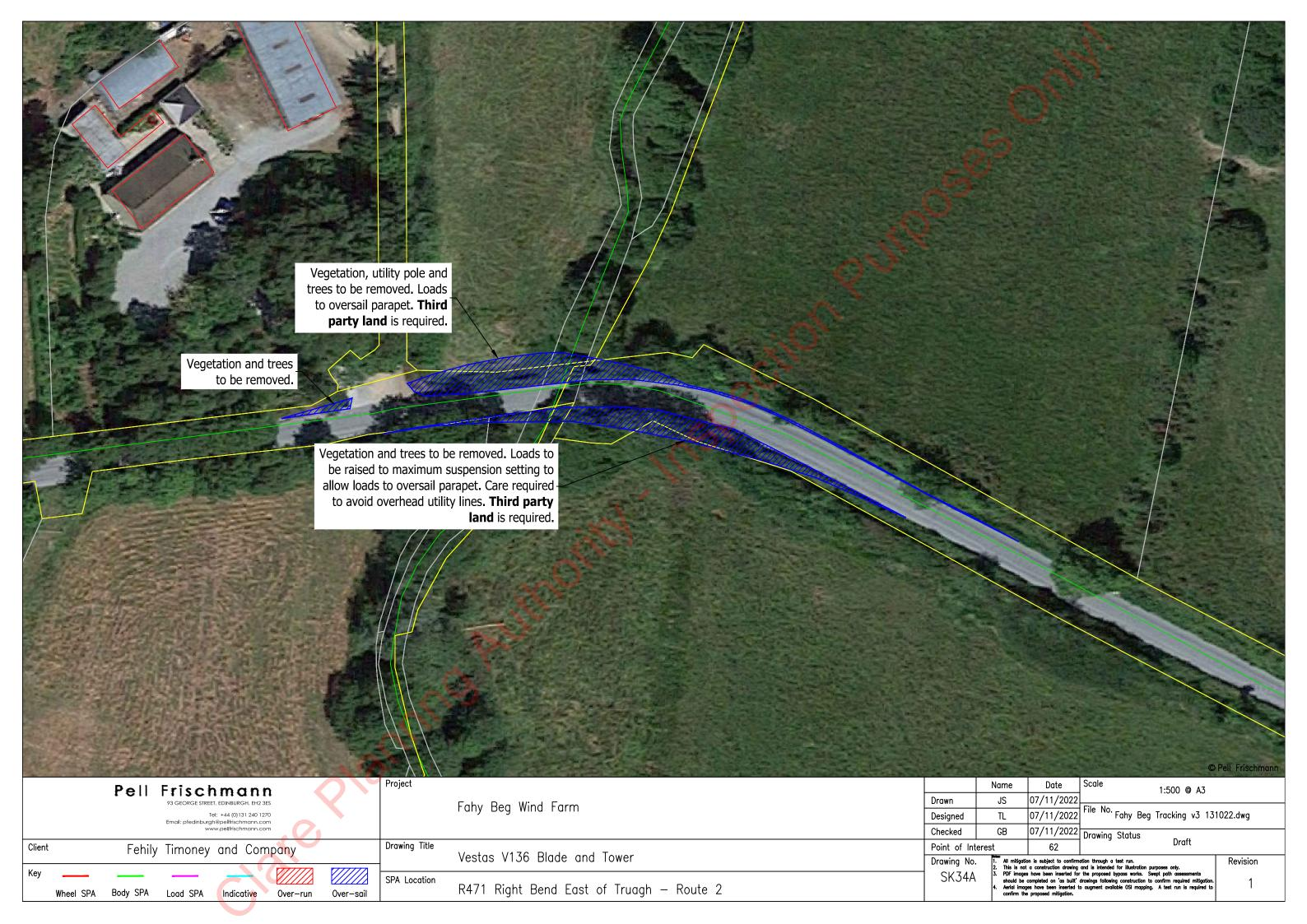





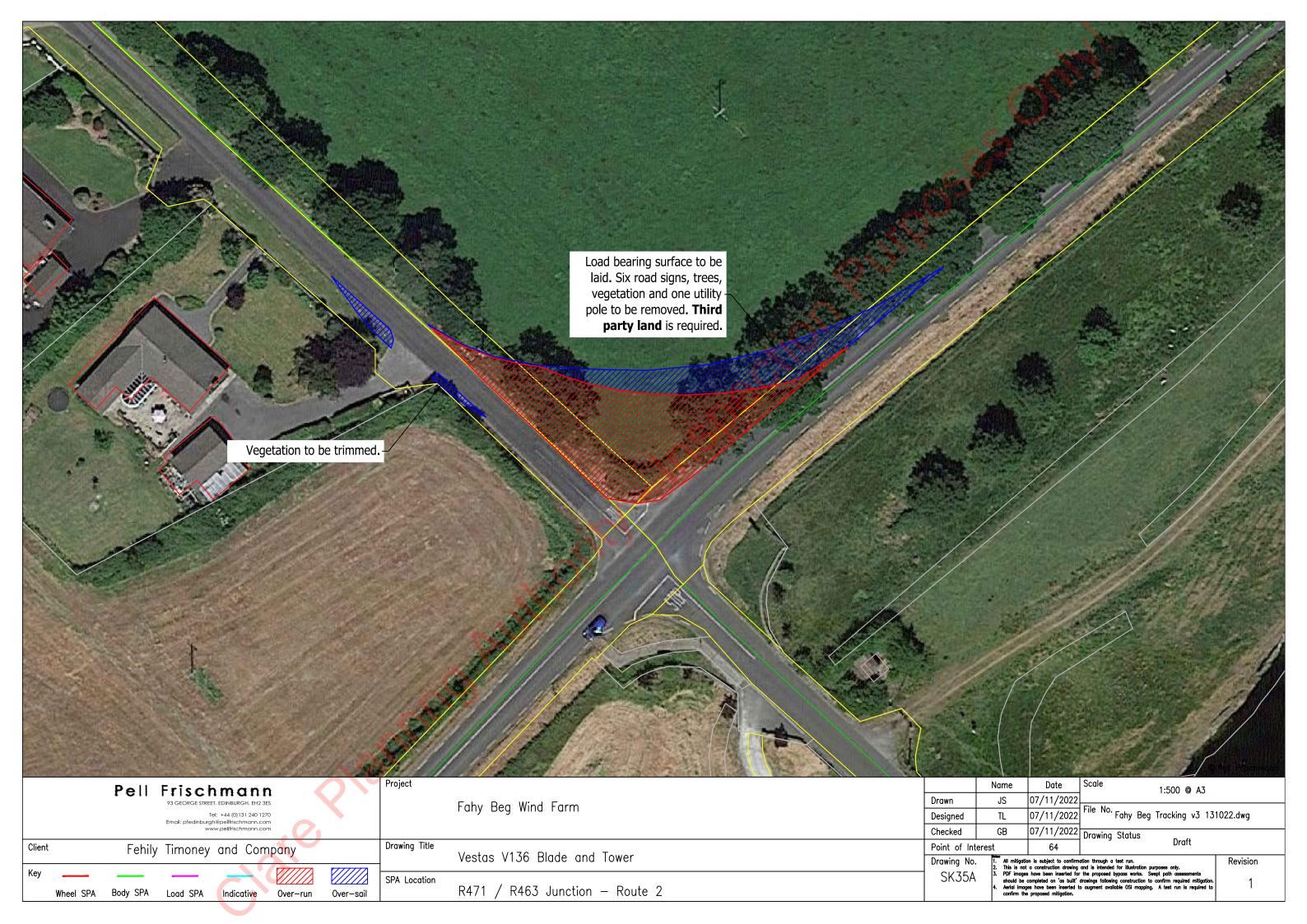


















CONSULTANTS IN ENGINEERING, ENVIRONMENTAL SCIENCE & PLANNING

# Appendix 13-2

**Consultation Responses** Clare Planno Authority. Inst

From: INFO

To: <u>Fahy Beg Windfarm</u>

Subject: RE: Scoping Report regarding the proposed Fahy Beg Wind Farm

**Date:** Thursday 18 March 2021 16:40:42

Attachments: image003.png

image004.png

## Dear Ms. O'Hanlon,

I refer to your email of 2 March 2021 regarding the above.

Transport Infrastructure Ireland (TII) wishes to advise that it is not in a position to engage directly with planning applicants in respect to proposed developments. TII will endeavour to consider and respond to planning applications referred to it given its status and duties as a statutory consultee under the Planning Acts. The approach to be adopted by TII in making such submissions or comments will seek to uphold official policy and guidelines as outlined in the Section 28 Ministerial Guidelines: 'Spatial Planning and National Roads Guidelines for Planning Authorities' (DoECLG, 2012). Regard should also be had to other relevant guidance available at www.TII.ie.

The issuing of this correspondence is provided as best practice guidance only and does not prejudice TII's statutory right to make any observations, requests for further information, objections or appeals following the examination of any valid planning application referred.

With respect to EIAR scoping issues, the recommendations indicated below provide only general guidance for the preparation of an EIAR, which may affect the national road network.

The developer/scheme promoter should have regard, inter alia, to the following;

- Consultations should be had with the relevant Local Authority/National Roads Design
  Office with regard to locations of existing and future national road schemes in the vicinity
  of the subject development site,
- TII would be specifically concerned as to potential significant impacts the development would have on the existing national road network (and junctions with national roads) in the proximity of the proposed development,
- The developer should assess visual impacts from existing national roads,
- The developer should have regard to any Environmental Impact Statement and all
  conditions and/or modifications imposed by An Bord Pleanála regarding road schemes in
  the areas concerned. The developer should in particular have regard to any potential
  cumulative impacts,
- The developer, in preparing EIAR, should have regard to TII Publications (formerly DMRB and the Manual of Contract Documents for Road Works),
- The developer, in preparing EIAR, should have regard to TII's Environmental Assessment and Construction Guidelines, including the Guidelines for the Treatment of Air Quality During the Planning and Construction of National Road Schemes (National Roads Authority, 2006),
- The EIAR should consider the Environmental Noise Regulations 2006 (SI 140 of 2006) and, in particular, how the development will affect future action plans by the relevant competent authority. The developer may need to consider the incorporation of noise barriers to reduce noise impacts (see Guidelines for the Treatment of Noise and Vibration in National Road Schemes (1st Rev., National Roads Authority, 2004)),

- It would be important that, where appropriate, subject to meeting the appropriate thresholds and criteria and having regard to best practice, a Traffic and Transport Assessment (TTA) be carried out in accordance with relevant guidelines, noting traffic volumes attending the site and traffic routes to/from the site with reference to impacts on the national road network and junctions of lower category roads with national roads. TII's Traffic and Transport Assessment Guidelines (2014) should be referred to in relation to proposed development with potential impacts on the national road network. The scheme promoter is also advised to have regard to Section 2.2 of the NRA/TII TTA Guidelines which addresses requirements for sub-threshold TTA,
- The designers are asked to consult TII Publications to determine whether a Road Safety Audit is required,
- In the interests of maintaining the safety and standard of the national road network, the EIAR should identify the methods/techniques proposed for any works traversing/in proximity to the national road network,
- In relation to haul route identification, the applicant/developer should clearly identify haul routes proposed and fully assess the network to be traversed. Separate structure approvals/permits and other licences may be required in connection with the proposed haul route, including where temporary modification to the road network may be required. Consultation with relevant PPP Companies and MMaRC Contractors may also be required. All structures on the haul route should be checked by the applicant/developer to confirm their capacity to accommodate any abnormal load proposed,
- Where the windfarm scheme includes grid connection proposals, the scheme promoter should note locations of existing and future national road schemes and develop proposals to safeguard proposed road schemes. In the context of existing national roads, alternatives to the provision of cabling along the national road network, such as alternative routing or the laying of cabling in private lands adjoining the national road, should be considered in the interests of safeguarding the investment in and the potential for future upgrade works to the national road network. The cable routing should avoid all impacts to existing TII infrastructure such as traffic counters, weather stations, etc. and works required to such infrastructure shall only be undertaken in consultation with and subject to the agreement of TII, any costs attributable shall be borne by the applicant/developer. The developer should also be aware that separate approvals may be required for works traversing the national road network and/or motorway network where applicable.

Notwithstanding any of the above, the developer should be aware that this list is non-exhaustive, thus site and development specific issues should be addressed in accordance with best practice.

I hope that this information is of assistance to you.

Yours sincerely,

Alban Mills
Senior Regulatory & Administration Executive
Ref No. TII21-112679



From: Fahy Beg Windfarm <fahybegwindfarm@ftco.ie>

**Sent:** Tuesday 2 March 2021 14:16 To: INFO < Information@tii.ie>

**Subject:** Scoping Report regarding the proposed Fahy Beg Wind Farm

CAUTION: This email originated from outside of TII. Do not click links or open attachments unless you recognise the sender and are sure that the content is safe.

Dear Sir or Madam,

Please find Scoping Report regarding the proposed Fahy Beg Wind Farm.

Yours sincerely,

Jennifer O'Hanlon for Famon Hutton



# Jennifer O'Hanlon Administrator

**Fehily Timoney and Company** Core House, Pouladuff Road, Cork, T12 D773 t: +353 21 496 9573

www.fehilytimoney.ie



This message is for the intended recipient only. It may contain confidential or proprietary information. If you receive this message in error, please immediately delete it, destroy all copies of it and notify the sender. You must not use or disclose any part of this message if you are not the intended recipient. We may monitor all email communication through our networks. Any views expressed in this message are those of the individual sender, except where the message states otherwise. We take reasonable precautions to ensure our emails are virus free. However, we cannot accept responsibility for any virus transmitted by us and recommend that you subject any incoming email to your own virus checking procedure. Fehily Timoney is registered in Ireland as a private company limited by shares. Registration No. 180497. Registered office: Core House, Pouladuff Road, Cork, Ireland

TII processes personal data provided to it in accordance with its Data Protection Notice available at <a href="http://www.tii.ie/about/">http://www.tii.ie/about/</a> Próiseálann

Próiseálann BlÉ sonraí pearsanta a sholáthraítear dó i gcomhréir lena Fhógra ar Chosaint Sonraí atá ar fáil ag <a href="http://www.tii.ie/about/">http://www.tii.ie/about/</a>

TII E-mail system: This email and any files transmitted with it are confidential and intended solely for the use of the individual or entity to whom they are addressed. If you have received this email in error then please notify <a href="mailto:postmaster@tii.ie">postmaster@tii.ie</a> and delete the original including attachments.

clare Hanno Authority. Córas r-phoist BIE: Tá an ríomhphost seo agus aon chomhaid a tharchuirtear leis faoi rún agus beartaithe lena n-úsáid ag an duine aonair nó ag an eintiteas a bhfuil siad dírithe chuige/chuici

From: Andrea Bali
To: Leigh Doyle

Cc: <u>Trevor Byrne</u>; <u>Padraic Cullen</u>

**Subject:** Re: Proposed Wind Farm Development - Fahy Beg, Co. Clare

**Date:** Tuesday 19 July 2022 09:42:15

Attachments: <u>image007.png</u>

image008.png image009.png image010.png image011.png Outlook-nbgaobew.png Outlook-3kxsm14m.png

## Hi Leigh,

Apologies for the inconvenience, as I had forwarded the download link to Padraic's email last week but possibly he is out of the office so didn't get the chance to forward to yourself.

Copy of my email below, the download link should be functional without logging into the RPS File Transfer system:

## Hi Padraic,

Please find the download link for the Overall Scheme Layout drawings, as requested last week. The drawings can be downloaded by any third parties, without the need to register to RPS filetransfer site.

You may forward the link to the **developers** of ?Proposed Wind Farm Development - Fahy Beg, Co. Clare as required.

I hope the above will be in in order.

## Kind Regards,

Andrea

# Files attached to this message

# Filename Size

# Checksum (SHA256)

MCT0741-

RPS-00-

XXXX-DR-

40.7

MR.

la0b927b587c7cbca75c01b41c55863a528834339d121910e62f9c46f752bba9

C-DG0002 -

Standard.zip

Please click on the following link to download the

attachments: https://filetransfer.rpsgroup.com/message/zrrpjgSK4cppvryBCKxhHb

This email or download link can be forwarded to anyone. The attachments are available until: **Thursday, 28 July.** 

Message ID: zrrpjgSK4cppvryBCKxhHb

included the overall scheme layout drawings, but if you need any other package I can arrange on your request.

Kind regards, Andrea

#### Andrea Bali

Project Engineer RPS | Consulting UK & Ireland Innishmore, Ballincollig Co. Cork P31 KR68, Ireland T +353 21 466 5900 D +353 21 466 5996

E andrea.bali@rpsgroup.com



**Digital Business Card** 

Follow us on: rpsgroup.com | LinkedIn | Facebook | Instagram | YouTube



Looking to improve your sustainable practices? We're here to help every step of the way. Find out how

From: Leigh Doyle <leigh.doyle@ftco.ie>

**Sent:** 19 July 2022 09:22

To: Andrea Bali < Andrea. Bali@rpsgroup.com>

Cc: Trevor Byrne <trevor.byrne@ftco.ie>; Padraic Cullen <pcullen@clarecoco.ie>

Subject: RE: Proposed Wind Farm Development - Fahy Beg, Co. Clare

**CAUTION:** This email originated from outside of RPS.

Hi Andrea,

I am just following up on Padraic's request below.

Would it be possible to provide a link to the construction issue geometric drawing files for use in the turbine delivery route autotracking and swept path analysis?

Please let me know if any further information is required.

Best regards, Leigh



## **Leigh Doyle Graduate Engineer**

**Fehily Timoney and Company** Core House, Pouladuff Road, Cork, T12 D773 t: +353 21 496 4133

www.fehilytimoney.ie in y



**From:** Padraic Cullen <pcullen@clarecoco.ie>

Sent: Wednesday 6 July 2022 11:30

To: Andrea Bali < Andrea. Bali@rpsgroup.com>

Cc: Leigh Doyle <leigh.doyle@ftco.ie>

Subject: FW: Proposed Wind Farm Development - Fahy Beg, Co. Clare

Hi Andrea,

Can you please provide Leigh Doyle with a link to the construction issue geometric dwgs. (road layouts). Fehily Timoney are looking for them so they can Autotrack wind turbine delivery trucks to the proposed Wind Farm.

Many thanks,

Padraic

From: Padraic Cullen

**Sent:** Wednesday 29 June 2022 12:18 To: Leigh Doyle < leigh.doyle@ftco.ie>

Subject: RE: Proposed Wind Farm Development - Fahy Beg, Co. Clare

That's fine Leigh.

Send on the Teams Invite

Regards,

**Padraic** 

From: Leigh Doyle < leigh.doyle@ftco.ie> Sent: Wednesday 29 June 2022 12:11 To: Padraic Cullen cullen@clarecoco.ie> Cc: Sean Lenihan <slenihan@clarecoco.ie>

Subject: RE: Proposed Wind Farm Development - Fahy Beg, Co. Clare

Hi Padraic,

Many thanks for taking the time to discuss the Killaloe project with us. I will send a Teams meeting invite shortly for Wednesday 6<sup>th</sup> of July at 11am.

Best regards,



## **Leigh Doyle Graduate Engineer**

**Fehily Timoney and Company** 

Core House, Pouladuff Road, Cork, T12 D773 t: +353 21 496 4133

www.fehilytimoney.ie in w



**PROUD TO SUPPORT PRIDE** 

From: Padraic Cullen cullen@clarecoco.ie>

**Sent:** Tuesday 28 June 2022 15:56 To: Leigh Doyle < leigh.doyle@ftco.ie >

Cc: slenihan@clarecoco.ie

Subject: FW: Proposed Wind Farm Development - Fahy Beg, Co. Clare

Hi Leigh,

I am the Project Land Liaison Engineer on the Killaloe Project. I am happy to provide Trevor and yourself with a Project update by way of a Teams Meeting.

Please send me a Teams Invite.

Regards,

Padraic

From: Sean Killeen < <u>SKilleen@clarecoco.ie</u>>

**Sent:** Monday 27 June 2022 16:38

To: Morgan Lahiffe < mlahiffe@clarecoco.ie >

**Cc:** Padraic Cullen < <u>pcullen@clarecoco.ie</u>>; Sean Lenihan < <u>slenihan@clarecoco.ie</u>>; Derek Troy

<dtrov@clarecoco.ie>

Subject: RE: Proposed Wind Farm Development - Fahy Beg, Co. Clare

Morgan,

I am going on leave this evening for two weeks and have cc'd Padraic & Sean for further action as required.

Regards,

# Seán Killeen

# **Executive Engineer**

Project Managment Office

Physcial Development Directorate

Buttermarket Building, Drumbiggle Road, Ennis, Co. Clare, V95RR72

T: 065 6866118 | M: 087 6530036 | E: <u>skilleen@clarecoco.ie</u> | W: <u>www.clarecoco.ie</u>



This electronic message contains information (and may contain files), which may be privileged or confidential. The information is intended to be for the sole use of the individual(s) or entity named above. If you are not the intended recipient be aware that any disclosure, copying, distribution or use of the contents of this information and or files is prohibited. If you have received this electronic message in error, please notify the sender immediately.

**From:** Morgan Lahiffe < mlahiffe@clarecoco.ie >

Sent: 27 June 2022 15:05

**To:** Derek Troy < <a href="mailto:droy@clarecoco.ie">dtroy@clarecoco.ie</a>>; Sean Killeen < <a href="mailto:SKilleen@clarecoco.ie">SUBject: FW: Proposed Wind Farm Development - Fahy Beg, Co. Clare">Clare</a>

Derek, Sean

See below. Consultants for windfarm are looking to meet. Can ye revert please.

Morgan

From: Leigh Doyle < <a href="mailto:leigh.doyle@ftco.ie">leigh.doyle@ftco.ie</a>>

Sent: Monday 27 June 2022 12:49

To: Killaloe Municipal District < killaloemunicipaldistrict@clarecoco.ie >

**Cc:** Trevor Byrne < trevor.byrne@ftco.ie >

Subject: Proposed Wind Farm Development - Fahy Beg, Co. Clare

Good afternoon,

Fehily Timoney are undertaking consultancy services for a proposed wind farm development on the lands of Fahy Beg, Co. Clare.

Please see attached site boundary .kmz file for your reference.

I am emailing to obtain the following information from the Killaloe Bypass design team.

- 1. Check the status of the Killaloe Bypass project.
- 2. Is the project on schedule?

We would greatly appreciate if members of the Killaloe Bypass design team and Clare County Council Roads Department would be available for a meeting to provide more information on the Wind Farm and the Killaloe Bypass/Shannon Bridge Crossing/R494 Upgrade.

Trevor, Principal Engineer and I, Graduate Engineer, can schedule a call if suitable.
Please let us know your availability for same and we can set up a MS Teams meeting to discuss.

If you require any further information on the proposed development, please do not hesitate in contacting me.

Best regards, Leigh



#### **Graduate Engineer**

**Fehily Timoney and Company** Core House, Pouladuff Road, Cork, T12 D773 t: +353 21 496 4133

www.fehilytimoney.ie in 🛩



JIPOSESONIN

**PROUD TO SUPPORT PRIDE** 

This message is for the intended recipient only. It may contain confidential or proprietary information. If you receive this message in error, please immediately delete it, destroy all copies of it and notify the sender. You must not use or disclose any part of this message if you are not the intended recipient. We may monitor all email communication through our networks. Any views expressed in this message are those of the individual sender, except where the message states otherwise. We take reasonable precautions to ensure our emails are virus free. However, we cannot accept responsibility for any virus transmitted by us and recommend that you subject any incoming email to your own virus checking procedure. Fehily Timoney is registered in Ireland as a private company limited by shares. Registration No. 180497. Registered office: Core House, Pouladuff Road, Cork, Ireland

This message is for the intended recipient only. It may contain confidential or proprietary information. If you receive this message in error, please immediately delete it, destroy all copies of it and notify the sender. You must not use or disclose any part of this message if you are not the intended recipient. We may monitor all email communication through our networks. Any views expressed in this message are those of the individual sender, except where the message states otherwise. We take reasonable precautions to ensure our emails are virus free. However, we cannot accept responsibility for any virus transmitted by us and recommend that you subject any incoming email to your own virus checking procedure. Fehily Timoney is registered in Ireland as a private company limited by shares. Registration No. 180497. Registered office: Core House, Pouladuff Road, Cork, Ireland

This message is for the intended recipient only. It may contain confidential or proprietary information. If you receive this message in error, please immediately delete it, destroy all copies of it and notify the sender. You must not use or disclose any part of this message if you are not the intended recipient. We may monitor all email communication through our networks. Any views expressed in this message are those of the individual sender, except where the message states otherwise. We take reasonable precautions to ensure our emails are virus free. However, we cannot accept responsibility for any virus transmitted by us and recommend that you subject any incoming email to your own virus checking procedure. Fehily Timoney is registered in Ireland as a private company limited by shares. Registration No. 180497. Registered office: Core House, Pouladuff Road, Cork, Ireland

This e-mail message and any attached file is the property of the sender and is sent in confidence to the addressee only Internet communications are not secure and RPS is not responsible for their abuse by third parties, any alteration or corruption in

transmission or for any loss or damage caused by a virus or by any other means.

RPS Group Plc, company number: 208 7786 (England). Registered office: 20 Western Avenue Milton Park Abingdon Oxfordshire OX14 4SH.

RPS Group Plc web link: http://www.rpsgroup.com



CONSULTANTS IN ENGINEERING, **ENVIRONMENTAL SCIENCE & PLANNING** 

www.fehilytimoney.ie

CORK OFFICE

Core House Pouladuff Road, Cork, T12 D773, Ireland

+353 21 496 4133

Dublin Office

J5 Plaza, North Park Business Park, North Road, Dublin 11, D11 PXTO, Ireland

+353 1 658 3500

Carlow Office

+353 59 972 3800

Unit 6, Bagenalstown Industrial Park, Royal Oak Road, Muine Bheag, Co. Carlow, R21 XW81, Ireland





Rurposes Only

