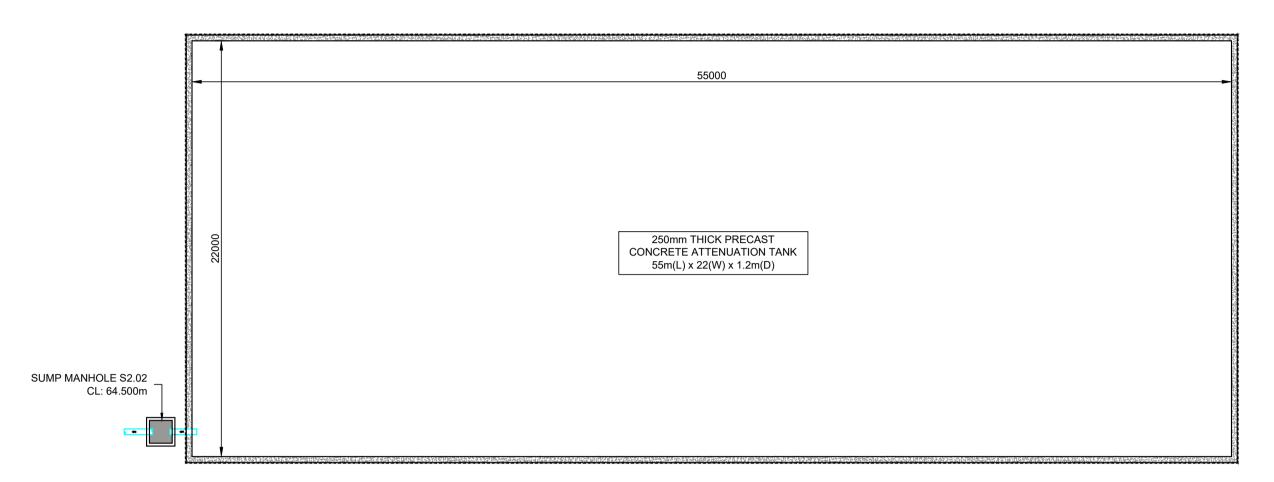


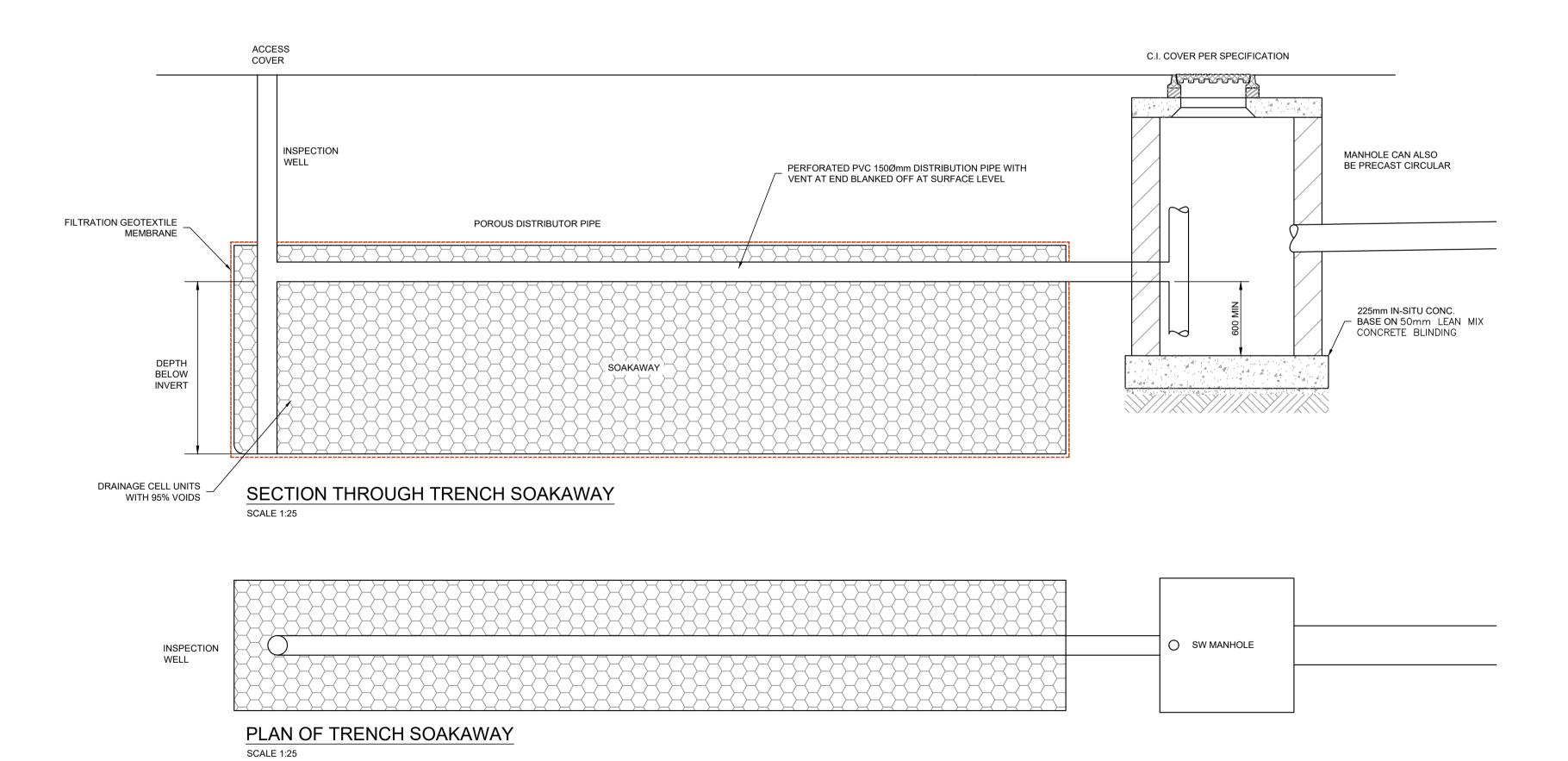
SECTION THRO' CONCRETE ATTENUATION TANK

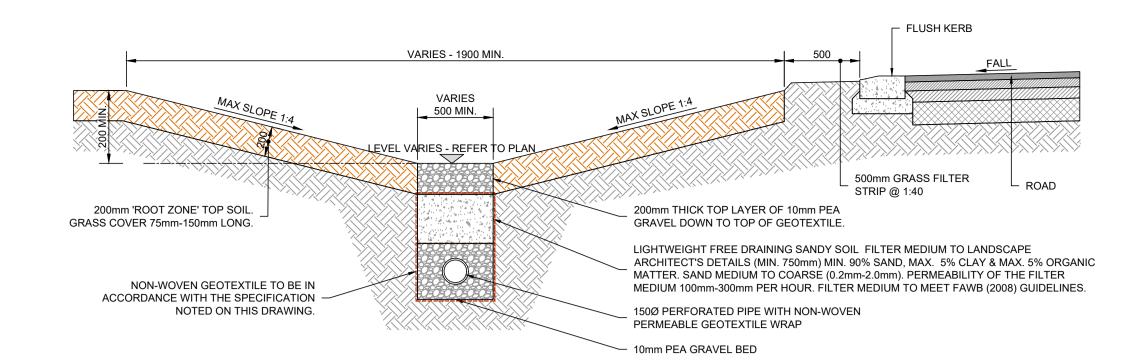
SCALE 1:20



PLAN OF TYPICAL CONCRETE ATTENUATION TANK

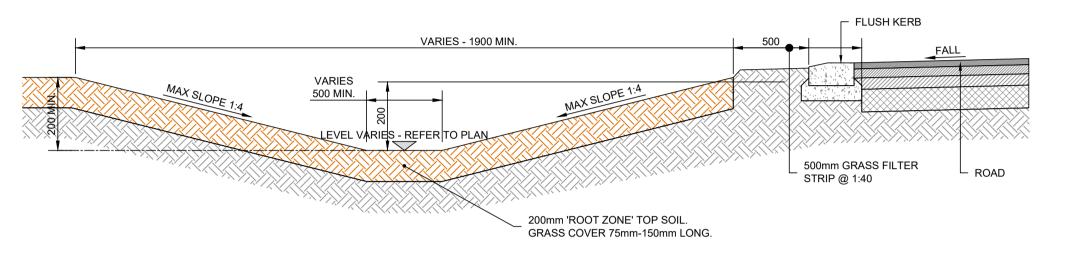
(INTERNAL SUPPORTS OMITTED FOR CLARITY)





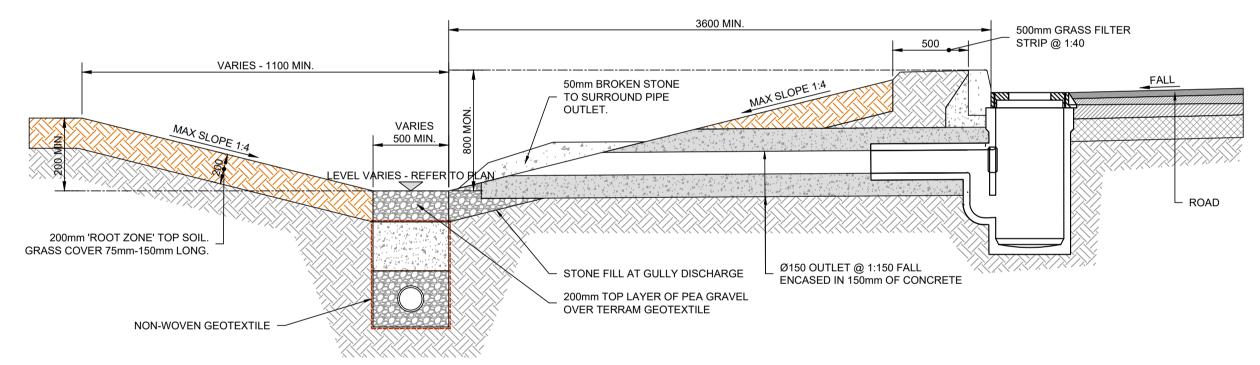
## TYP. SECTION THROUGH DRY SWALE TAKING DRAINAGE FROM HARDSTANDING AREA

SCALE 1:25



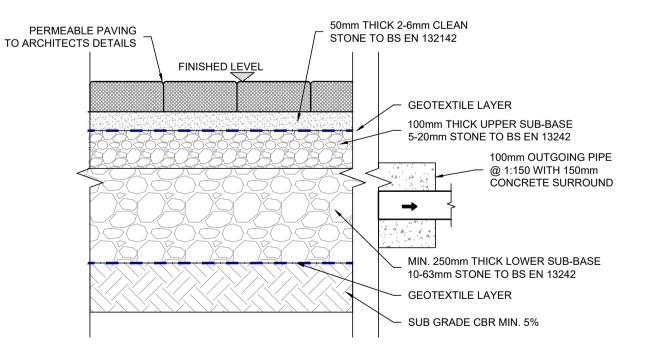
## TYP. SECTION THROUGH WET SWALE TAKING DRAINAGE FROM HARDSTANDING AREA

SCALE 1:25



## TYP. SECTION THROUGH DRY SWALE TAKING DRAINAGE FROM ROAD GULLY

SCALE 1:25



PERMEABLE PAVING BUILD-UP DETAIL

## INFORMATION

All dimensions to be checked on site.

Consultants to be informed immediately of any discrepancies before work proceeds.

© ORS
This drawing and any design hereon is the copyright of the
Consultants and must not be reproduced without their written consent.
All drawings remain the property of the Consultants.
Figured dimension only to be taken from this drawing.

ı	REV NO:	DATE:	REVISION NOTE:		CKD BY:
	P01	01/11/2023	ISSUED FOR PLANNING	LH	AK
	P02	28/11/2023	RE-ISSUED FOR PLANNING	LH	AK

CLIENT:	BEAUPARK UTILITIES LIMITED					
PROJECT:	DJECT: PROPOSED WASTE PROCESSING FACILITY AT BALLYMOUNT, DUBLIN 24.					
TYPICAL ATTENUATION TANK & SuDS DRAINAGE SYSTEM DETAILS						
DRAWN:	CHECKED:	APPROVED:	JOB NO:		REV:	
LH	AK	MH	221244		DOO	
DATE:	SCALE:		DRAWING NO:		-  P02	
18/10/2023	AS SHOWN		221244-ORS-ZZ-XX-DR-C-421			Т

