

ninohutnori

Appendix 14-5

Booklet

Proposed Carrig Renewables Wind Farm



**Photowire Visualisation** 

#### Photowire Visualisations: Early-Stage Photomontage Visuals

Photomontage imagery was captured from many locations in the LVIA Study Area other than the 18 No. viewpoints that were selected for the final EIAR Volume 2: Photomontage Booklet. Many photomontage viewpoints were not selected for inclusion in the final EIAR Volume 2: Photomontage Booklet due to the limited visibility of the proposed turbines as demonstrated by draft photomontages, termed photowires. Photowires are early-stage photomontage visualisations comprising panoramic photos with wireline overlays (Classified as Type 3 Visualisations in the Landscape Institute Technical Guidance Note, 2019).

The photowire visuals presented in this appendix are useful aids for the discussion of visibility from receptors. The assessment of visual impacts reported in Appendix 14-3 only assess the type 4 verified photomontages included in the Volume 2 Photomontage Booklet. These photowires are presented in this document and are considered in the discussion of Visual Effects in Section 14.7 of Chapter 14.

18 No. viewpoints are presented in this document. For each viewpoint, a key image is presented at 120° showing the existing view from that viewpoint, providing context. A photowire is then presented at 53.5° below each key image, as well as location information. The location of early-stage photomontage viewpoints discussed in text are marked as orange icons in Figure 14-19 and labelled alphabetically as PWVP A through to PWVP R. A brief description of each viewpoint is included in the table to the right.

VP No.	Description	Grid Ref.
PWVP A	View from a local road in the townland of Waisbpark, approximately 2.7km north of the nearest proposed turbine.	E 599849 N 704599
PWVP B	View from the R489 regional road in the townland or Commona, approximately 4km northeast of the nearest proposed turbine.	E 601606 N 705312
PWVP C	View from the R489 regional road in the townland of Corraduff, approximately 4.1km northeast of the nearest proposed turbine.	E 602399 N 704813
PWVP D	View from the Birr Demesne in the townland of Townparks, approximately 6.9km northeast of the nearest proposed turbine.	E 605627 N 705134
PWVP E	View from the Birr Demesne in the townland of Townparks, approximately 6.6km northeast of the nearest proposed turbine.	E 605369 N 704894
PWVP F	View from a local road in the townland of Abbeville, approximately 2.8km northwest of the nearest proposed turbine.	€ 595786 N 703154
PWVP G	View from a local road in the townland of Sharragh, approximately 2.3km north of the nearest proposed turbine.	E 597697 N 704223
PWVP H	View from a local road in the townland of Lissernane, approximately 2.1km northwest of the nearest proposed turbine.	E 597380 N 703691
PWVP I	View from the R440 regional road in the townland of Clonbrone, approximately 9.87km northeast of the nearest proposed turbine.	E 608864 N 704852
PWVP J	View from the N52 national road in the townland of Stonestown, approximately 5km northeast of the nearest proposed turbine.	E 604301 N 703223
PWVP K	View from a local road in the townland of Gurteen, approximately 2.5km south of the nearest proposed turbine.	E 598226 N 698769
PWVP L	View east from the N52 national road in the townland of Ballyina West, located approximately 6.7km south of the nearest proposed turbine.	E 595965 N 695207
PWVP M	View from the R490 regional road in the townland of Liskinlahan, approximately 10.2km southwest of the nearest proposed turbine.	E 591977 N 693377
PWVP N	View from Lackeen Castle in the townland of Abbeville, approximately 4km northwest of the nearest proposed turbine.	E 595063 N 704230
PWVP O	View from St. Ruadhan's Abbey in the townland of Lorrha, approximately 6.9km northwest of the nearest proposed turbine.	E 591940 N 704536
PWVP P	View from a local road in the settlement of Aglish, in the townland of Lisheen, approximately 4.6km southwest the nearest proposed turbine.	E 594473 N 698818
PWVP Q	View from a walkway along the River Shannon in the townland of Portumna, approximately 12.3km west of the nearest proposed turbine.	E 586204 N 703518
PWVP R	View from a walkway along the River Shannon in the townland of Portumna, approximately 12.3km west of the nearest proposed turbine.	E 590070 N 718459

# PWVP A

E 599849 N 704599

View from a local road in the townland of Walshpark, approximately 2.7km north of the nearest proposed turbine.







### **PWVP B**

E 601606 N 705312

View from the R489 regional road in the townland of Clonmona, approximately 4km northeast of the nearest proposed turbine.









# PWVP C

E 602399 N 704813

View from the R489 regional road in the townland of Corraduff, approximately 4.1km northeast of the nearest proposed turbine.













# PWVP E

E 605369 N 704894

View from the Birr Demesne in the townland of Townparks, approximately 6.6km northeast of the nearest proposed turbine.



PWVP E - Existing View at 120°







# PWVP F

E 595786 N 703154

View from a local road in the townland of Abbeville, approximately 2.8km northwest of the nearest proposed turbine.



PWVP F - Existing View at 120°



PWPF - Photowire at 53.5<sup>o</sup>



# PWVP G

E 597697 N 704223

View from a local road in the townland of Sharragh, approximately 2.3km north of the nearest proposed turbine.



PWVP G - Existing View at 120°




PWVP G - Photowire at 53.5°











# PWVP I

E 608864 N 704852

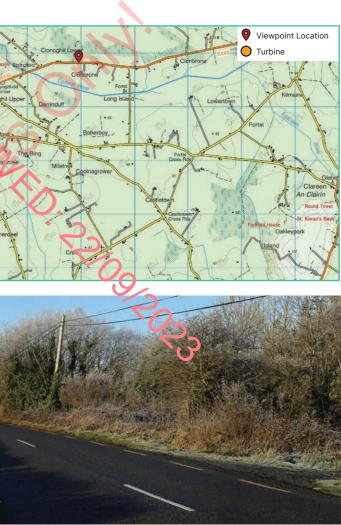
View from the R440 regional road in the townland of Clonbrone, approximately 9.87km northeast of the nearest proposed turbine.



PWVP I - Existing View at 120°



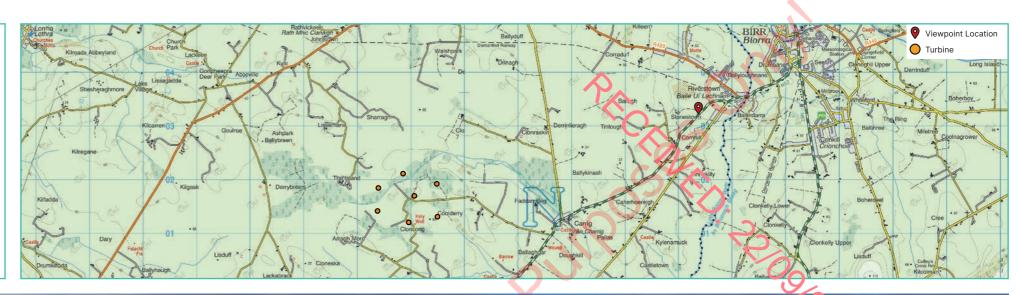




# **PWVP J**

E 604301 N 703223

View from the N52 national road in the townland of Stonestown, approximately 5km northeast of the nearest proposed turbine.



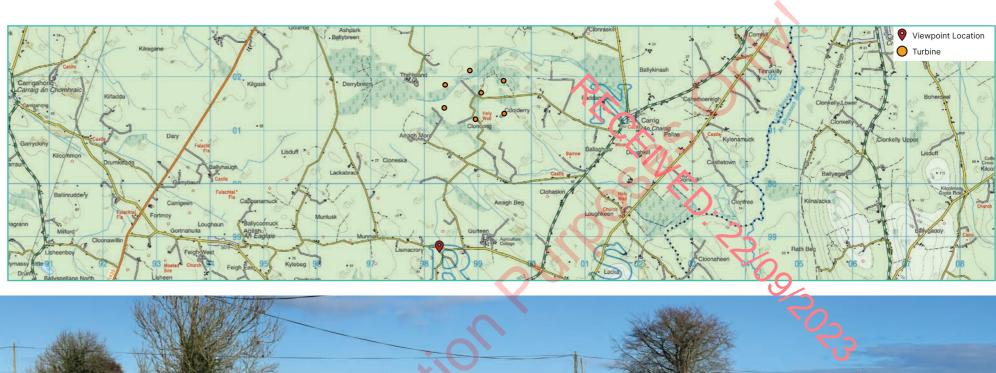




# PWVP K

E 598226 N 698769

View from a local road in the townland of Gurteen, approximately 2.5km south of the nearest proposed turbine.



PWVP K - Existing View at 120°





# PWVP L

E 595965 N 695207

View east from the N52 national road in the townland of Ballyina West, located approximately 6.7km south of the nearest proposed turbine.







### PWVP M

E 591977 N 693377

View from the R490 regional road in the townland of Liskinlahan, approximately 10.2km southwest of the nearest proposed turbine.











# PWVP N

E 595063 N 704230

View from Lackeen Castle in the townland of Abbeville, approximately 4km northwest of the nearest proposed turbine.









### PWVP O

E 591940 N 704536


View from St. Ruadhan's Abbey in the townland of Lorrha, approximately 6.9km northwest of the nearest proposed turbine.



PWVP O - Existing View at 120°













# PWVP Q

E 586204 N 703518

View from a walkway along the River Shannon in the townland of Portumna, approximately 12.3km west of the nearest proposed turbine.




d Carrig Renewables Wind Farm

PWVP Q - Existing View at 120°



thorit

PWVP Q - Photowire at 53.5°



### PWVP R

E 590070 N 718459

View from a walkway along the River Shannon in the townland of Portumna, approximately 12.3km west of the nearest proposed turbine.



PWVP R - Existing View at 120°



PWUP R - Photowire at 53.5° Proceed Carring Renevables Wind Fame



MKOMPERING AUTOINON PURPOSED

