

# Map Legend

County Border LVIA Study Area EIAR Site Boundary Proposed Turbine Locations Other Wind Farms in the LVIA Study Area Carrig Wind Farm (Existing) Skehanagh Wind Farm (Existing) • Meenwuan Wind Farm (Existing) Dermogh Wind Farm (Existing)

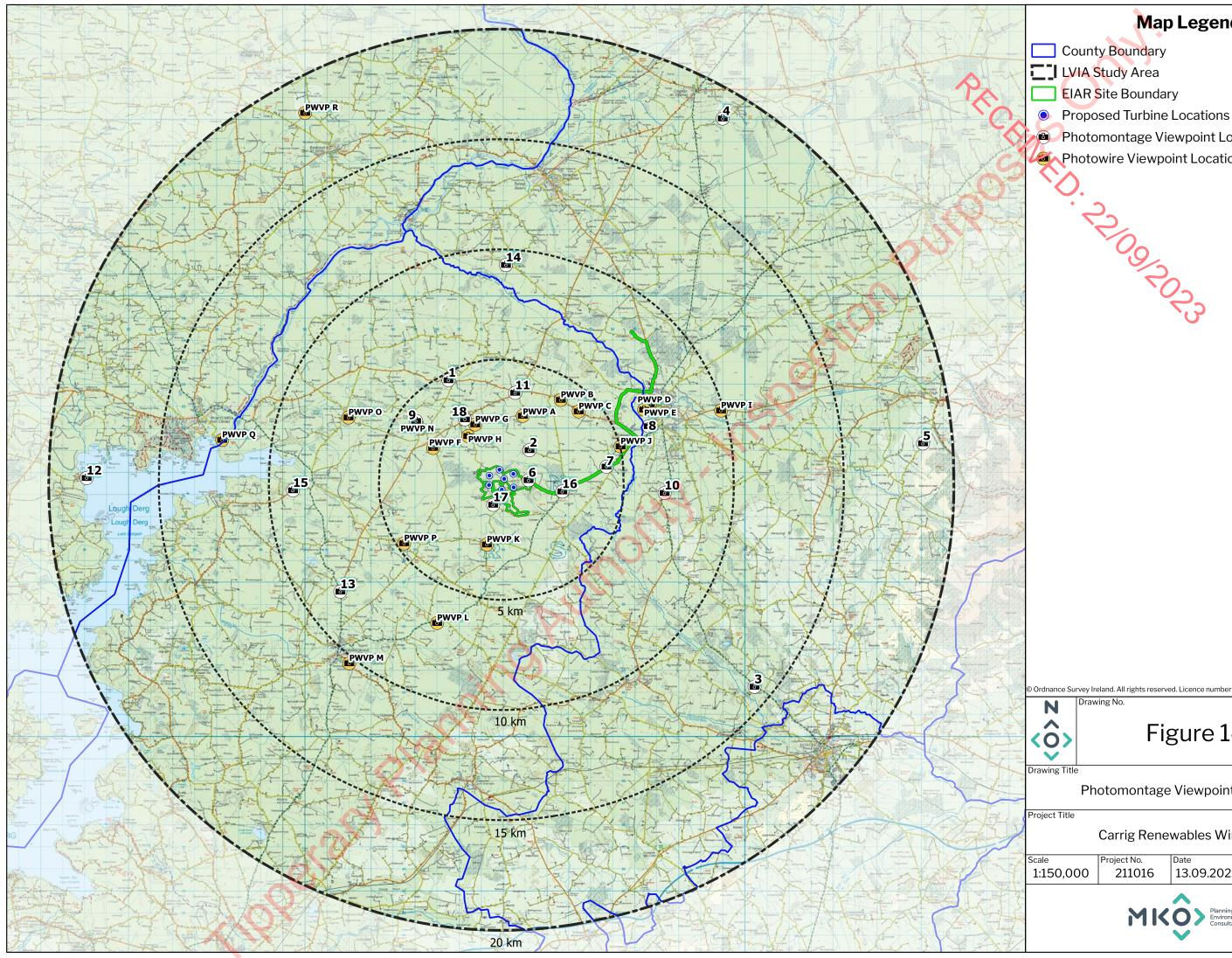
• Cloghan Wind Farm (Existing)

© Ordnance Survey Ireland. All rights reserved. Licence number CYAL50267517
Drawing No.

Figure 14-17

# Cumulative Context

<sup>Scale</sup>	Project No.	Date	Drawn By	Checked By	
1:150,000	211016	13.09.2023	JS	JW	
Planning and Environmental Consultants					



# Map Legend

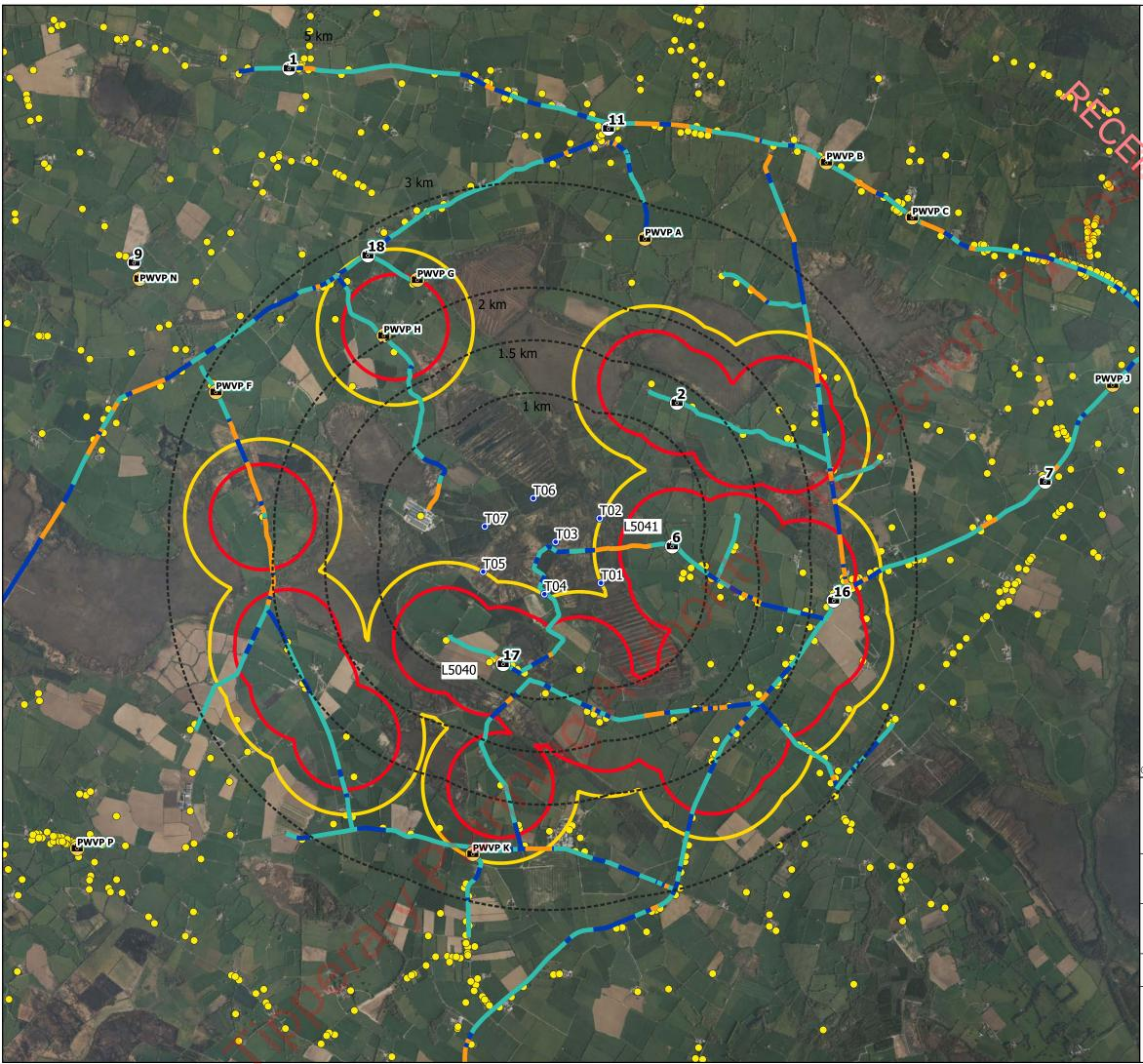
County Boundary LVIA Study Area **EIAR Site Boundary** Proposed Turbine Locations Photomontage Viewpoint Locations Photowire Viewpoint Locations

© Ordnance Survey Ireland. All rights reserved. Licence number CYAL50267517 Drawing No.

Figure 14-19

### Photomontage Viewpoint Locations

<sup>Scale</sup>	Project No.	Date	Drawn By	Checked By	
1:150,000	211016	13.09.2023	JS		
Planning and Environmental Consultants					



	Map Legend
$\bigcirc$	Proposed Turbine Locations
Rou	te Screening Analysis
	Little / No Screening
C	Intermittent / Partial Screening
7	Full Screening
15	Residential Receptors within 2km of the Nearest Proposed Turbine
•	Cher Residential Receptors
	Set Back Distance Compliance
_	- 740 rt X tip height (DoHPLG, 2019)
	Set Back Distance Compliance - 500m (DoEdLG, 2006)
6	Photomontage Vie vpoint Locations
	Photowire Viewpoint Locations

© Ordnance Survey Ireland. All rights reserved. Licence number CYAL50267517

Drawing No.

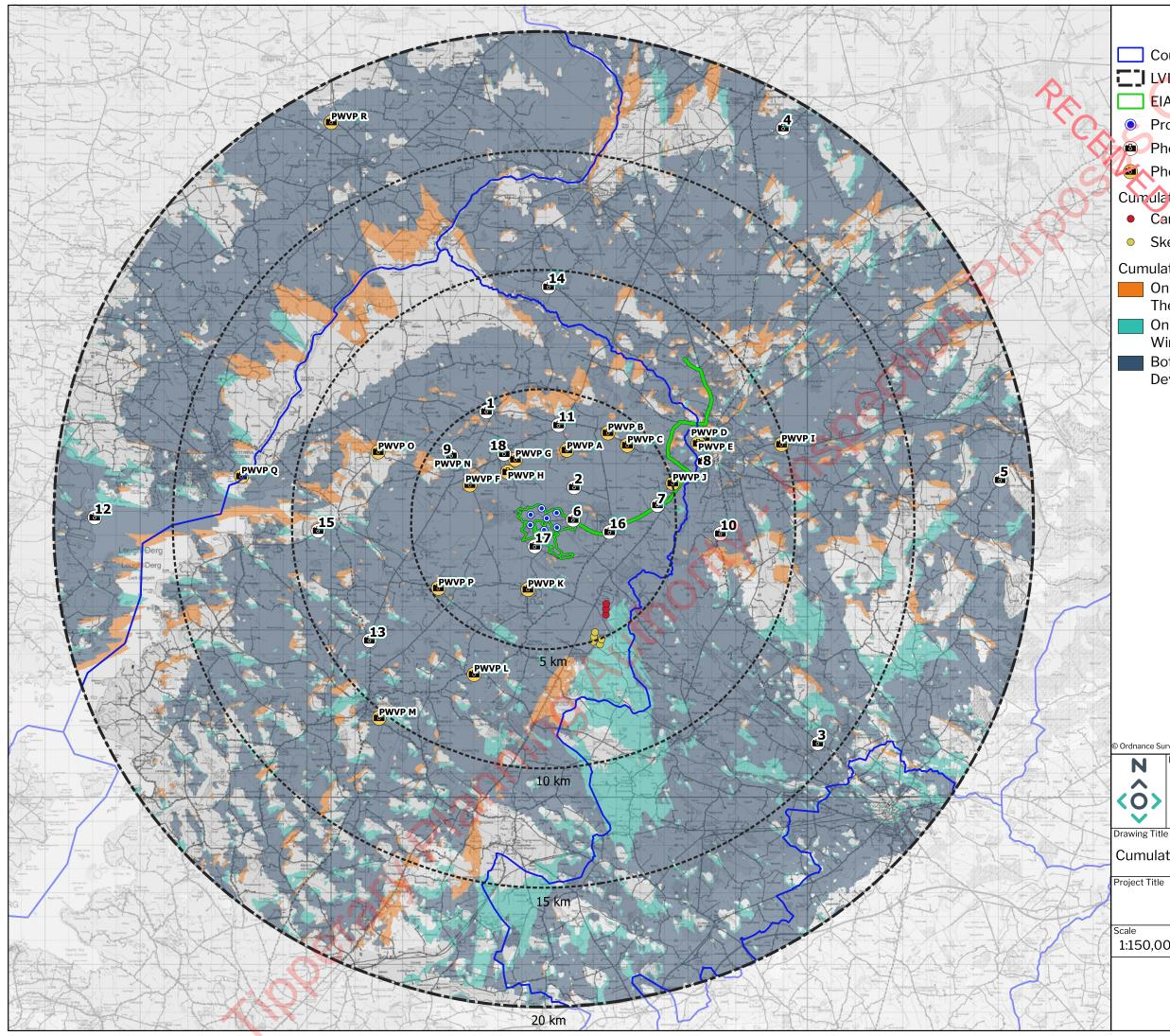


Figure 14-21

# Residential Visual Amenity

Project Title

<sup>Scale</sup>	Project No.	Date 27.07.2023	Drawn By	Checked By	
1:35,000	211016		JS	JW	
Planning and Environmental Consultants					

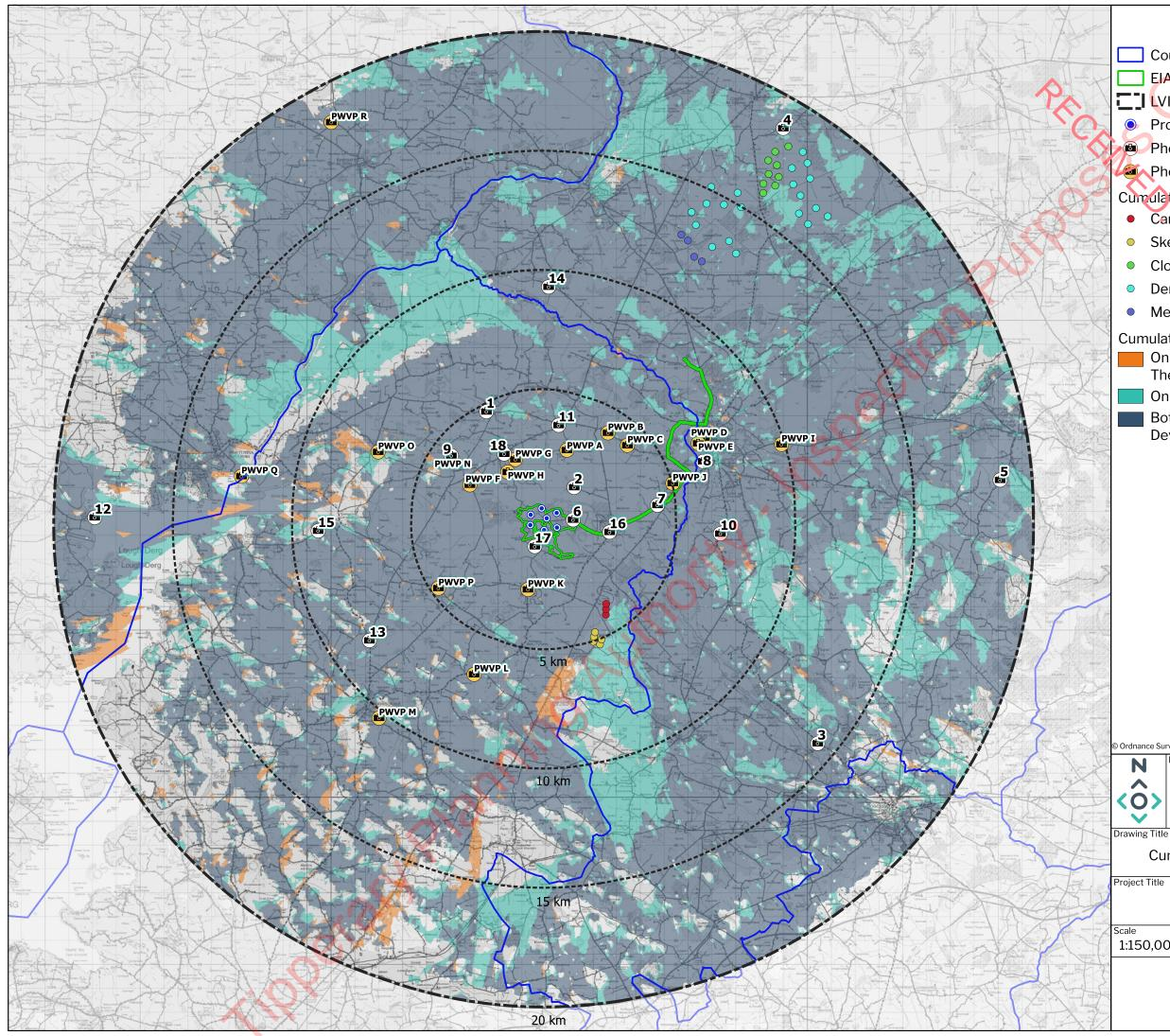


Map Legend				
County Boundary				
LVIA Study Area				
EIAR Site Boundary				
Proposed Turbine Locations				
Photomontage Viewpoint Locations				
Photowire Viewpoint Locations				
Cumulative Wind Farms				
Carrig				
<ul> <li>Skehanagh</li> </ul>				
Cumulative Comparative ZTV				
Only Turbines of the Proposed Development				
Theoretically Visible Only Turbines from the Carrig and Skehanagh				
Wind Farms Theoretically Visible				
Both Cumualtive Turbines and Proposed				
Development are Theoretically Visible				

Figure 14-24

### Cumulative Comparative ZTV - Carrig and Skehanagh

Scale	Project No.	Date	Drawn By	Checked By	
1:150,000	211016	13.09.2023	JS	JW	
Planning and Environmental					



Map Legend			
County Boundary			
EIAR Site Boundary			
LVIA Study Area			
Proposed Turbine Locations			
Photomontage Viewpoint Locations			
Photowire Viewpoint Locations			
Cumulative Wind Farms			
Carrig			
<ul> <li>Skehanagh</li> </ul>			
Cloghan			
Derrinlough			
Meenwuan			
Cumulative Comparative 77			
Only Turbines of the Proposed Development			
Theoretically Visible			
<ul> <li>Only Cumulative Turbines Theoretically Visible</li> <li>Both Cumualtive Turbines and Proposed</li> </ul>			
Development are Theoretically Visible			

© Ordnance Survey Ireland. All rights reserved. Licence number CYAL50267517 Drawing No.

Figure 14-25

### Cumulative Comparative ZTV - All Turbines

<sup>Scale</sup>	Project No.	Date	Drawn By	Checked By	
1:150,000	211016	13.09.2023	JS	JW	
Planning and Environmental Consultants					