

**CONSULTANTS IN ENGINEERING, ENVIRONMENTAL SCIENCE & PLANNING** 

35 Only

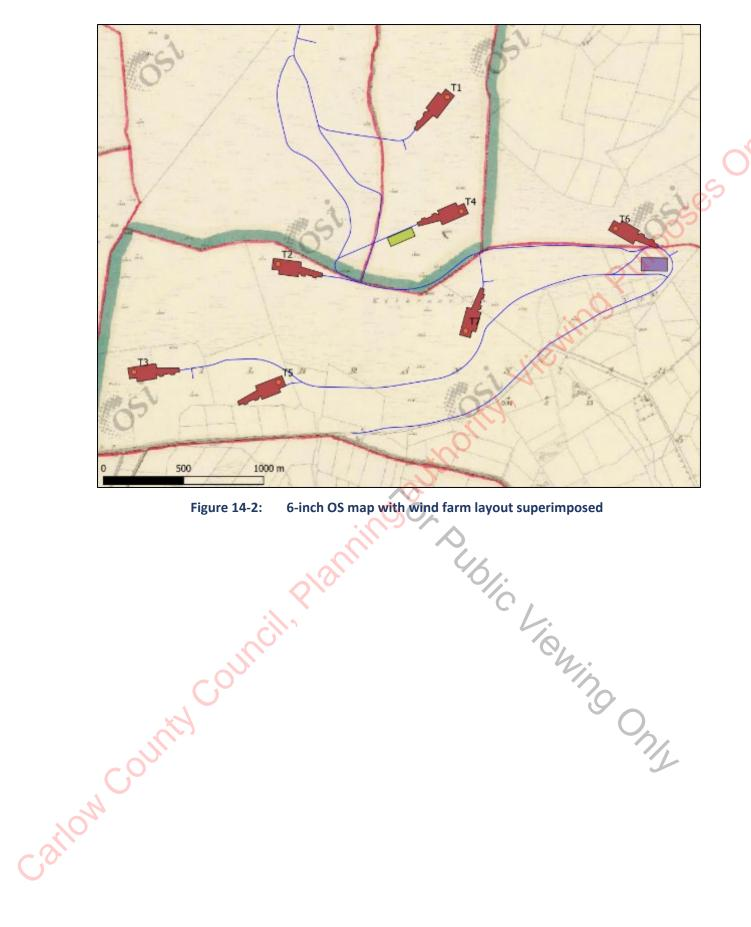
## Shibu Country Country Ar **APPENDIX 14.1**

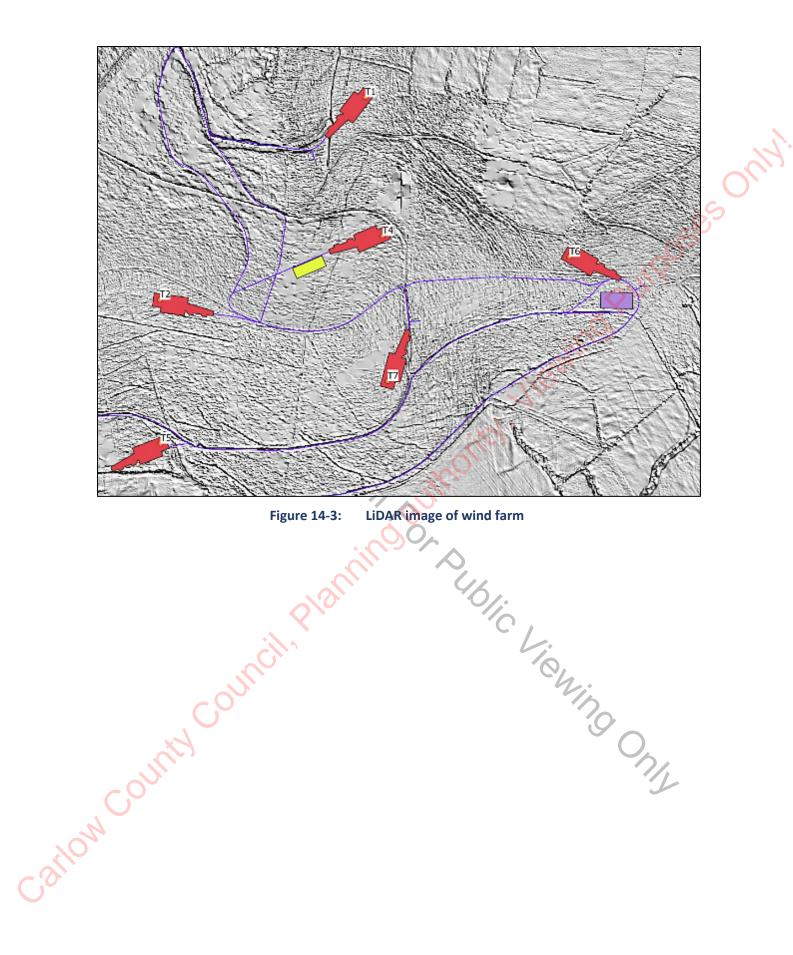
Figures



Figure 14-1: Recorded archaeological sites within 2km of wind farm and sites with potential visual attributes to southwest (internal access roads shown in blue and recreational trail in red)

Page 1 of 12





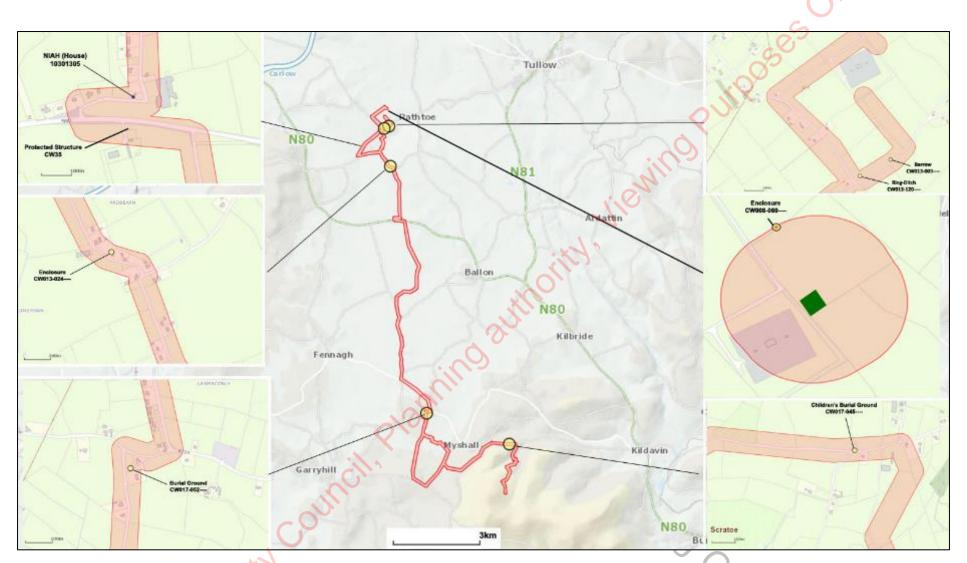


Figure 14-4: Overview of locations of recorded archaeological sites and designated architectural structures within the grid connection route study area

arlow



Figure 14-5: Overview of grid route and locations of substation options at Kellistown substation indicated (yellow) and also showing Enclosure CW008-060 to north (Zone of Notification shaded red)

Cation County

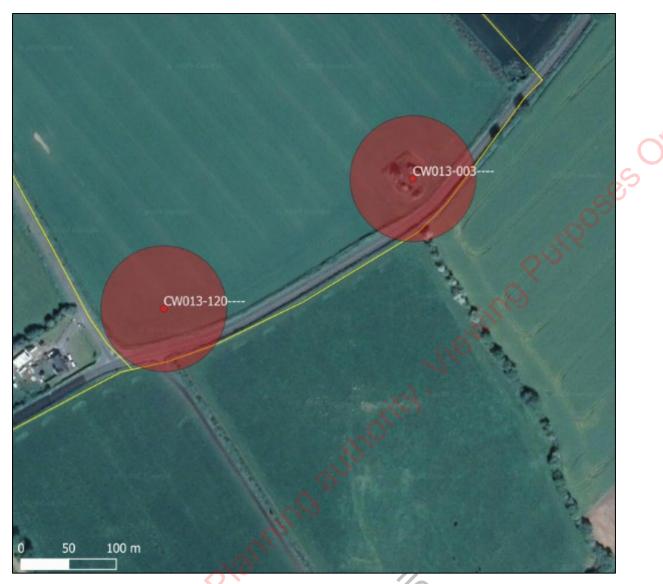


Figure 14-6: Overview of locations of barrows CW013-003 and CW013-120 in relation to grid route (Zone of Notification shaded red)

Catlow County Col



Figure 14-7: Overview of locations of enclosure CW013-024 and water pump in relation to grid route (Zone of Notification shaded red)




Figure 14-8: Overview of locations of NIAH 1031305 and Protected Structure CW354 in relation to grid route

Catlow County

O'



Figure 14-9: Overview of location of burial site CW017-052 in relation to grid route (Zone of Notification shaded red)



Figure 14-10: Overview of location of Croppy Road (red) to south of Myshall in relation to grid route



Figure 14-11: Overview of location of children's burial ground CW017-045 in relation to grid route (Zone of Notification shaded red)




Figure 14-12: Overview of extent of verge widening works within Zone of Notification for enclosure CW020-008

Carlow County



**CONSULTANTS IN ENGINEERING, ENVIRONMENTAL SCIENCE & PLANNING** 

2.5 Only

## Ginon Country Country Planmington **APPENDIX 14.2**

Plates



Plate 14-1: View of area of forestry at Turbine 1



Plate 14-2: View of area of forestry at Turbine 2

0



Plate 14-3: View of reclaimed lands at Turbine 3



Plate 14-4: View of felled area of forestry at Turbine 4



Plate 14-5: View of felled area of forestry at Turbine 5



Plate 14-6: View of location of Turbine 6



Plate 14-7: View of area of forestry at Turbine 7



Plate 14-8: View towards borrow pit location



View of standing stone CW020-028----Plate 14-9:



Plate 14-10: Grid connection route in vicinity of children's burial ground CW017-045

 $\bigcirc$ 



Plate 14-11: Grid connection route in vicinity of enclosure CW013-024



Plate 14-12: Grid connection route in vicinity of potential burial site CW017-052

zaric

 $\bigcirc$ 



Plate 14-13: Grid connection route in vicinity of enclosure CW013-108



Plate 14-14: Grid connection route in vicinity of barrow CW013-120



Plate 14-15: Grid connection route in vicinity of Kilknock Lodge (NIAH 1030130) which is visible in right side of frame



Plate 14-16:View of overgrown location of hexagonal outbuilding (RPS CW354) in former<br/>Kilknock House property in vicinity of grid connection route



Plate 14-17: View of west elevation of Ballynunnery Bridge within environs of grid connection route



Plate 14-18: View of roadside water pump within environs of grid connection route

 $\bigcirc$ 



Plate 14-19: View of modern road following route of Croppy Road



Plate 14-20: View of drain upcast soil within section of L2026 road extending through enclosure CW020-008

Oni